

BY-LAW NO. 4940

BZ 361

A BY-LAW of the Council of the Municipal Corporation of the City of Yellowknife in the Northwest Territories, authorizing the Municipal Corporation of the City of Yellowknife to enact the Capital Area Development Plan.

PURSUANT TO:

- a) Sections 8 to 11 inclusive of the *Community Planning and Development Act,* S.N.W.T., 2011, c.22; and
- b) Section 129 of the *Cities, Towns and Villages Act*.

WHEREAS the Municipal Corporation of the City of Yellowknife has enacted Capital Area Development Scheme By-law No. 3934, as amended, and a revision of the 1996 Capital Area Development Scheme is required, in accordance with the direction of General Plan By-law No. 4656, as amended;

AND WHEREAS the Municipal Corporation of the City of Yellowknife wishes to repeal and replace Capital Area Development Scheme By-law No. 3934, as amended;

NOW, THEREFORE, THE COUNCIL OF THE MUNICIPAL CORPORATION OF THE CITY OF YELLOWKNIFE, in regular session duly assembled, enacts as follows:

APPLICATION

- 1. This By-law may be cited as the Capital Area Development Plan.
- 2. The Capital Area Development Plan comprised of the attached Schedule A, is hereby adopted.

REPEALS

3. By-law No. 3934, the Capital Area Development Scheme 1996 is hereby repealed.

EFFECT

4. That this by-law shall come into effect upon receiving Third Reading and otherwise meets the requirements of Section 75 of the Cities, Towns and Villages Act.

Read a First time this <u>26</u> day of <u>JUNE</u>, A.D. 2017.

Mayor

City Administrator

Read a Second Time this $\frac{26}{300}$ day of $\frac{7027}{300}$, A.D. 2017.

Mavor

Administrator

Read a Third Time and Finally Passed this <u>26</u> day of <u>JULY</u>, A.D., 2017.

Mayor

City Administrator

I hereby certify that this by-law has been made in accordance with the requirements of the *Cities, Towns and Villages Act* and the by-laws of the Municipal Corporation of the City of Yellowknife.

City Administrator



BZ 361

CAPITAL AREA DEVELOPMENT PLAN

Schedule A to By-law No. 4940



Photo credit: Bob Wilsor

ACKNOWLEDGEMENTS

PROJECT TEAM, CITY OF YELLOWKNIFE

Jeffrey Humble, Former Director of Planning & Development Wenyan Yu, A/Director, Planning & Development Milan Nguyen, Planner (2014-2017) Karin Kronstal, Planner (2013-2014)

CAPITAL AREA STEERING COMMITTEE

Eleanor Young, Deputy Minister, Municipal and Community Affairs, Government of the Northwest Territories (formerly Tom R. Williams) Tim Mercer, Clerk of the Legislative Assembly, Government of the Northwest Territories Sheila Bassi-Kellett, Senior Administrative Officer, City of Yellowknife (formerly Dennis Kefalas)

CAPITAL AREA DEVELOPMENT AND PROGRAM COMMITTEE

Brian Thagard, Facility Manager of the Legislative Assembly Building, Government of the Northwest Territories Blair Chapman, Director of Lands Administration, Government of the Northwest Territories Nalini Naidoo, Director of Planning & Development, City of Yellowknife Grant White, Director of Community Services, City of Yellowknife

The City of Yellowknife and Government of the Northwest Territories thanks the many individuals and groups who contributed their knowledge, ideas, and time to the development of the Capital Area Development Plan. We also thank those who participated in the public/stakeholder engagement sessions and/or online survey. Other City and Territorial Departments also contributed to the development of this document.


The Capital Area Development Plan is carried out with funding assistance from the Government of the Northwest Territories' Department of Industry, Tourism and Investment and the City of Yellowknife.

TABLE OF CONTENTS

1	INTRODUCTION	1
	1.1 Vision	2
	1.2 Purpose	3
	1.3 Goals & Objectives	3
	1.4 Plan Review Process	4
	1.5 Structure	5
	1.6 NWT Community Planning &	
	Development Act Requirements	5
2	GUIDING PRINCIPLES	6
3	AREA DEVELOPMENT PLAN BOUNDARY & LAND TENURE	8
4	LAND USE	11
	4.1 Landmark Site	13
	4.2 Block 301	15
	4.3 Frame Lake West	15
	4.4 Commercial	16
	4.5 Commercial Recreation	16
	4.6 Parks & Recreation	16
	4.7 Nature Preservation	17
	4.8 Northwest Territories Power Corporation Site	17
	4.9 Government Agencies	18
	4.10 Akaitcho Interim Land Withdrawal Overlay	18

5	INITIATIVES & DEVELOPMENT AREAS	20
6	GENERAL BRANDING STRATEGY 6.1 General Signage Guidelines 6.2 General Public Art Guidelines 6.3 Priorities at Designated Locations	27 28 29 29
7	TRANSPORTATION 7.1 Road Network 7.2 Public Trail Network 7.3 Public Transit Network	31 32 32 32
8	UTILITY SERVICES	34
9	GOVERNANCE	36
1(10.1 Schedule of Initiatives	40 41

1.1 Vision	2
1.2 Purpose	3
1.3 Goals & Objectives	3
1.4 Plan Review Process	4
1.5 Structure	5
1.6 NWT Community Planning and	
Development Act Requirements	5





The Capital Area Development Plan (herein referred to as the "Plan") provides a framework and guidelines for improving public spaces, preserving natural and cultural heritage, and managing future growth in the Capital Area. While maintaining the intent of the original 1996 Development Scheme, the Plan integrates the principles of sustainable community growth adopted under the Yellowknife Smart Growth Plan by identifying development opportunities while preserving the natural and cultural assets of the Capital Area.


Prior to the establishment of Yellowknife, the Capital Area lands were used as a prime hunting, fishing, and trapping area by the Yellowknives Dene First Nation. The Capital Area in present day is located in the heart of the City and represents the Northwest Territories in many aspects:

- Politics and Government the Legislative Assembly, City of Yellowknife City Hall, Royal Canadian Mounted Police, Department of National Defence;
- Culture & Heritage Prince of Wales Northern Heritage Centre;
- Recreation McMahon Frame Lake trail, Somba K'e Civic Plaza and Bristol Pit;
- Tourism Popular tourist destination and former Northern Frontier Visitor's Centre; and,
- Natural Environment

1.1 VISION

The Capital Area is an evolving expression of the Northwest Territories and of Yellowknife as a diverse and vibrant Capital City situated in the heart of the wilderness. It will be a growing source of pride and enjoyment for all Northwest Territories residents. It will be increasingly recognized as a place that welcomes visitors and residents to enjoy the beauty, solitude, and peace of nature, and to celebrate and learn about our heritage and northern way of life, our environment, our government, our communities and our cultures.

PAGE 2 CAPITAL AREA DEVELOPMENT PLAN



1.2 PURPOSE

The Plan is the means by which the vision will be fulfilled, while reinforcing and building on the policies established in the original 1996 Capital Area Development Scheme. The Plan, being an instrument of the Capital Area Committee and Working Group, identifies project initiatives and provides the conceptual and management framework within which the future development, enhancement, and preservation of the Capital Area will occur.

1.3 GOALS & OBJECTIVES

Goal #1: Strengthen the awareness and identity of the Capital Area and of Yellowknife as a vibrant Capital City by representing First Nations heritage and all cultures in the Northwest Territories.

- **Objective 1.1:** Preserve culturally significant resources and land.
- **Objective 1.2:** Promote and showcase the Northwest Territories' history, heritage, and cultural diversity by giving rise to public events, the arts, and creative expression.
- Objective 1.3: Naming or re-naming of features within the Capital Area, such as the islands and lakes, to traditional place names in recognition of Chief Drygeese Territory and the traditional lands of Yellowknives Dene.
- **Objective 1.4:** Create a strong and consistent brand for the Capital Area that is publicly recognized.

Goal #2: That the Capital Area continue to be a demonstration and symbol of people living in harmony with nature.

- Objective 2.1: Maintain the pristine, natural setting that forms the heart of the Capital Area, except for the areas around the Legislative Assembly and Prince of Wales Northern Heritage Centre where accessory government facilities may be developed and the one hectare area within the Site Specific Withdrawal for an institutional facility provided they comply with high standards of design.
- **Objective 2.2:** Views of the Legislative Assembly Building and Prince of Wales Northern Heritage Centre will be protected with a predominate surrounding of natural elements.
- Objective 2.3: The shorelines and waters of Frame Lake and Jackfish Lake will be maintained and improved where economically feasible.
- **Objective 2.4:** Support the public's ability to enjoy the diverse flora, fauna, water, and geology present in the Capital Area by enhancing amenities and identifying opportunities for additional recreation (e.g. parks, public events, and trails).



Goal #3: That the Capital Area promote and serve as a model for the Smart Growth principles and sensitive development.

- Objective 3.1: Identify potential sites for sensitive residential and commercial mixed-use development in the Capital Area.
- Objective 3.2: Encourage sensitive development that complements and provides emphasis to the surrounding natural environment by protecting surrounding natural areas and achieving a greater degree of integration with surrounding areas through connected parks, trails and open space networks.

Goal #4: Ensure that the governance of the Capital Area effectively facilitates the implementation of the Plan.

- Objective 4.1: Clarify and refine the joint management structure and roles of the Capital Area Committee in development review, budget administration, and oversight of project initiatives, operations, and maintenance.
- Objective 4.2: Clarify the responsibilities between the City of Yellowknife, Government of the Northwest Territories, and Government of Canada in operations and maintenance.
- Objective 4.3: Engage more partners and acquire commitment from all necessary parties to foster cooperative relationships.

1.4 PLAN REVIEW PROCESS

In October of 2013, the City of Yellowknife received Council direction to update the 1996 Capital Area Development Scheme. On July 10, 2014, the Capital Area Steering Committee passed a motion to support the commencement of the Capital Area Scheme review and public engagement process.

The update of the Development Scheme occurred in collaboration with the Government of the Northwest Territories, public, and stakeholders through public engagement sessions and meetings. The City hosted a number of public information sessions and open houses, four walking tours and one bus tour of the Capital Area. The City held individual meetings with stakeholders, including government agencies, business owners, non-profit organizations, Members of the Legislative Assembly (MLAs), City Councillors, and the Mayor. Presentations were made to the Capital Area Committees, Legislative Assembly, City Council, and Yellowknives Dene First Nation for input and support on direction of the Plan throughout the process as well as the Draft Plan.

1.5 STRUCTURE

The Plan is divided into ten major sections:

- Section 1 Introduction summarizes the purpose and vision of the Plan and outlines the review process and NWT Community Planning and Development Act requirements.
- Section 2 Guiding Principles identifies the overarching themes and values raised by the public and stakeholders to be reflected in the Plan.
- Section 3 Area Development Plan Boundary & Land Tenure outlines the boundary and defines the current ownership of parcels within the Capital Area.
- Section 4 Land Use establishes policies for each land use. The use and development of land and buildings in the area shall conform to the Plan.
- Section 5 Initiatives & Development Areas identifies initiatives within the Capital Area for the establishment or improvement of gateways, water access, look-out points, and activity nodes.
- Section 6 General Branding Strategy establishes the mechanism to establish a brand for the Capital Area and supports the establishment of standards and guidelines for signage and public art.

- Section 7 Transportation describes the existing transportation network and potential extensions to the road network for new development areas and recreational trail systems.
- Section 8 Utility Services describes the existing and potential extended water and sewer servicing for established areas and new development areas.
- Section 9 Governance establishes the framework regarding the authority, operation, maintenance, and oversight over the Capital Area.
- Section 10 Implementation outlines the policies related to the administration of the Plan and the potential schedule of initiatives for the Capital Area.

Six maps supplement the Plan policies and initiatives. The Maps and respective Sections are as follows:

- Map 1 Capital Area Development Plan Boundary & Land Tenure (Section 3)
- Map 2 Land Use (Section 4)
- Map 3 Parks, Open Space, & Trails (Section 4)
- Map 4 Capital Area Enhancement Sites and Development Areas (Section 5)
- Map 5 Signage & Public Art (Section 6)
- Map 6 Transportation (Section 7)
- Map 7 Capital Area Committee Governance (Section 9)

1.6 NWT COMMUNITY PLANNING & DEVELOPMENT ACT REQUIREMENTS

The Community Planning and Development Act, S.N.W.T. 2011, c.22 provides the legislative framework for the development of an area within a municipality and Section 9 outlines the requirements for an area development plan. Pursuant to Section 9 of the Act, the area development plan must:

- Identify the area affected by the plan;
- Describe current and future land uses;
- Describe population density either generally or for specific areas;
- Identify the locations of major transportation routes, public utilities, and lands for municipal purposes;
- Provide a schedule for the phasing of development or redevelopment;
- Address any land acquisitions required for municipal or public purposes;
- Describe the preservation or improvement of lands or buildings;
- Describe the establishment, improvement, or relocation of roads, public utilities, or other services; and,
- Include a map or series of maps identifying the land affected by the plan and indicated the development of land.

2 GUIDING PRINCIPLES

2 GUIDING PRINCIPLES

The Plan includes the adoption of ten Guiding Principles. The Guiding Principles are a result of discussions with stakeholders and the public. The Guiding Principles shall apply to long-term planning initiatives and decisions in the Capital Area.

1) ENVIRONMENTAL PRESERVATION:

Conserve the integrity of the pristine environment forming the greater part of the Capital Area.

2) HOUSING CHOICE & ENVIRONMENTAL DESIGN:

Characterize Smart Growth principles by facilitating compact (medium density), vibrant mixed-use development with appropriate architectural design standards, green building design and energy ratings and integrating with surrounding areas.

3) SUSTAINABLE COMMERCIAL DEVELOPMENT:

Facilitate commercial service developments which are compatible with adjacent uses and support neighbourhood needs and tourism services while not detracting from the vitality of downtown businesses.

4) ACTIVE LIFESTYLES & WELL-BEING:

Increase and promote accessible and active transportation opportunities to form an integrated multi-modal transportation network and promote trail usage and other recreational activities and amenities for year-round use.

5) LOCAL ARTS & CULTURE:

Promote and support local artists, creative expression, community heritage and cultures of all Northwest Territories residents.

PAGE 7 CAPITAL AREA DEVELOPMENT PLAN

6) **RESPONSIBLE CAPITAL SPENDING:**

Prioritize initiatives where there is an established need for improvements and consider existing and future maintenance requirements and costs prior to new improvements.

7) INTERGOVERNMENTAL COOPERATION:

Respect the expertise and resources of various levels of government and agencies by coordinating and fostering cooperative efforts.

8) STRATEGIC PARTNERSHIPS:

Engage and explore opportunities with community organizations, businesses, and other stakeholders to support the implementation of Capital Area initiatives.

9) INDIGENOUS STRATEGIC ENGAGEMENT:

Promote Indigenous-themed projects and engage Yellowknives Dene First Nation and/or other interested groups in major initiatives to increase awareness of indigenous history, heritage and culture.

10) CAPITAL IDENTITY & AWARENESS:

Protect and enhance the unique identity of the Capital Area which represents Yellowknife as the Capital as well as the communities in the Northwest Territories.



Figure 2.1 - Eco-housing



Figure 2.2 - Aboriginal Day



Figure 2.3 - Hockey at Ceremonial Circle



Figure 2.4 - Somba K'e Farmer's Market

3 AREA DEVELOPMENT PLAN BOUNDARY & LAND TENURE

3 CAPITAL AREA DEVELOPMENT PLAN BOUNDARY & LAND TENURE



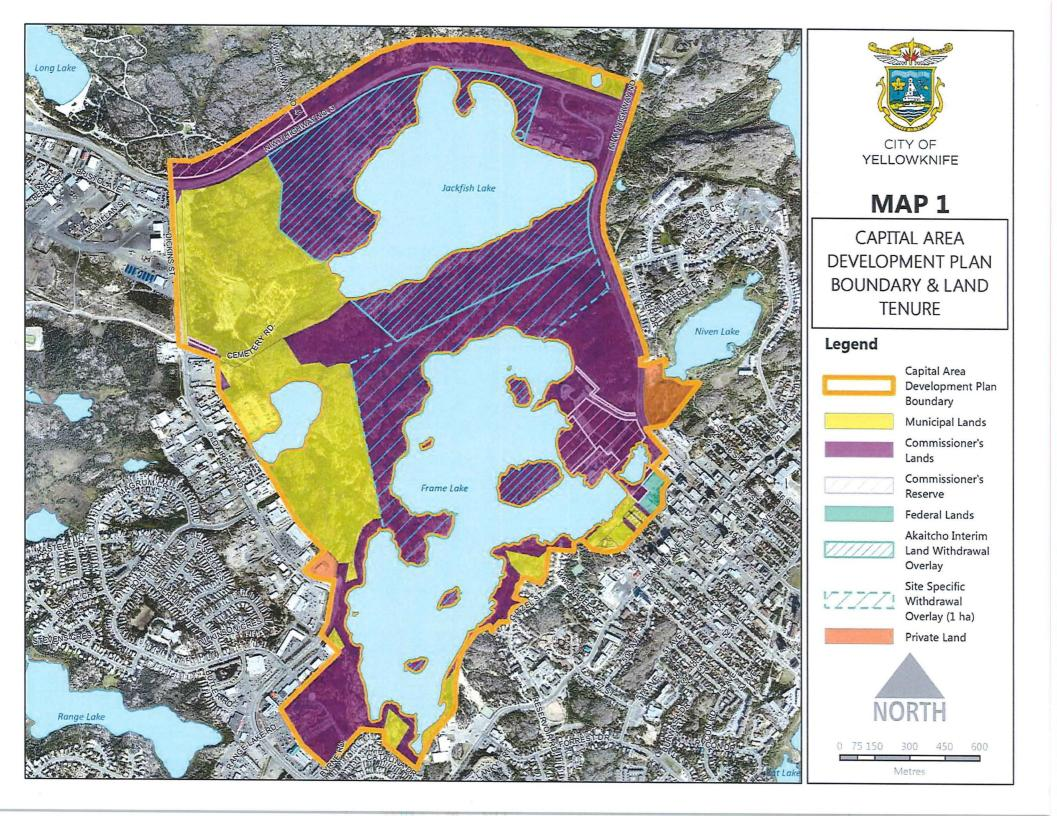
The Capital Area encompasses approximately 432 hectares (144 hectares of surface water, 283 hectares of public land, and 5 hectares of private land). The Capital Area is bordered by the Highway No. 3 corridor to the north, the Frame Lake Trail to the south, the Old Airport Road corridor to the west, and the Highway No. 4 corridor to the east (as outlined in orange in Figure 3.1). Highway No. 4 (extension of 48 Street) is also known as Yellowknife Access Road. For greater clarification, this segment of road will be addressed as Highway No. 4 in this Plan.

Ownership of the Capital area is split between the Government of the Northwest Territories, the City of Yellowknife, and Government of Canada. Withdrawn lands (Akaitcho Interim Land Withdrawal) are present around Jackfish Lake and on the islands of Frame Lake. The Withdrawn lands also include a Site Specific Withdrawal, of which one hectare may be selected upon settlement of negotiations. The Capital Area Boundary and Land Tenure are shown below on **Map 1 – Capital Area Development Plan Boundary & Land Tenure**.

Pursuant to Section 9(1)(f) of the *Community Planning and Development Act*, any required acquisition of land for municipal and public purposes must be addressed in the Area Development Plan. The proposed trail extension along the Capital Area Loop and improvements to amenities at Jackfish Lake require legal tenure along Highway No. 3. The proposed Highway No. 4/Downtown Gateway initiative requires that legal tenure of Highway No. 4 be acquired from the Government of the Northwest Territories, and potentially adjacent land owner(s). These initiatives will be described later in Sections 5 and 10.

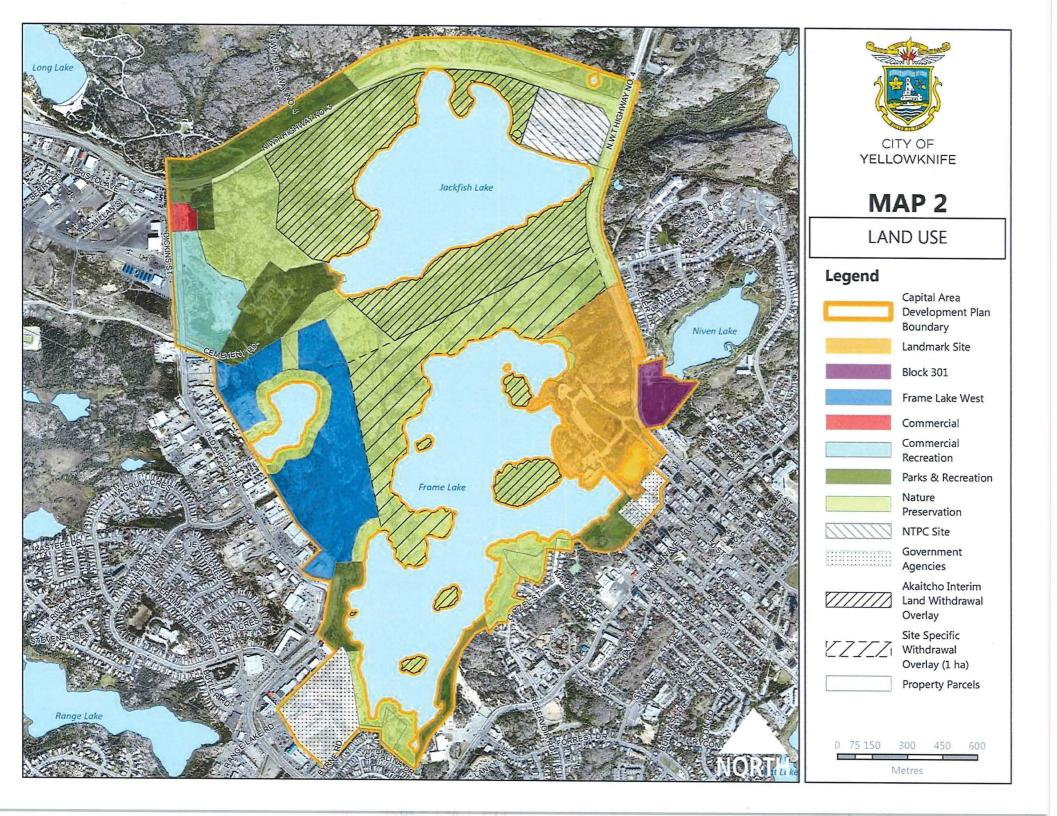
PAGE | 9 CAPITAL AREA DEVELOPMENT PLAN

Figure 3.1 - Capital Area Lands



4.1	Landmark Site	13
4.2	Block 301	15
4.3	Frame Lake West	15
4.4	Commercial	16
4.5	Commercial Recreation	16
4.6	Parks & Recreation	16
4.7	Nature Preservation	17
4.8	Northwest Territories Power Corporation Site	17
4.9	Government Agencies	18
4.10) Akaitcho Interim Land Withdrawal Overlay	18

Bob Wilsor



Future development in the majority of the Plan area will focus on preserving the natural environment and enhancing public spaces. Future land uses are shown on **Map 2 - Land Use**. Changes with insignificant boundary adjustments for land use designations will not require amendment to this Area Development Plan.

This section specifies the policies necessary to guide the development, enhancement, and preservation of the Capital Area as envisioned. Policies have been established for each land use area identified within the Capital Area to describe the visioning and character and furthermore, identify acceptable land uses. The implementation of these policies in planning decisions and initiatives will fulfill the unique identity envisioned for the Capital Area.

4.1 LANDMARK SITE

The Landmark Site is comprised of Lot 1, Block 310, Plan 2257. The site features prominent landmarks, such as the Legislative Assembly of the Northwest Territories, Prince of Wales Northern Heritage Centre, Northern Frontier Visitors Centre, and Ceremonial Circle. Natural elements on the site shall be retained, though additions such as expansion of the Legislative Assembly and Prince of Wales Northern Heritage Centre, and new cultural and/or institutional buildings may be developed provided they meet the policies.

4.1.1 LAND USE

Policy 1: Cultural and institutional uses are permitted (e.g., the expansion of the Prince of Wales Northern Heritage Centre and other public buildings that will stand alone functionally including but not limited to a legislative library, or a cultural, fine arts and/or performing arts centre).

Policy 2: Recreational uses that promote and enhance the pedestrian use of the Landmark Site (e.g. hiking or ski trails and related amenities) are encouraged as important elements of the Landmark Site.

4.1.2 FRAME AND JACKFISH LAKES

Policy 1: The lakes' water levels should be maintained whenever possible.

Policy 2: Development shall be set back from the lakes in order to retain natural shorelines and to minimize impact to the lakes' water quality.

Policy 3: Rehabilitation and restoration of the water quality and ecological habitat shall be encouraged.

4.1.3 VIEWS

Policy 1: To preserve views of the natural environment within the Landmark Site, the natural vegetation, features and habitats shall be maintained.

4.1.4 LANDSCAPING

Policy 1: Prominent natural elements shall be retained.

Policy 2: The maximum number of existing healthy trees shall be preserved when a site is developed.

Policy 3: Landscaping shall:

- Add visual interest to open spaces and blank facades;
- Provide definition of public trails and open areas;
- Provide protection on trails and other pedestrian areas from excessive winds;
- Provide a consistent visual image between adjacent properties within the Landmark Site; and,
- Stabilize steep embankments.

Policy 4: Areas disturbed by development shall be re-vegetated with native species.

Policy 5: The provision of screening and vegetation adjacent to existing development along the Highway corridor is encouraged.

PAGE | 13 CAPITAL AREA DEVELOPMENT PLAN

4.1.5 AMENITY SPACES

Policy 1: Development should provide public open spaces that are oriented to receive sunlight, sheltered from the wind and are able to take advantage of views.

Policy 2: Trails shall be integrated with the natural features and sited to take advantage of existing vegetation.

Policy 3: Trails shall be integrated and connect places of interest and routes of probable travel.

Policy 4: Trails should provide views of the Landmark Site.

Policy 5: Trails and viewing platforms along the shoreline shall be supported with permanent retaining structures of natural materials.

Policy 6: Year-round use of public amenities shall be encouraged.

4.1.6 PARKING AREAS

Policy 1: Parking lots and access roads will be limited to the minimum required.

Policy 2: Parking lots shall be located as unobtrusively as possible to minimize their visual impact.

Policy 3: Extensive parking lots, loading areas, snow piling areas, transformers and meters shall be screened from public view by buildings and/or attractive planting or low walls.

Policy 4: Parking lots shall be paved.

Policy 5: Road and directional signs, barriers and lighting shall be designed and sited to minimize their visual impact.

Policy 6: Only limited vehicle access points will be allowed onto the Highway.

4.1.7 SITE SERVICES

Policy 1: Management plans for snow removal shall ensure that the natural vegetation is not damaged.

Policy 2: Consultation with the utility agencies shall be pursued at the initial design stages.

Policy 3: Services shall be located to give minimum disruptions to the site in case of repairs.

Policy 4: Services should be buried wherever possible.

4.1.8 BUILDING DESIGN

Policy 1: Building design shall complement the Legislative Assembly Building in terms of shape, style, roof lines, colour and materials.

Policy 2: Building elevations and rooftops shall minimize their impact through selection of colours which complement the surrounding environment and careful siting in order to be as unobtrusive as possible.

Policy 3: Buildings shall be designed and sited to preserve and enhance special views, in particular, views of the Legislative Assembly Building, Prince of Wales Northern Heritage Centre, and other important buildings and natural features within the Landmark Site.

Policy 4: Buildings shall be sited so that their impact on natural features, adjacent buildings, and surrounding developed areas is minimized.

4.2 BLOCK 301

The Block 301 site is located across from the Landmark Site and along the Downtown/ Highway No. 4 gateway. The intent of the Block 301 land use is to maintain the relevant existing policies from the 1996 Capital Area Development Scheme in recognition of the importance of the Capital Area and the gateway to the downtown.

Policy 1: Outdoor storage or display will not be permitted.

Policy 2: New development will require a 20 metre landscaped/natural buffer within the property boundary along Highway No. 4 (48 Street).

Policy 3: The maximum height of buildings shall be 15 metres.

Policy 4: Land owners are encouraged to restore disturbed areas through the use of native vegetation and natural materials.

4.3 FRAME LAKE WEST

The Frame Lake West site is located between Frame Lake and Old Airport Road. The intent of the Frame Lake West land use is to identify the potential for sensitive mixed-use development, subject to a future Area Development Plan.

In the 1996 Capital Area Development Scheme the Frame Lake West area is referenced as Capital Vicinity, Airport Road (Area 3). All existing policies in the 1996 Scheme for this area will remain until the future Frame Lake West Area Development Plan By-law is developed and adopted. Future policies in the Area Development Plan should consider urban design, continuity of trails and open space, natural buffers, minimizing terrain disturbance, landscaping, quality architectural design and building materials, energy efficiency, and Yellowknife's Smart Growth principles.

It is not intended that amendments to this Plan will be required with the adoption of the future Area Development Plan. **Policy 1:** Public land that has been disturbed may be restored by the reintroduction of native vegetation and through the use of natural materials.

Policy 2: Private land owners are encouraged to restore disturbed areas through the use of native vegetation and natural materials.

Policy 3: Landscaping shall make use of native vegetation and natural materials.

Policy 4: New development shall complement the natural setting through the careful siting of buildings, protection of existing vegetation, provision of landscaping and the use of colours.

Policy 5: Any new road extension shall be located as far as possible from Frame Lake and minimize any encroachment into the Nature Preservation area.

4.4 COMMERCIAL

Lot 3, Block 314, Plan 4648 is the commercial parcel located adjacent to the intersection with Highway No. 3 and Old Airport Road. The intent of the commercial land use is to promote commercial and tourism services while supporting an attractive gateway to the City through trail connections, landscaping, and other design considerations.

Policy 1: New development shall be compatible with the adjacent recreational uses. Motor vehicle sales shall not be a permitted use.

Policy 2: New development shall complement the natural setting through the careful siting of buildings, protection of existing vegetation, provision of landscaping, the use of colours, and connections to the trail system.

Policy 3: Land owners are encouraged to restore disturbed areas through the use of native vegetation and natural materials.

4.5 COMMERCIAL RECREATION

The Commercial Recreation land use pertains to the Bristol Pit site located within a portion of Lot 1, Block 314, Plan 4150. The intent is to make use of the Bristol Pit area and provide year-round recreational opportunities, such as snowboarding and mountain biking.

Policy 1: Enhancements to the site will occur in consultation with the NWT Boardsport Association and other relevant stakeholders, where deemed appropriate.

Policy 2: Year-round use of the site is encouraged.

4.6 PARKS & RECREATION

The Parks & Recreation land use identifies sites forming the park system within the Capital Area, including Lakeview Cemetery, McNiven Beach and Playground, Somba K'e Civic Plaza and Park, Bristol Monument Park and Frame Lake West Park as shown in **Map 3 – Parks**, **Open Space, & Trails**. The purpose of this land use is to provide park spaces and facilities for the use and enjoyment of the public.

Policy 1: Give priority to the integrity of the McMahon Frame Lake trail system network.

Policy 2: Design and maintain park spaces to enhance public enjoyment and year-round use of spaces and to increase public safety through the incorporation of Crime Prevention Through Environmental Design (CPTED) principles.

Policy 3: Promote parks in the Capital Area by increasing public awareness though signage, public art and/or other methods.

CAPITAL AREA DEVELOPMENT PLAN PAGE | 16

4.7 NATURE PRESERVATION

The majority of the Capital Area shall be preserved as a natural area and designated Nature Preservation. The intent of the Nature Preservation land use is to protect the natural area while allowing for passive recreational amenities such as trails, signage, and benches.

Policy 1: Additional trails shall be considered to form a continuous trail network bordering the Capital Area as shown on Map 3 – Parks, Open Space, & Trails.

Policy 2: The use of sustainable landscaping practices (e.g. though the planting of edible plants, native vegetation and using natural materials) shall be promoted.

Policy 3: The natural state of the rock outcrops along the western shore of Jackfish Lake shall be maintained.

Policy 4: Multi-use trails and safe connections for pedestrians and cyclists shall be established where deemed appropriate.

Policy 5: Any trail development shall complement the natural setting through sensitive design.



Figure 4.1 - Frame Lake Multi-use Trails





Figure 4.3 - Sensitive Trail Design

4.8 NORTHWEST TERRITORIES POWER CORPORATION SITE

The Northwest Territories Power Corporation (NTPC) Site is located at the north-east periphery of the Capital Area at Lot 1054, Block Q85 J/8, Plan 2696. The Jackfish Power Plant is operated by NTPC and is responsible in part for power generation and distribution for Yellowknife. It is recognized that no changes are planned at the site with the exception of the potential addition of infrastructure in the longer-term for improved power generation and reliability for Yellowknife. The policies pertaining to this site shall be re-evaluated and updated to align with the intent of the Plan should the power plant be decommissioned and demolished.

Policy 1: Opportunities to rehabilitate the land surrounding the power plant, through the reintroduction of native species, shall be encouraged.

Policy 2: Unenclosed outdoor storage shall be limited.

Policy 3: When required, additions and improvements to existing infrastructure shall be conducted with consideration of giving a more orderly appearance to the area.

PAGE | 17 CAPITAL AREA DEVELOPMENT PLAN

4.9 GOVERNMENT AGENCIES

The Government Agencies land use involves lands occupied by various levels of government (i.e. Yellowknife City Hall, Royal Canadian Mounted Police (RCMP), and Department of National Defence (DND), and Stanton Territorial Health Authority. Recognizing these lands are occupied with established uses, the purpose of this land use is to ensure any additions and changes are aligned with the established institutional uses.

Policy 1: View corridors onto the Capital Area from streets abutting 49th Avenue shall be preserved.

Policy 2: Landscaping shall integrate into the McMahon Frame Lake trail system and complement the landscaping in the Capital Area.

4.10 AKAITCHO INTERIM LAND WITHDRAWAL OVERLAY

The Akaitcho Interim Land Withdrawal Overlay, in accordance with the Commissioner's Land Withdrawal Order, identifies Commissioner's lands of interest to the Akaitcho Dene First Nations within the municipal boundaries of the City of Yellowknife. One hectare of land in the Site Specific Withdrawal Overlay is considered by the Akaitcho Dene First Nations as a potential site for institutional uses (e.g. a legislative assembly building, cultural centre, museum, or similar use).

The land withdrawal overlay designation ensures that any existing interests on these lands are protected during the course of negotiations between the Akaitcho Dene First Nations, Government of the Northwest Territories, and the Government of Canada.

4.10.1 AKAITCHO INTERIM LAND WITHDRAWAL

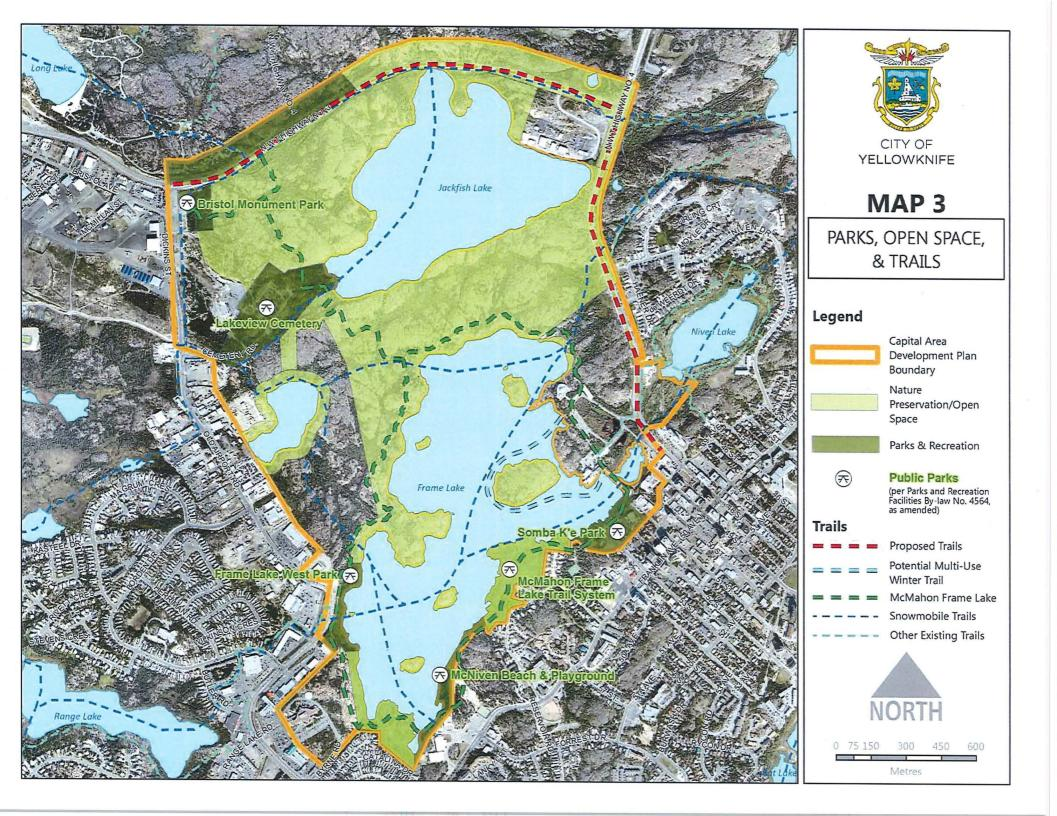
Policy 1: All lands shall be preserved in their natural state, pursuant to the policies of the underlying zone, Section 4.7 Nature Preservation for the duration of the Interim Land Withdrawal. For greater certainty, the intent of these policies are not to restrict reasonable development opportunities upon settlement of negotiations; a completed Land Use Plan based on consultation with the City of Yellowknife, Capital Area Committee, and/ or other relevant stakeholders; and, necessary by-law amendments.

4.10.2 SITE SPECIFIC WITHDRAWAL (ONE HECTARE)

Policy 1: Future selected site is intended for institutional use as determined by the Yellowknives Dene First Nation.

Policy 2: Any development shall consider all applicable policies under Section 4.1 Landmark Site.

Policy 3: Servicing of any development within the future institutional site shall coordinate potential infrastructure connection via extension from Frame Lake West subdivision or Niven Lake subdivision in consultation with the City of Yellowknife.



The Capital Area contains opportunities to better reflect the people, history and natural wealth of the City of Yellowknife and the Northwest Territories through its strategic location, unique landscapes and ecological value. These opportunities are captured in the list of recommended initiatives and potential development areas described below, illustrated conceptually in the associated figures, and shown in **Map 4 – Capital Area Enhancement Sites and Development Areas**.

1) BRISTOL GATEWAY DEVELOPMENT:

Located at the intersection of Highway No. 3 and Old Airport Road, near the Bristol Monument. The Bristol Gateway Development consists of the commercial area (i.e. Lot 3, Block 314, Plan 4648) and park. This area is a strategic location and is considered to be the entrance corridor and gateway to the Capital Site and the City of Yellowknife. Due to the proximity of the highway, special attention shall be given to site circulation and impacts on adjacent areas.

The preservation and enhancement of the Bristol Monument, trail systems, parks, and open space will play a key role in the design of a vibrant commercial and recreational use area. The new park node will enhance the existing park system along the perimeter of the Capital Area and may consider amenities such as a new trail connection from Bristol Pit, landscaping, picnic area, and trail signage. The site may consider themed banners along Old Airport Road indicating entry into the Capital Area. The development of the park area will occur in concurrence with the development of the commercial area. Following the land sale of the commercial property (Lot 3, Block 314), Bristol Monument Park will be developed and funded through the land sale revenue. The land development of the Bristol Gateway area will be subject to the policies under Sections **4.4 Commercial** and **4.6 Parks & Recreation** and will include, but is not limited to the following steps:

- a) Land sale pursuant to the Land Administration By-law No. 4596, as amended;
- b) Development Permit review, consultation and approval;
- Building Permit review and approval; and,
- d) Construction.



Figure 5.1 - Bristol Gateway Development (Conceptual Park & Commercial Area)

PAGE 21 CAPITAL AREA DEVELOPMENT PLAN



Figure 5.3 - Bristol Pit Winter Concept

2) BRISTOL PIT: Located along Old Airport Road and adjacent to Lakeview Cemetery. Bristol Pit was historically used as a granular borrow pit until resources were depleted. The intent is to build on existing winter activities (i.e. snowboarding) and support other amenities for year-round recreational use via enhancements to the land or addition of buildings and structures. Activities envisioned at the Bristol Pit include, but are not limited to, snowboarding, skiing, skateboarding, and mountain biking.



Figure 5.4 - Present-Day Bristol Pit in Summer

5 INITIATIVES & DEVELOPMENT AREAS

3) FRAME LAKE WEST PARK: Located on the western shoreline of Frame Lake. Further improvements may be subject to the development of adjacent land. The park will enhance the existing park system along the lakefront area with consideration to features such as, signage indicating the McMahon Frame Lake trailhead, an asphalt trail leading to a non-motorized boat launch, a wooden boardwalk to the lookout point, a picnic seating area and amenities, and the reconfiguation of the parking lot to allow for trailers and bicycle parking.

CAPITAL AREA DEVELOPMENT PLAN PAGE | 22




Figure 5.6 - Present-Day McNiven Beach

- 4) MCNIVEN BEACH AND PLAYGROUND: Located along the southern shoreline of Frame Lake. Improvements will be contemplated to restore the beach area and increase amenities for the playground. Any improvements to the beach will be subject to Frame Lake remediation measures with satisfactory water quality results.
- 5) SOMBA K'E CIVIC PLAZA: Located adjacent to Yellowknife City Hall. Signage and other improvements may consider establishing a formal boat launch area by the shoreline of Frame Lake next to the United in Celebration art piece. While it is recognized that the site is well-used in the summer for events such as the Community BBQ and Farmer's Market, opportunities will be explored to enhance amenities and activities year-round.





Figure 5.7 - McNiven Beach Concept (subject to water quality and feasibility of any appropriate remediation measures)

Figure 5.8 - Present-Day Somba K'e Civic Plaza

CAPITAL AREA DEVELOPMENT PLAN PAGE | 23



Ceremonial Circle in Summer (top-left) and Ceremonial Circle Summer Concept (top-right)







Figure 5.10 - Present-Day Ceremonial Circle in Winter (bottom-right) and Ceremonial Circle Winter Concept (bottom-

6) CEREMONIAL CIRCLE: Located at the end of the causeway from the Prince of Wales Northern Heritage Centre. This location carries a lot of symbolism by connecting all three levels of government (i.e. the Prince of Wales Northern Heritage Centre, Department of National Defence, Royal Canadian Mounted Police, and Yellowknife City Hall). Signage and public art will increase public awareness and aesthetics of this public space. Design improvements are envisioned to elevate opportunities for this public amenity to host recreational and cultural activities year-round.

CAPITAL AREA DEVELOPMENT PLAN PAGE 24

- 7) HIGHWAY NO. 4/DOWNTOWN GATEWAY: Located at the stretch of Highway No. 4 between Niven Gate and the intersection of 49 Avenue and 48 Street. Improvements to this site will consider enhanced streetscaping (e.g. landscaping and banners) and safe pedestrian and cyclist connections (e.g. crosswalks). Sidewalks are also considered along Highway No. 4 (48 Street), extending from the intersection of 49 Avenue and 48 Street to the Legislative Assembly and Niven Gate.
- 8) JACKFISH LAKE LOOK-OUT POINT: Located at the pull-in area off of Highway No. 3. Improvements are contemplated to support recreational and tourism amenities, such as aurora viewing and fishing.
- 9) TRAIL CONNECTIONS: Located at various locations in the Capital Area. Significant trail connections will be contemplated along Highway Nos. 3 and 4 and Niven Gate to the downtown. Detailed information on the proposed trails are described in Section 7 - Transportation and illustrated in Map 6 -Transportation.
- **10) AKAITCHO/YELLOWKNIVES DENE FIRST NATION INSTITUTIONAL USE:** Future potential location subject to settlement of the Akaitcho Land Withdrawal. A site within the one hectare of the Site Specific Withdrawal surrounding Frame Lake may be selected by the Akaitcho Dene First Nations for institutional uses (e.g. a legislative assembly building, cultural centre, museum, or similar use).



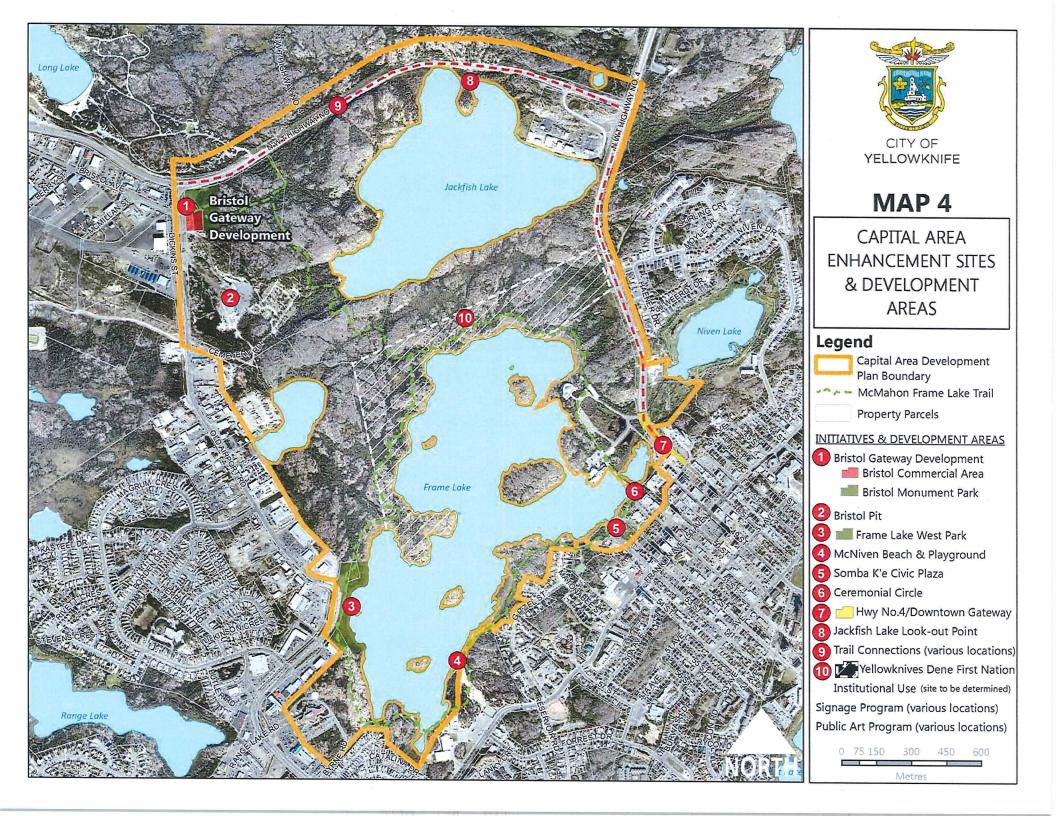
Figure 5.12 - Highway No.4/Downtown Gateway Concept



Figure 5.13 - Potential Site Selection Area for Akaitcho/ Yellowknives Dene First Nation Institutional Use

Figure 5.14 - National Capital Commission Confederation **Boulevard Banners**

CAPITAL AREA DEVELOPMENT PLAN PAGE 25



GENERAL BRANDING STRATEGY

6.1 General Signage Guidelines6.2 General Public Art Guidelines6.3 Priorities at Designated Locations

Bob Wilson

28 29 29

6 GENERAL BRANDING STRATEGY

The branding of the Capital Area will be unified through signage and public art at designated locations shown on **Map 5 – Signage & Public Art.** Opportunities for signage and public art are identified at nine designated locations. Projects for signage and public art will be identified on an annual basis with the allocated Capital Budget amount. The general guidelines for signage and public art and main priorities for each designated location are as follows:

6.1 GENERAL SIGNAGE GUIDELINES

The breadth of amenities and interests within the Capital Area is reflected through various types of signs. The following points provide general guidance in consideration of the various types of signs within the Capital Area:

- Signage design should consider consistency and brand recognition for the Capital Area.
- Signs in bad condition or damaged signs should be replaced/repaired in a timely manner.
- Maps should be included in signage at applicable locations to improve wayfinding.
- Where appropriate, signage should be developed in coordination with the Heritage Committee, Prince of Wales Northern Heritage Centre, and/or Yellowknives Dene First Nation.
- Educational signs should focus on local heritage, environment, culture, and Aboriginal content.
- Multilingual signs for wayfinding and/or educational purposes (e.g. Aboriginal languages, Japanese, Chinese) should be placed in key areas (e.g. popular tourist locations, significant landmarks).
- If appropriate, reference the GNWT Culture and Heritage Strategic Framework 2015-2025 for guidance.



Figure 6.1 - Educational Signage



Figure 6.2 - Gateway Signage



Figure 6.3 - Capital Region Signage



Figure 6.4 - Trail Signage

PAGE 28 CAPITAL AREA DEVELOPMENT PLAN

6.2 GENERAL PUBLIC ART GUIDELINES

A number of opportunities exist to celebrate the Key locations are identified based on visibility, Capital Area, enhance the visual environment. and engage viewers. While events supporting creative expression are also encouraged, the following points provide guidance for public art installations within the Capital Area:

- Public art may include both permanent and temporary installations.
- Public art using local materials and elements, such as rock, snow and ice is encouraged.
- Public art should celebrate indigenous history and all cultures and communities within the Northwest Territories at key locations within the Capital Area.
- Public Art should be located in areas highly visible to pedestrians, cyclists, and 3) motorists and areas with high pedestrian traffic such as public spaces and formal trail routes.
- Adequate maintenance should be performed for the lifetime of the installation.
- If appropriate, reference the GNWT **Culture and Heritage Strategic** Framework 2015-2025 for guidance.

6.3 PRIORITIES AT KEY LOCATIONS

pedestrian traffic, and initiatives. Each location has a suggested ranking of low, moderate, or high priority in terms of signage and public art.

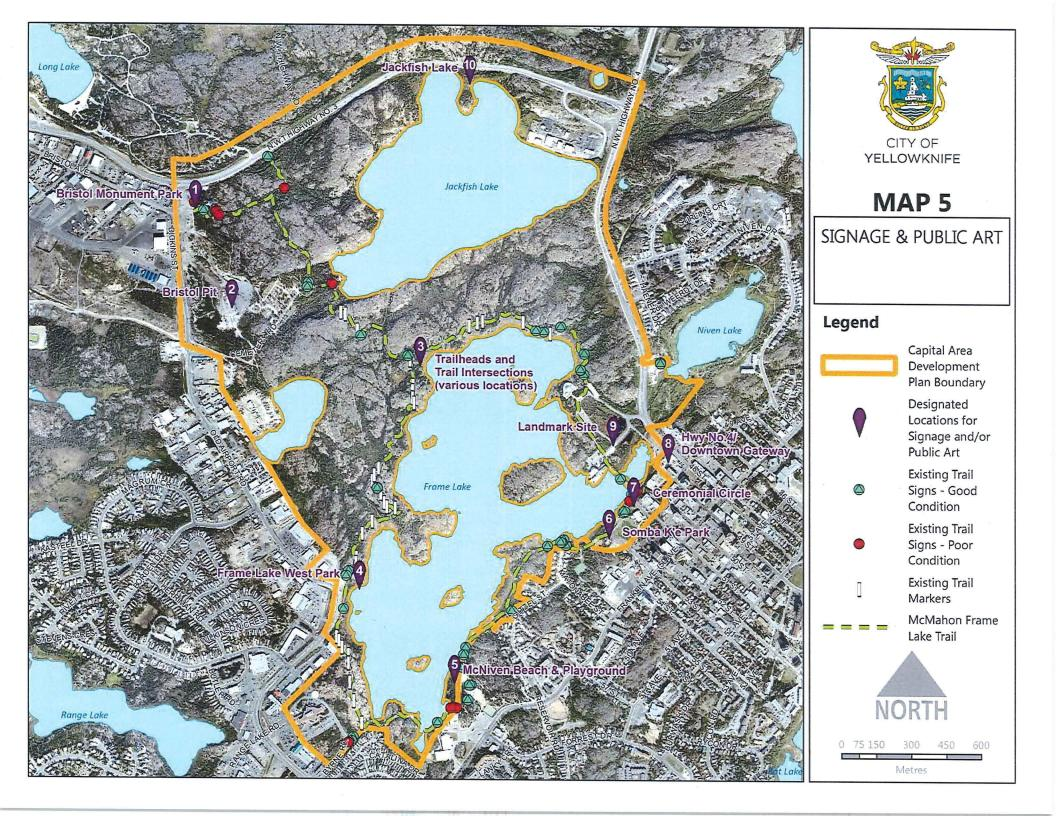
- 1) BRISTOL MONUMENT PARK AND **GATEWAY:** High priority for significant signage improvement (i.e. wayfinding and educational) and public art in tandem with the Bristol Gateway Development.
- 2) BRISTOL PIT: Low priority location for signage improvements and public art. Any signage will increase wayfinding and provide historical information on Bristol Pit.
- TRAILHEADS AND TRAIL INTERSECTIONS: High priority locations for wayfinding signage. Multilingual signs may be considered at key locations to orient visitors. 9)
- FRAME LAKE WEST PARK: Moderate priority for wayfinding signage to the trail system and public art in tandem with the development of the park and subdivision.
- 5) MCNIVEN BEACH AND PLAYGROUND: High priority for signage to advise the public about water quality and its suitability for recreational purposes.

GENERAL BRANDING STRATEGY

- 6) SOMBA K'E CIVIC PLAZA: Moderate priority although notable public art and signage improvements are in place. As a highly visible and visited location, further public art and signage improvements (for wayfinding and education) may be contemplated.
- 7) CEREMONIAL CIRCLE: Highest priority location for public art installations. Moderate priority for signage explaining the meaning of the Ceremonial Circle and flag corridor along the causeway and clear wayfinding signage to nearby facilities.
- 8) HIGHWAY NO. 4/DOWNTOWN GATEWAY: High priority for wayfinding signage to nearby facilities and public art, including but not limited to flags or banners.
 - LANDMARK SITE: High priority for wayfinding signage to nearby facilities and to the trailhead north of the Legislative Assembly Building. Moderate to high priority location for public art in high visibility areas.
- 10) JACKFISH LAKE LOOK-OUT POINT: LOW priority location for significant signage improvements and public art. Wayfinding signage shall be considered in concurrence with the development of the Capital Area Loop trail.

Figure 6.5 - Public Art

CAPITAL AREA DEVELOPMENT PLAN PAGE 29



Z TRANSPORTATION

32 32 32

7.1 Road Network	
7.2 Public Trail Network	
7.3 Public Transit Network	

Bob Wilso

7 TRANSPORTATION

The initiatives identified in Section 5 -Initiatives and Development Areas involve extensions to the road, public trail, and public transit networks. Map 6 - Transportation illustrates general road and trail paths. Detailed road and trail layout may be adjusted through future plan of survey and engineering design, which will not require amendments to this Plan.

7.1 ROAD NETWORK

Extensions to the existing multi-modal transportation network within the Capital Area are shown on **Map 6 – Transportation**. All new roads shall be constructed to City standards. Detailed road design and sidewalks shall be approved by the Department of Public Works.

7.2 PUBLIC TRAIL NETWORK

Pedestrian and biking trails are important components of the City's multi-modal transportation network, and serve both commuter and recreational needs. The Capital Area features several trails, including the McMahon Frame Lake Trail and several snowmobile trails that cut across Frame Lake and Jackfish Lake. Existing snowmobile trails within the Capital Area will remain.

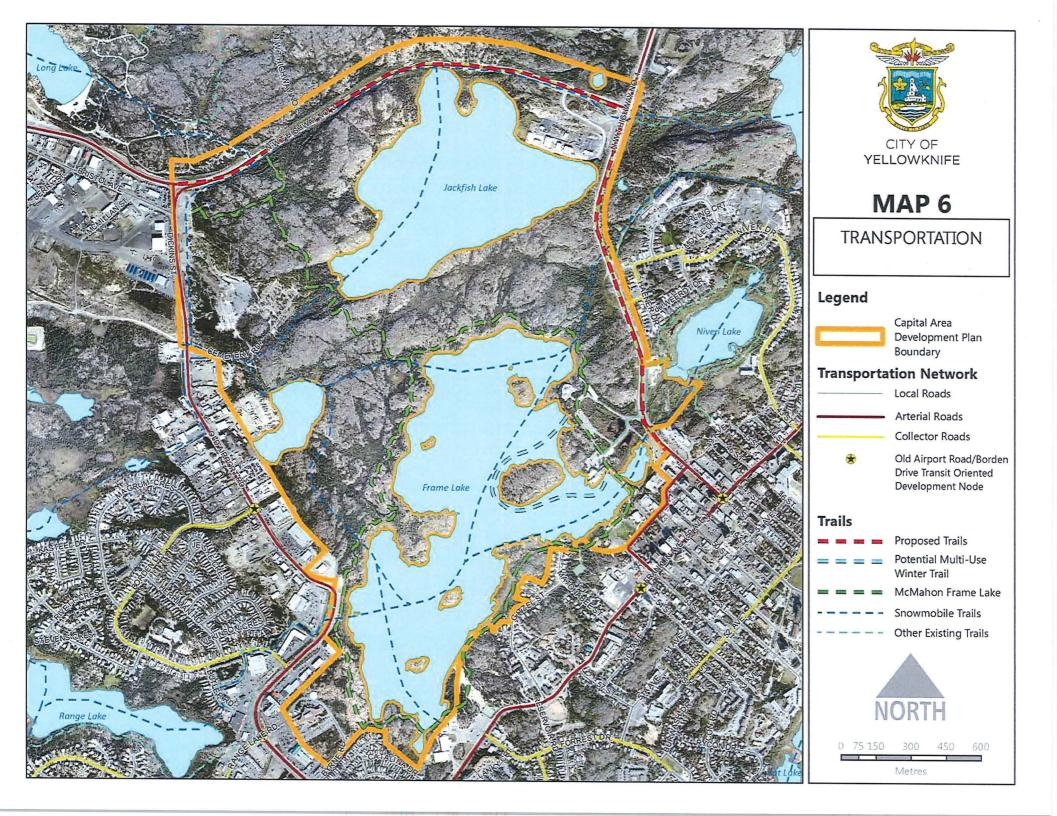
An extension of the Frame Lake Trail is considered to extend along Highways No. 3 and 4 around the area known as the 'Capital Area Loop'. The multi-use path is proposed to be a minimum of 3 meters in width (adjustments may be required based on site conditions at the trail design stage).

Other public multi-use winter trails (e.g. for skating, walking, cycling, cross-country skiing, and snowshoeing) on Frame Lake and other locations may also be contemplated in the future with consideration to the snowmobile trails and resources. Additional trail connections may be incorporated on an as-needed basis.

7.3 PUBLIC TRANSIT NETWORK

Proximity and access to public transportation are important components to any mixed-use development. The 2011 General Plan identifies the intersection of Borden Drive and Old Airport Road as a transit-oriented development node.

The Frame Lake West area, if developed in the fuutre, may be reached through an extension of an existing Yellowknife Public Transit Bus Route. The two nearest bus stops are located within proximity of the Borden Drive and Old Airport Road intersection and across from the Canadian Tire.



8 UTILITY SERVICES

8 UTILITY SERVICES

Utility services in Yellowknife include water, sanitary sewer, storm sewer, cable, electricity, and telecommunications. New utility services will be required at new development areas within the Capital Area. Subject to review by the City of Yellowknife and Northland Utilities Limited, underground electrical services shall be incorporated where deemed necessary and feasible.

The Capital Area is within the municipal water and sewer services area. The western portion of the Capital Area north of Borden Drive to Highway No. 3 is currently serviced with trucked water and sewer. The 2011 General Plan proposes the extension of piped services, which may be considered subject to further study. The following policies shall apply to development within the Capital Area:

Policy 1: Development of the Bristol commercial site located at the corner of Old Airport Road and Highway No. 3 will be based on trucked water and sewer services, unless an extension of piped services occurs;

Policy 2: Where applicable, off-site levies shall be collected in accordance with Land Administration By-law No. 4596;

Policy 3: Existing natural drainage patterns and wetlands shall be maintained where possible; and,

Policy 4: Positive drainage toward the public right-of-way or drainage easement shall be ensured. Grading plans for new development shall be subject to review and approval by the Department of Public Works and Engineering.

CAPITAL AREA DEVELOPMENT PLAN PAGE 35

9 GOVERNANCE

Bob Wilso

Under the Plan, a singular Capital Area Committee (CAC) shall be formed to replace the current Capital Area Steering Committee and Capital Area Development and Program Committee. The CAC's governance shall be majorly held with respect to the maintenance and initiatives related to the lands identified as "Governance Area" in **Map 7 - Capital Area Committee Governance.** Subject to the Terms and Reference of the CAC:

- Membership shall consider:
 - The Senior Administrative Officer for the City of Yellowknife;
 - The City Clerk for the City of Yellowknife;
 - The Director of Planning and Development for the City of Yellowknife;
 - 4) The Director of Community Services for the City of Yellowknife;
 - 5) The Clerk of the Legislative Assembly;
 - The Facility Manager of the Legislative Assembly;
 - A Government of the Northwest Territories Department of Lands representative;
 - A Government of the Northwest Territories Prince of Wales Northern Heritage Centre representative;
 - An appointed Member of the Legislative Assembly (MLA);
 - 10) An appointed City Councillor;
 - 11) A Yellowknives Dene First Nation representative; and,
 - 12) Any additional representation as deemed appropriate.

The final membership of the CAC shall be established through a Terms of Reference and Member appointment process following the adoption of the Plan.

• The CAC shall meet at a regular frequency as determined by the Terms of Reference to discuss current initiatives in the Capital Area and set priorities for future initiatives;

- The CAC shall invite relevant stakeholders, including but not limited to:
 - The Department of National Defence (DND);
 - The Royal Canadian Mounted Police (RCMP) and/or Public Services and Procurement Canada; and,
 - Northern Frontier Visitors Association.
 to CAC meetings when deemed necessary; and,
- The CAC shall administer a Capital Area Committee Budget based on established annual contributions from key public property owners within the Governance Area, notably the City of Yellowknife, the Government of the Northwest Territories, and potentially the Government of Canada (on behalf of DND and/or RCMP) for the purpose of capital projects, initiatives, events related to the Governance Area without limiting the foregoing. Each property owner shall agree to an annual monetary contribution (with potential inflation adjustment), contributions in kind, or any other contribution approved by the CAC. The CAC may invite non-members to meetings for those interested in partnering with the Committee and/or providing any contribution.


CAPITAL AREA DEVELOPMENT PLAN PAGE | 37

9 GOVERNANCE

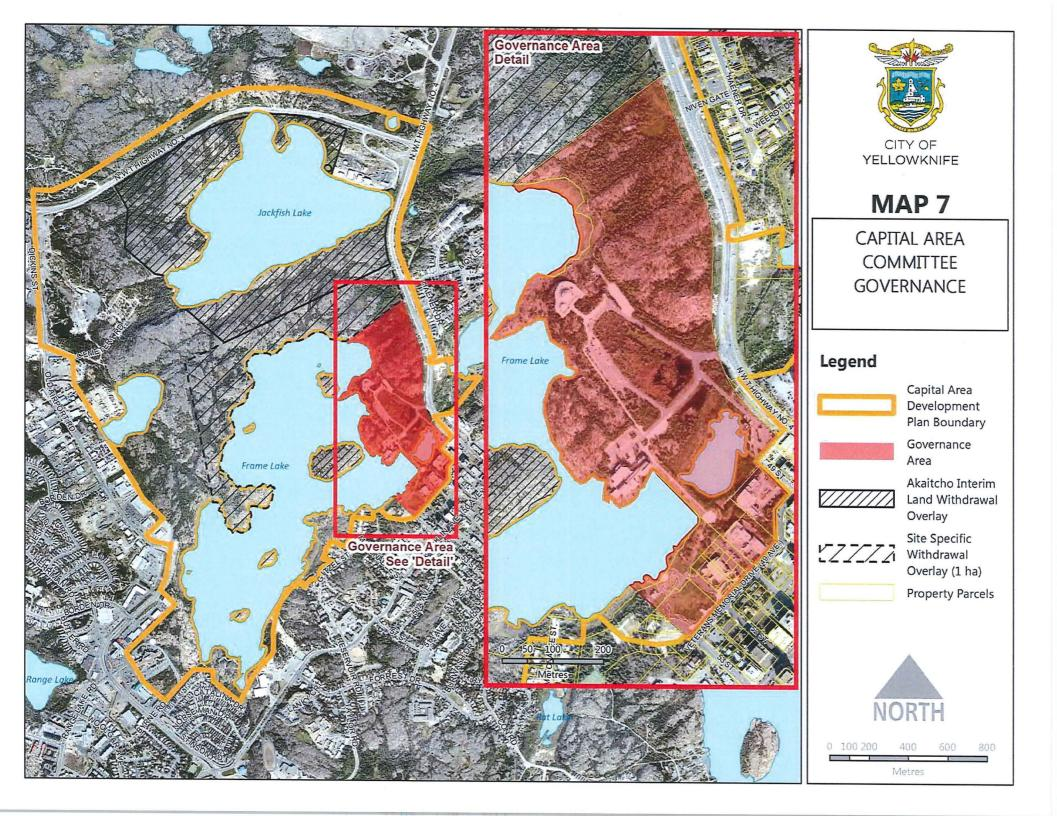
9 GOVERNANCE

Under the Plan, the CAC shall:

- Adopt a Memorandum of Understanding (MOU) between the City of Yellowknife, the Government of the Northwest Territories (e.g. Legislative Assembly and Prince of Wales Northern Heritage Centre), DND and RCMP to clarify the responsibilities and annual contributions of each property owner in the form of an operations and maintenance (O&M) plan. Based on the MOU, the CAC shall administer an O&M Budget as part of the Capital Area Committee Budget for the purpose of site maintenance in the Governance Area. The O&M plan may be amended from time to time to update schedules, responsibilities, and standards pertaining to the maintenance of sites within the Governance Area:
- Review individual proposals for development within the Governance Area in Map 7 - Capital Area Committee Governance and proposals deemed of sufficient interest, and provide comments thereon to the City's Development Officer or City Council as appropriate; and,
- Oversee the implementation of the Plan and Schedule of Initiatives.



PAGE 38 CAPITAL AREA DEVELOPMENT PLAN



10.1 Schedule of Initiatives

Bob Wilson

41

10.1 SCHEDULE OF INITIATIVES

The implementation framework for the Plan is summarized in the table shown below. The suggested initiatives, timeframes ("Near" meaning 1-3 years, "Medium" meaning 4-6 years, "Long" meaning 7+ years), partners, and additional implementation items shall be subject to adjustments in accordance with further CAC discussion and decision and requirements from any other applicable approval authorities. By-law amendments to the Plan will not be required for any adjustments to the implementation framework.

	Recommendations & Key Actions	Suggested Time Frame				Responsibility/ Suggested Partners	Financial
		Near	Medium	Long	on'ng		
1)	 Bristol Gateway Development Re-zone Bristol Monument Park from Growth Management to Parks and Recreation; Amend Commercial Services Zoning Regulations to prohibit motor vehicle sales at Lot 3, Block 314; Land sale of the Bristol commercial parcel pursuant to the Land Administration By-law No. 4596, as amended; Development Permit review, consultation and approval, and Building Permit review and approval; and construction (considered for near term, land and park construction may extend to medium term) 	√				 City of Yellowknife Private sector 	 City of Yellowknife Land Development Fund Private investment
2)	 Bristol Pit Consultation with the NWT Boardsport Association and other relevant stakeholders; and, Analysis of improvement options. 	1			1	 City of Yellowknife NWT Boardsport Association 	 Potential Funding from Government Agencies
3)	 Frame Lake West Park Subject to further design plan as well as Frame Lake West land development, which will require a separate Area Development Plan detailing lot layout and road design, trail and open space connection and sensitive architectural design requirements; and, Consultation with the City of Yellowknife and the public as required. 	(TBD)		• City of Yellowknife	 City of Yellowknife Land Development Fund 		

Table 1: Implementation Framework

CAPITAL AREA DEVELOPMENT PLAN PAGE 41

	Recommendations & Key Actions	Sugg	ested T			Responsibility/ Suggested Partners	Financial	
		Near	Medium	Long	Oring			
4)	 McNiven Beach and Playground Confirmation of water quality as per results of existing studies; Analysis of restoration options; Acquire funding for any other appropriate testing/remediation; and, Feasibility analysis of improvement options in consideration of restoration requirements. 			~		 City of Yellowknife Government of the Northwest Territories Government of Canada 	 Potential fund- ing for testing, feasibility, and/ or remediation 	
5)	 Sombe K'e Civic Plaza/Park Signage installation for boat launch area; and, Explore opportunities to enhance year-round use. 	~			~	 Capital Area Committee (CAC) City of Yellowknife Government of the Northwest Territories 	 City of Yellowknife Budget 	
6)	 Ceremonial Circle Further consultation with stakeholders and interested groups (e.g. Prince of Wales Northern Heritage Centre, Yellowknife Artist Run Community Center, Yellowknives Dene First Nation); Public events coordination and planning; and, Design and construction of site improvements. 	~			~	 Capital Area Committee (CAC) City of Yellowknife Government of the Northwest Territories 	• CAC Budget	

PAGE | 42 CAPITAL AREA DEVELOPMENT PLAN

	Recommendations & Key Actions		Suggested Time Frame				Responsibility/ Suggested Partners	Financial	
		Near	Medium	Long	Oning Boing				
7)	 Highway No. 4/Downtown Gateway* Construction of pedestrian crossing at the Nova Hotel (Block 301) intersection; Trail connection/Landscaping improvements in coordination with adjacent land owners, where appropriate; Formalize municipal tenure of Highway No. 4; Construction of sidewalks by the City; and Installation of traffic lights where deemed appropriate (potentially medium to long term). 	~ ~ ~ ~ ~ ~ ~ ~ ~ ~ ~ ~ ~ ~ ~ ~ ~ ~ ~ ~		✓ .		•	Capital Area Committee (CAC) City of Yellowknife Government of the Northwest Territories	 GNWT Budget 2018 City of Yellowknife Budget CAC Budget 	
8	 Jackfish Lake Look-out Point Acquisition of necessary land tenure by the City; and, Evaluate improvement options in concurrence with the development of the Capital Area Loop trail. 			~		•	City of Yellowknife Government of the Northwest Territories	 City of Yellowknife Budget (after City acquires necessary land tenure) Potential Funding from Government Agencies 	

Recom	Recommendations & Key Actions Suggested Time Frame						Responsibility/ Suggested Partners		Financial
		Heat	Medium	Long	oning				
 Concept and English Sidewalks and transmission Multi-Use Winter Transmission Consult with the relevant stakeho Finalize potentia Implement a Pilot 	il Great Slave Snowmobile Association and oth	er	~	~		•	Capital Area Committee (CAC) City of Yellowknife Government of the Northwest Territories	•	CAC Budget Potential Funding from Government Agencies
 Develop a Memorand preparation of a Join settlement land with Site selection by the with the City of Yello Territories; and, Coordinate potential 	t of Akaitcho Land Withdrawal; dum of Understanding regarding the t Municipal/First Nation Land Use Plan for the		(ТI	BD)		•	Yellowknives Dene First Nation City of Yellowknife Government of the Northwest Territories	•	Yellowknives Dene First Nation

PAGE | 44 CAPITAL AREA DEVELOPMENT PLAN

Recommendations & Key Actions	Suggested Time Frame			ame	Responsibility/ Suggested Partners	Financial	
	Near	Medium	Long	OFINE			
 11) Capital Area General Branding Strategy Work with organizations with expertise in tourism marketing to develop branding strategy; Signage and public art management and timely maintenance; Coordination and input regarding signage to ensure consistency and consensus from appropriate Capital Area property owners, e.g. City of Yellowknife and Government of the Northwest Territories (Legislative Assembly; Education, Culture & Employment); and, Seek input from the Heritage Committee and/or Yellowknives Dene First Nation, regarding content where required. 	1			1	 Capital Area Committee (CAC) Relevant stakeholders 	 CAC Budget Potential GNWT Funding Potential City of Yellowknife Heritage Committee Funding 	
 12) Capital Area Management Develop Terms of Reference (ToR) for the Capital Area Steering Committee; Replace two-tier committee structure with a joint committee known as the Capital Area Committee; Administer an annual budget (i.e. contributions from public Capital Area property owners); and, Schedule regular meetings as determined by the ToR. 	1			1	• Capital Area Committee (CAC)	• CAC Budget	

CAPITAL AREA DEVELOPMENT PLAN PAGE | 45

Recommendations & Key Actions	Suggested Time Frame			ame	Responsibility/ Suggested Partners	Financial	
	Near	Medium	Long	Orines			
 13) Operation and Maintenance Develop and adopt a Memorandum of Understanding between the City of Yellowknife, Government of the Northwest Territories (e.g. Legislative Assembly; Education, Culture & Employment; Industry, Tourism & Investment), and Government of Canada (DND and RCMP/ Public Services and Procurement Canada); and, Develop and adopt an operational maintenance plan between Capital Area property owners. 	~			~	 Capital Area Committee (CAC) City of Yellowknife Government of the Northwest Territories Government of Canada Northern Frontier Visitors Association 	CAC Budget	
 14) General Plan Amendments Pursuant to Policy 3 of Section 8.4 of General Plan By-law No. 4656, the Area Development Plan must outline any required amendments to the General Plan. Notwithstanding Section 3.1 of the General Plan stating it is not intended that amendments to the General Plan will be required with the adoption of the new Capital Area Development Plan, the following amendments may be considered on an as-needed basis: Combine the Capital Site and Capital District and amend the boundary; and, Updates to General Plan Maps. 	~				 City of Yellowknife Government of the Northwest Territories 	• No direct costs	
 15) Zoning By-law Amendments Amend Sections 2.2 Development Officer, 10.2 GM - Growth Managerment, 10.6 PS - Public Service, 10.15 DT - Downtown, SS11 - Site Specific #11 Re: Capital Area Development Regulations and Committee; and, Rezoning as identified under items 1) & 3). 	1				City of Yellowknife	 No direct costs 	

* The "√" mark indicating suggested timeframe applies to all action items under each Initiative (Recommendations & Key Actions), except for Initiatives 7) and 9), the "√" mark applies to the action item it aligns with.

PAGE | 46 CAPITAL AREA DEVELOPMENT PLAN