







City Hall Grounds

FOR STAFF REVIEW D1 - December 2017

Prepared for:



Prepared by:



SPH Planning & Consulting Ltd 113 Miranda Avenue Toronto, ON M6B 3W8



Table of Contents

	Introduction	2		
	Facility Audit Summary	4		
	Site Mapping & Floor Plans	5		
	Barrier Removal Action Plan	6		
	Section A: Exterior Environments	A1	Section C: Building Systems, Controls and Communications	
A.1.0	General Comments	A2	C.1.0 General Comments	(
A.2.0	Site & Building Signage	A3	C.2.0 Exterior Lighting	(
A.3.0	Public Transportation – Transit Stops and Shelters	A5	C.3.0 Interior Lighting	(
A.4.0	Parking and Passenger Loading Zones	A6	C.4.0 Interior Signage and Wayfinding	(
A.5.0	Exterior Pedestrian Routes	A8	C.5.0 Emergency Systems - Fire and Life Safety Issues	(
A.6.0	Ramps	A8	C.6.0 Public Amenities - Public Telephones, Drinking Fountains	
A.7.0	Stairs and Steps	A9	C.7.0 Card Access Systems and Building Security Systems	
٥.8.	Exterior Amenities and Street Furniture	A10	Section C Photos	
	Section A Photos	A13		
	Section B: Interior Environments	B1	Section D: Special Facilities, Spaces and Environments	
B.1.0	General Comments	B2	D.1.0 General Comments	
B.2.0	Building Entrances	В3	D.2.0 Assembly Areas, Activity Rooms and Meeting Rooms	
3.3.0	Main Reception Areas and Lobbies	B5	D.3.0 Kitchens, Cafeterias and Dining Areas	
B.4.0	Interior Circulation Routes and Corridors	В9	D.4.0 Office Environments	
B.5.0	Doors and Doorways	B11	D.5.0 Somba K'e Service Building	
B.6.0	Ramps	B15	D.6.0 Fireweed Studio	
3.7.0	Stairs and Steps	B16	Section D Photos	
B.8.0	Elevators, Lifts and Escalators	B17		
B.9.0	Washroom Facilities	B19		
	Section B Photos	B26		





1.0 Introduction

This Barrier Removal Action Plan identifies all work and upgrades required to make the **YK City Hall Grounds** accessible, meeting the needs of all building users from a 'cross-disability' perspective. The overall goal of this project is to improve the level of accessibility experienced at this location by users with a broad range of disabilities. Accessibility compliance for this building was evaluated based on criteria established within the Ontario Building Code (OBC 2012, Section 3.8, including amendments for 2015), the Canadian Standards Association's "Accessible Design for the Built Environment" (B651-12, revised 2015) design standard, the AODA's Integrated Accessibility Standards Regulations (IASR) "Design of Public Spaces Standards" (Part IV.1, Accessibility Standards for the Built Environment), recognized "best practices" including the City of Calgary Accessibility Design Standards (2016) / BF Design Guide (2017), and the consultant's audit experience.

1.1 Report Organization

The Barrier Removal Action Plan is organized as a spreadsheet, following the headings used to describe a typical "journey sequence" a user might take, which is also used during the auditing process. This allows easy cross-referencing by municipal Staff and Facility Managers responsible for this location. The Action Plan consists of **four (4) Sections**:

- A: Exterior Environments
- **B: Interior Environments**
- C: Building Systems, Controls and Communications
- D: Special Facilities, Spaces and Environments

For each Section, detailed recommendations are provided to remove barriers and address any accessibility issues identified during the audit process. Priorities for removing barriers related to specific building elements and the location of barriers are also identified. Finally, estimates for removing barriers, based on the number of units involved or 'quantity', are identified to establish a detailed barrier removal budget for each section. Costing estimates reflect 2017 dollars and the Consultant's experience with similar building types and knowledge of existing pricing in today's construction market. Additionally, cost data for the Canadian construction industry was referenced as required to provide accurate estimates, based on Hanscomb's "Yardsticks for Costing" (current edition).

2.0 ESTABLISHING PRIORITIES

Priorities for barrier removal and prevention are identified based on the Consultant's professional opinion and experience. Generally, priorities reflect a variety of criteria to ensure a cross-disability approach is applied to each barrier removal activity. This approach recognizes that there were different types of barriers identified at this location that affect different types of disabilities. Priorities are important to provide a baseline for strategically removing barriers in the most cost effective ways. Overall, recommendations for barrier removal at this location are based on the following "high, medium and low" priority rating scale:

Priority 1 (Short-Term): Items giving immediate concern for safety or a significant barrier that requires prompt attention. Generally relates to a building code issue as well as actions that have minor cost implications (e.g., temporary obstructions, maintenance issues).	implementation: 0 to 2 Years
Priority 2 (Medium-Term): Essential items required to provide an acceptable level of access for persons with disabilities, and to be completed within the short term (e.g., highly used items). Generally relates to actions that need to be implemented as soon as it is practical.	Time period for implementation: 3 to 6 Years
Priority 3 (Long-Term): Items of best practice (e.g., Guidelines & CSA) and/or to be implemented when relevant area/element of the building is renovated, maintained, or	Time period for

Priority 3 (Long-Term): Items of best practice (e.g., Guidelines & CSA) and/or to be implemented when relevant area/element of the building is renovated, maintained, or upgraded. Often refers to actions that require significant structural alterations and construction costs, which would only be possible to implement over a long-term works schedule.

Time period for implementation: 7 to 10 Years

This priority rating scale is designed as a framework only, for assisting with the implementation decision-making process. Overall, this scale should not be viewed as a 'rigid' evaluation tool, recognizing many priorities are very subjective in nature — what may be a considered a high priority for removing barriers related to one type of disability may not be seen as a high priority for another type.





3.0 BUDGET SUMMARY

Preliminary budget estimates for this location, itemized for each Accessibility Audit Report Section, are summarized as follows:

Section	Cost
A. Exterior Environments	\$74,250.00
B. Interior Environments	\$145,200.00
C. Building Systems, Controls & Communications	\$10,350.00
D. Special Facilities, Spaces & Environments	\$85,500.00
Total Cost (All Sections):	\$315,300.00

Preliminary budget estimates for this location, according to priority levels for each Accessibility Audit Section, are summarized as follows:

Section	Priority 1	Priority 2	Priority 3
A. Exterior Environments	\$35,250.00	\$32,000.00	\$7,000.00
B. Interior Environments	\$36,700.00	\$58,500.00	\$50,000.00
C. Building Systems, Controls & Communications	\$350.00	\$10,000.00	\$0.00
D. Special Facilities, Spaces & Environments	\$23,000.00	\$42,500.00	\$20,000.00
Total Cost (By Priority):	\$95,300.00	\$143,000.00	\$77,000.00

4.0 Additional Comments

The following Barrier Removal Action Plan provides a detailed overview of accessibility issues to be addressed at this location, individual priorities and preliminary cost estimates for each building or site element reviewed during the audit.





FACILITY AUDIT SUMMARY



Date of Audit:

July 2017

Name of Auditor(s):

Shane Holten

City Hall

Facility Information

Name:	City Hall
Туре:	Administration
Contact Person:	David Hurley, Facilities Manager
Address:	4807 52nd Street
Date of Construction:	Unknown
Number of Floor(s):	2
Gross Floor Area (GFA) or Square Footage:	Unknown
General Layout & Configuration:	Council Chambers, Meeting/Assembly Rooms, Offices, Public Washrooms, Department Services / Customer Services.



Accessibility Information

Estimated # of Total Parking Spaces:	60 (Staff Parking Lot); 27 (Public, on-street)
Number of Accessible Parking Spaces:	3 (Public, on-street)
Total # of Entrance(s):	2
Total # of Accessible Entrance(s):	1
Number of Public Entrance(s):	2
Number of Staff Entrance(s):	1 (north west side, adjacent to staff parking)





SITE MAPPING + FLOOR PLANS

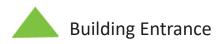
1. Exterior Mapping: City Hall

2. Floor Plans: City Hall







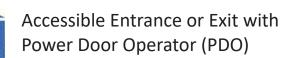


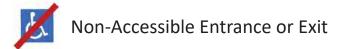
Building Exit



Pedestrian Route

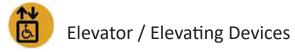














Accessible Seating Spaces































City of Yellowknife

Title:

Legend

Prepared by:



Project Name:

Accessibility Audit

Project #:

CoYK-010517

Date:

Sheet:

L-1





Facility:

City Hall

Address:

4807 52 Street, Yellowknife, NT X1A 2N4

Title:

Site Plan

Ref North N.T.S



Prepared by:



Project Name:

Accessibility Audit

Project #:

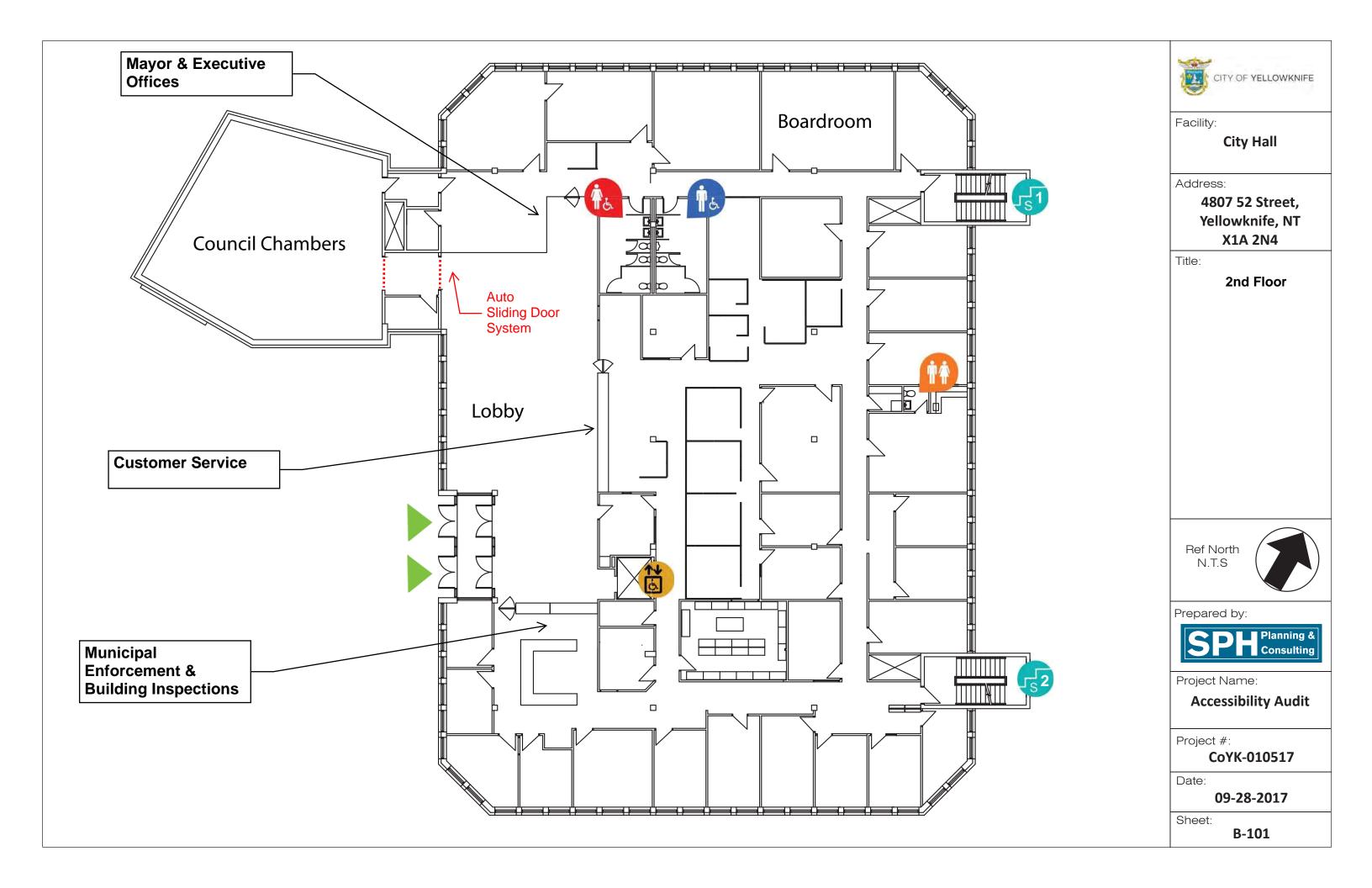
CoYK-010517

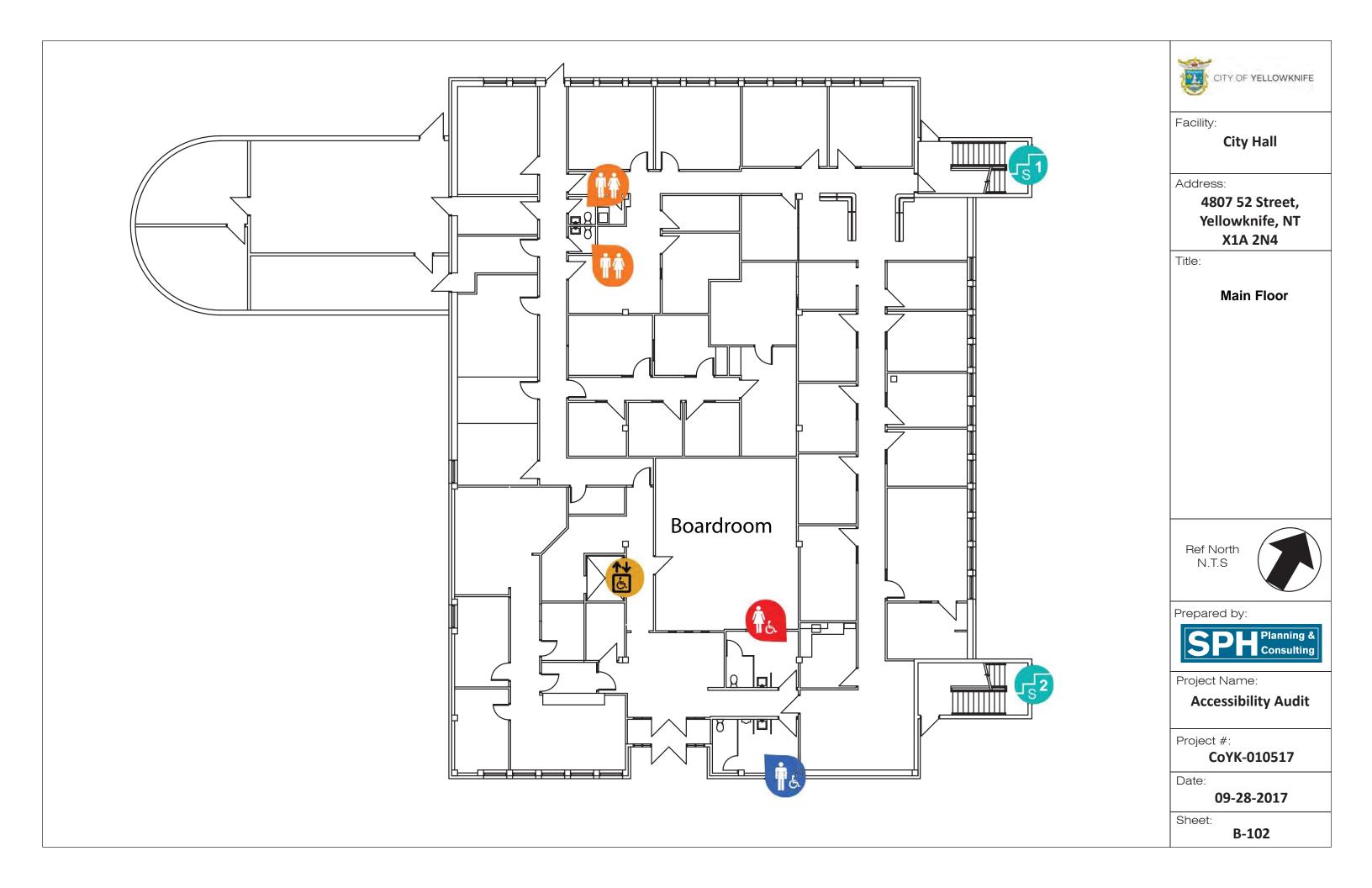
Date:

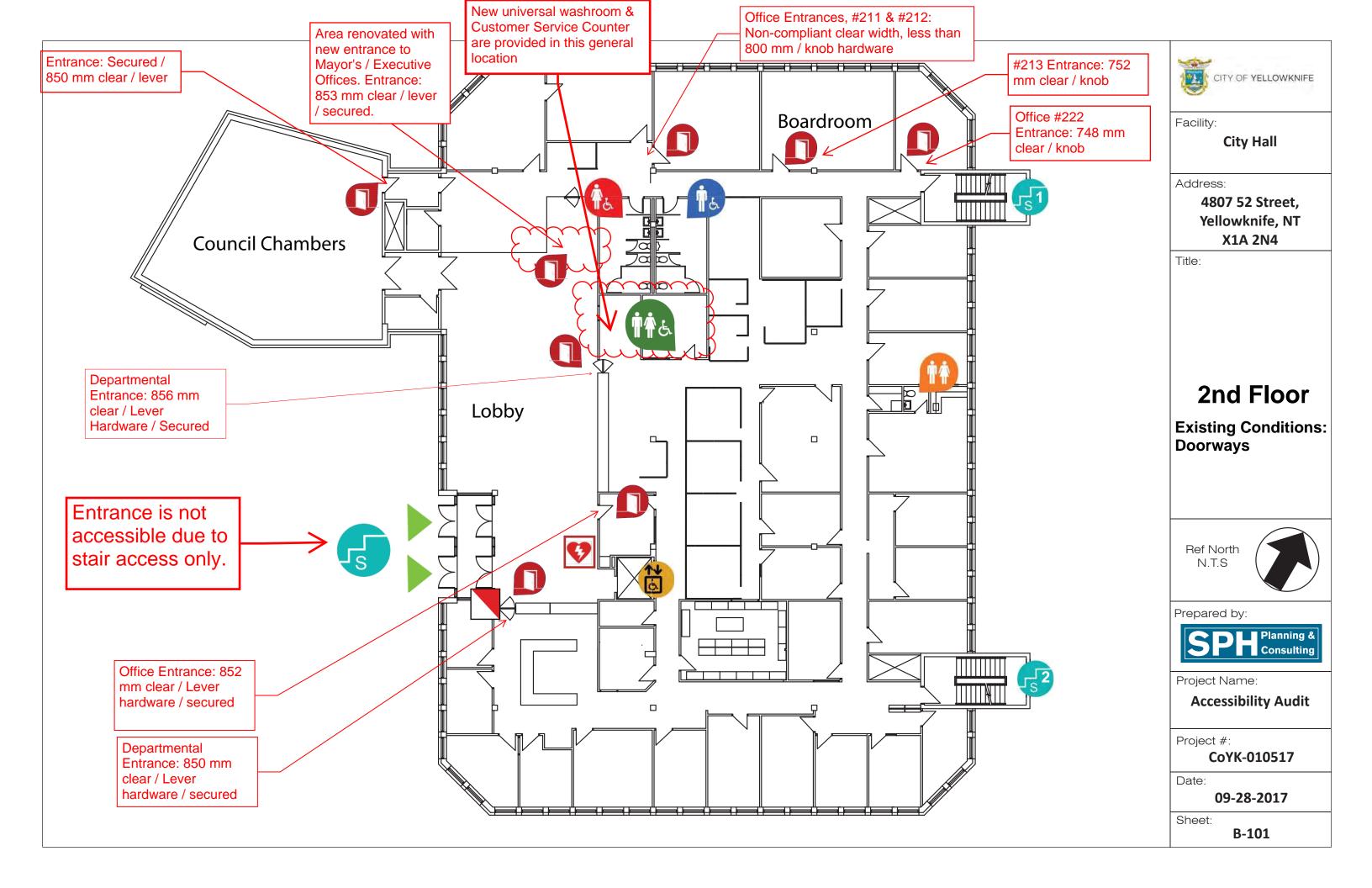
09-28-2017

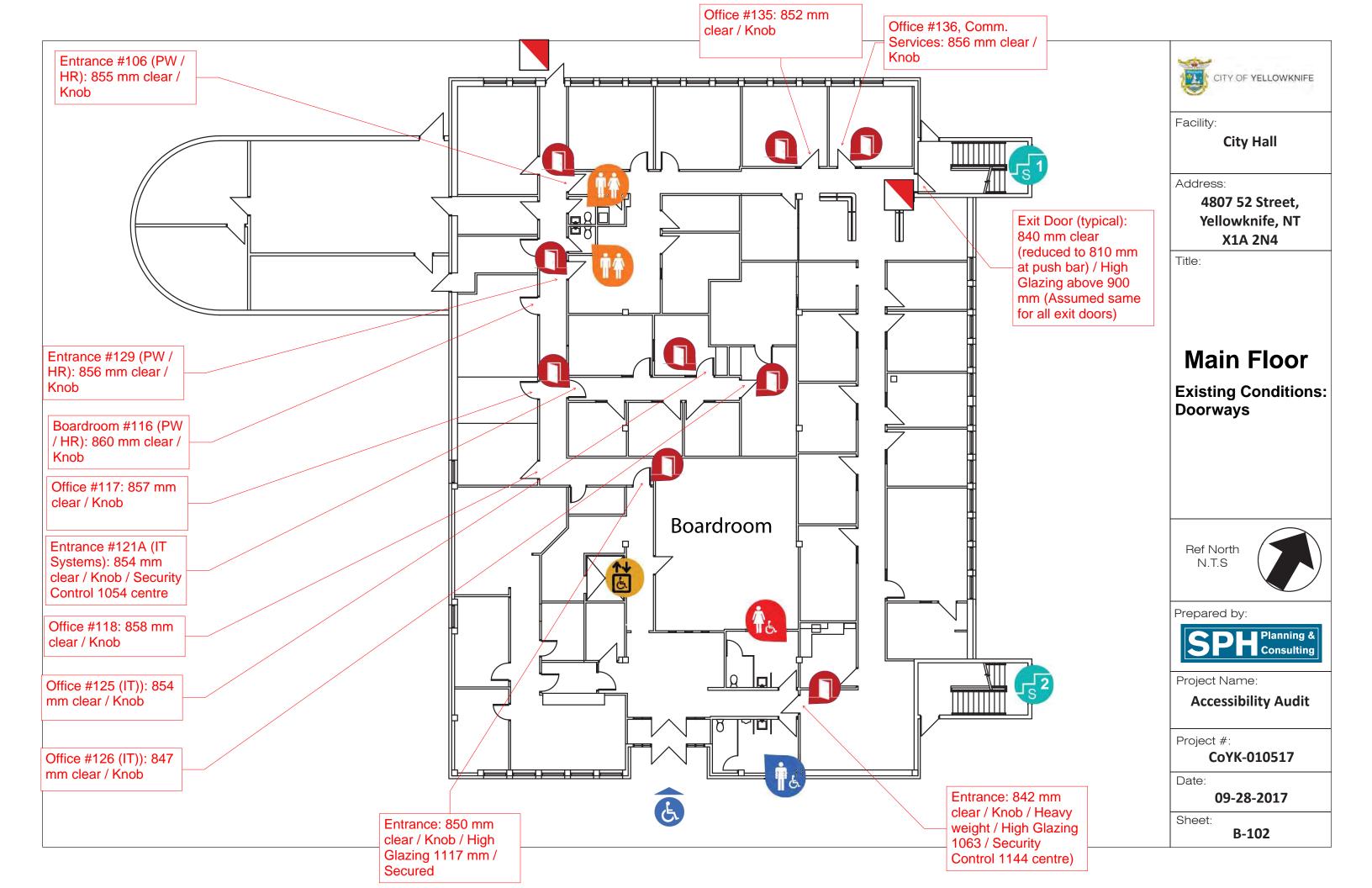
Sheet:

A-101











BARRIER REMOVAL ACTION PLAN

Section A: Exterior Environments

Section B: Interior Environments

Section C: Building Systems, Controls & Communications

Section D: Special Facilities, Spaces & Environments









A.1.0 GENERAL COMMENTS

Exterior Environments:

Key elements reviewed in this section include: site and building identification and information signage; parking; exterior pedestrian circulation routes; and street furniture / public amenities.

The following summary observations were made at the time of the audit:

- (a) Accessible parking spaces: No access aisles are provided and shared between 2 spaces. Users must travel along roadway to reach curb ramps (where provided). Existing curb ramp adjacent to accessible on-street parking spaces is non-compliant and gets blocked when car is parked in adjacent space.
- (b) Informational and directional signage is typically provided, however, some additional upgrades are required to enhance accessibility (e.g., upgrading of colour contrast and providing additional directional signage in strategic locations.
- (c) Stair access only is provided at West Entrance. Stair treads and risers are in disrepair. Overall, stair handrail design is dated and does not meet current accessibility requirements / expectations. No colour contrasted stair tread nosings are provided for users with vision loss.
- (d) No tactile warning surface indicators are provided at existing curb ramps, including key intersections.
- (e) Generally, no consistent provision of accessible seating / rest areas was identified throughout exterior. No accessible picnic tables were identified.
- (f) Overall, most exterior pedestrian routes and surfaces are in very good to excellent condition and appear to have been recently upgraded.







			Photo			Cost per		Additional	Buc	get Allowance	e (\$)	
Ref #		Accessibility Issue	Ref.	Recommendation(s)	Location(s)	Unit	# of Units	Comment	P1 Short-Term	P2 Medium-Term	P3 Long-Term	
Α	.2.0 S	SITE & BUILDING SIGNAG	E									
Genera		Site and building identification signage is prominent, mounted on front façade of this facility (west side). Refer to Photos A1 and A2.										
A.2.1		Signage: Site and building identification signage provision appears to be suitable but may be dated - text appears to be faded and it may be difficult to identify facility when approaching from east or south sides due to limited colour contrast (e.g., faded colours). A facility identification sign is provided at entry to public plaza / gathering area (south side). Facade signage text is typically dark black colour, which contrasts well with red brick background but appears to have faded. Address identification signage appears small and difficult to locate.		When upgrading exterior in future, provide new building and site identification signage, that is clearly visible and prominent, viewable when approaching from all sides and with full accessibility features integrated. Based on existing condition of signage, upgrade is not considered a high priority or immediate need unless exterior signage upgrades / or related renovations are undertaken. Costing of signage can vary considerably, depending on type. A preliminary cash allowance is provided at this time to upgrade colour contrast (e.g., painting / touch up, if possible based on material / signage type).	South & west sides.	\$10,000.00	Varies	Facility Management Review		\$10,000.00		
A.2.2		Informational / Directional Signage: No directional signage is provided to identify location of accessible entrance, when arriving and using the accessible parking spaces off of street (e.g., accessible entrance is located at the side, it is not clearly visible and it is not marked with the International Symbol of Accessibility).	A3	Install identification/directional signage to guide users to location of accessible entrance from accessible parking area(s) and when approaching from south east or south west sides. (e.g., upgrade of existing trail directional signage (post mounted). Providing additional signage installed at inaccessible entrance (west entrance) may also benefit users who access site from waterfront area or trail locations (e.g., especially users unfamiliar with facility, including tourists).	South entrance.	\$1,500.00 Cash Allowance	Varies	Maintenance Required	\$1,500.00			





		Photo Ref.	Recommendation(s)	Location(s)	Cost per Unit	# of Units	Additional Comment	Budget Allowance (\$)		
Ref #	Accessibility Issue							P1 Short-Term	P2 Medium-Term	P3 Long-Term
A.2.3	Lighting: Daytime lighting conditions were reviewed only. Generally, lighting fixtures appear to be provided as part of exterior façade and / or canopy.		Validate illumination of exterior signage during night- time conditions. To be conducted by Facility Manager. Coordinate with Action C.2.1.	Throughout exterior.	Allow \$250.00 for external review	See Action C.2.1.	Facility Management Review	\$250.00		
							Cost Summary	\$1,750.00	\$10,000.00	\$0.00
							Total Cost A.2.0	\$11,750.00		





	Accessibility Issue	Photo Recommendation(s)	Lagation(s)	Cost per		Additional	Budget Allowance (\$)					
Ref #			Recommendation(s)	Location(s)	Unit	# of Units	Comment	P1 Short-Term	P2 Medium-Term	P3 Long-Term		
A.3.0	A.3.0 Public Transportation - Transit Stops & Shelters											
A.3.1	Not applicable. Not part of the scope of this project.											
							Cost Summary	\$0.00	\$0.00	\$0.00		
							Total Cost A.3.0		\$0.00			





			Photo			Cost per		Additional	Bud	lget Allowance	e (\$)		
Ref#		Accessibility Issue	Ref.	of. Recommendation(s) I	Location(s)	Unit	# of Units	Comment	P1 Short-Term	P2 Medium-Term	P3 Long-Term		
A.	A.4.0 PARKING & PASSENGER LOADING ZONES												
General Comments		of this report for parking locations. Public Parking: Two (2) on-street, accessible parking	g spaces a	of the site. Parking Lot consists of approximately 60 sp re provided (angled), located on the south west side of angled), located on the south east side of site (49th Str	site (49th Street	- out of twenty	[20] estimated	on-street parking	•		r Plan Section		
A.4.1		spaces	A6, A7, A8	Reconfigure existing accessible parking spaces to incorporate suitable access aisles (e.g., shared between two spaces) and dimensions (e.g., universal spaces, suitable to accommodate both vans and cars). (Note: Consider whether consolidating all spaces in front of accessible entrance is more feasible where the existing curb ramp can be upgraded for compliance). Link new access aisles to a clearly marked, safe, and continuous accessible route with level transitions and/or curb ramps as required, as part of shortest accessible route leading to main accessible entrance. Provide TWSI at all curb ramps. Design access aisles and curb ramps to allow users to travel in front of parking spaces and not behind them. Facility Management to confirm formal count of parking space provisions. Existing asphalt appears to be in good condition.	49th Street.	\$10,000.00 Cash Allowance		Detailed Study Required	\$10,000.00				





	Accessibility Issue	Photo	Recommendation(s)		Cost per	# of Units	Additional Comment	Budget Allowance (\$)		
Ref #		Ref.		Location(s)	Unit			P1 Short-Term	P2 Medium-Term	P3 Long-Term
A.4.2	Provision & Design: No accessible spaces are provided and designated with signage / pavement markings, out of a total of 60 spaces. Note: 4% of total number of spaces provided is considered suitable for accessible space provision. Additional best practices should be reviewed prior to implementation and/or provision to be based on public consultation.	A12, A13	Provide three (3) new designated accessible parking spaces (as close as possible to accessible entrance). Refer to previous requirements in A.4.1. Provision not considered a high priority at this time, as no staff with disabilities were identified. Priority to be monitored, including if any staff accommodations are requested. Cash allowance includes curb ramp and TWSI provision if required. Detailed design is required for space layouts.	(east side).	\$2,500.00 Cash Allowance	3 (minimum)	Detailed Study Required		\$7,500.00	
							Cost Summary	\$10,000.00	\$7,500.00	\$0.00
							Total Cost A.4.0	\$17,500.00		





		Photo			Cost per Unit	# of Units	Additional	Buc	dget Allowance	e (\$)
Ref#	Accessibility Issue	Ref.	f. Recommendation(s)	Location(s)			Comment	P1 Short-Term	P2 Medium-Term	P3 Long-Term
	5.0 Exterior Pedestria	n Rout	ES							
Genera Comme		utes were in v	ery good condition throughout exterior, with the except	ion of curb ramp c	lesign at some	locations. No	tactile walking surf	ace indicators	(TWSI's) were	identified at
A.5.1	General Provision: No major problems were identified. Typical public sidewalks and accessible routes have concrete or brick paver surfaces, in very good to excellent condition.	A12, A13, A14, A15, A17, A18, A19, A20, A21, A24, A25, A27, A29, A30, A31, A32, A37, A38	No upgrades required at this time. Surface conditions to be monitored as part of ongoing maintenance.	City Hall Grounds & throughout site perimetre (sampled areas).	NA	NA	Maintenance Required			
A.5.2	Curb Ramps: Tactile Walking Surface Indicators (TWSI's) None provided.	A16	Provide TWSI's at all curb ramps, including at key intersections that are beyond immediate connections of site perimetre Note: Condition of all existing curb ramps to be validated by City as part of ongoing monitoring and review (e.g., surfaces, slopes etc.).	49th Street (various locations). Refer to Mapping.	\$1,500.00 ea.	7 to 10 (+/-)	Cash Allowance Recommended	\$7,500.00	\$7,500.00	
							Cost Summary	\$7,500.00	\$7,500.00	\$0.00
							Total Cost A.5.0		\$15,000.00	





		Photo			Cost per tion(s) Unit #	# Of Units	Additional Comment	Budget Allowance (\$)			
Ref#	Accessibility Issue	Ref.	Recommendation(s)	Location(s)				P1 Short-Term	P2 Medium-Term	P3 Long-Term	
A.6	A.6.0 RAMPS										
A.6.1 Not applicable. No exterior ramps are provided at this location.											
							Cost Summary	\$0.00	\$0.00	\$0.00	
							Total Cost A.6.0		\$0.00		

Design & Features: Condition of stairs shows significant disrepair and deterioration (e.g., concrete surfaces of treads and risers). Existing handrails are oversized (e.g., grasping dimension requires pinching of fingers) and/or older style handrail with no consistent features (e.g., required extensions at top and bottom). No Tactile Walking Surface Indicators are provided at top landing of stair, extending the full width of stair. No colour contrasted stair nosings are provided.	Detailed design and review is required for new stair system and/or if other design options or extensive renovations are proposed for this entrance. Ensure an accessible design review is conducted for proposed stair replacement design drawings. Note: Based on existing condition of stairs, future replacement was identified by Facility Management. No costing allowance is provided at this time as accessibility features can be integrated as part of overall design of replacement stair system at minimal cost if integrated at the start of the design process.	West entrance.	NA	NA NA	Detailed Study Required			
					Cost Summary	\$0.00	\$0.00	\$0.00





		Photo			Cost per		Additional	Budget Allowance (\$)			
Ref#	Accessibility Issue	Ref.	Recommendation(s)	Location(s)	Unit	# of Units	Comment	P1 Short-Term	P2 Medium-Term	P3 Long-Term	
А	.8.0 Exterior Amenities & S	STREE	T FURNITURE								
A.8.1	Seating & Rest Areas: Metal benches with arm rests and back supports are typical and partially accessible. Seat surface is too low at 430 mm high. Colour contrast is strong, compared to background and concrete mounting surfaces. Some benches without arm rests and back supports are also provided and are not accessible. Generally, no accessible rest areas were identified, provided adjacent to benches to accommodate users of mobility aids (e.g., allow them to position themselves outside of the path of travel and transfer to adjacent bench).	A20, A22, A23, A25, A28	Because areas are open concept along key pedestrian routes (e.g., at west entrance to City Hall & approach to waterfront), users of mobility aids can be accommodated without obstructing paths of travel. Upgrading of site furniture over time as furniture is replaced and/or based on request is recommended. A cash allowance for provision of 2 accessible seating / rest area locations is recommended. Consideration for accessible seating and rest area options is needed if renovations are considered in future. Providing a combination accessible bench with adjacent rest area is a key consideration when upgrading exterior areas in future To be reviewed by Facility Management.	South & west sides of site. Throughout exterior (Somba K'e Park).	\$5,000.00	TBD (Concrete pad + bench)	Cash Allowance Recommended	\$10,000.00			
A.8.2	Maintenance (Vegetation / Trees): Some vegetation adjacent to seating areas required maintenance (temporary barrier observed).	A25	Maintain vegetation growth and monitor at all times, including any tree branches adjacent to seating areas and/or along pedestrian paths of travel.	Throughout exterior.	NA	NA	Maintenance Required				





		Photo			Cost per	Unit # of Units Additional Comment P1	lget Allowance	et Allowance (\$)		
Ref#	Accessibility Issue	Ref.	Recommendation(s)	Location(s)	Unit				P2 Medium-Term	P3 Long-Term
A.8.3	Rest Areas (Mounting Locations): At some locations where bench seating is provided, concrete pads are not level with adjacent brick paver surfaces (e.g. potential tripping hazard). No major signs of upheaval or disrepair of surfaces was identified but this requires ongoing monitoring.	,	Maintain transition between concrete/brick paver surfaces where required. A preliminary cash allowance is recommended. Monitor surface conditions over time to ensure no tripping hazards at existing bench locations. Mounting surfaces of benches require a large base to accommodate accessible rest areas for users of mobility aids, when upgrading existing bench locations. New locations for accessible benches and rest areas can be identified as a higher priority upgrade.	Throughout exterior.	\$2,500.00	Varies TBD	Maintenance Required	\$2,500.00		






		Photo			Cost per		Additional	Budget Allowance (\$)		
Ref #	Accessibility Issue	Ref.	Recommendation(s)	Location(s)	Unit	# of Units	Comment	P1 Short-Term	P2 Medium-Term	P3 Long-Term
A.8.4	Amenities & Street Furniture: Standard picnic tables are provided and are not accessible (e.g., no accessible seating position and extended top surface on one end). Picnic tables are typically located on grass surfaces with no accessible route adjacent. No accessible picnic tables were identified. Grating used at base of trees is generally suitable. Colour contrast appears to have faded / worn.	A26, A27, A34, A37, A38	Provision to be reviewed by Facility Management. Provide at least one accessible picnic table in short term. Upgrading picnic tables over time as furniture is replaced and/or based on accommodation requests is recommended. An additional cash allowance is recommended between short & long terms. For tree gratings, ensure level transition at edges (e.g., no tripping hazards). Maintain strong colour contrast of grate surfaces to assist with identification by pedestrians. Regular monitoring and maintenance is required.	Throughout exterior.	\$3,500.00	5 (minimum)	Facility Management Review	\$3,500.00	\$7,000.00	\$7,000.00
A.8.5	Waste Receptacles: Open tops for disposal are mounted at accessible height. Colour contrast (black) is strong, compared to background and mounting surfaces.	A26	No upgrade recommended at this time. Facility Management to address accessibility as part of procurement of exterior site furniture and amenities when upgrades are made on an ongoing basis.	Throughout exterior.	NA	NA	Facility Management Review			
							Cost Summary	\$16,000.00	\$7,000.00	\$7,000.00
						Total Cost A.8.0 \$30,000.00				











Colour / tonal contrast is limited for exterior signage, which is also setback from main pedestrian routes.



Colour / tonal contrast is limited for exterior signage (mounted on façade).



Approach to City Hall from south west side, off of 49th Street. Post-mounted directional signage is provided.



One (1) accessible on-street parking space (angled) is provided on south east side of site. No access aisle is provided. Curb ramp is blocked when vehicle is parked.



Two (2) accessible on-street parking spaces (angled) are provided on south west side of site.

No access aisle and curb ramp is provided and users must travel behind parked cars on roadway.



Curb ramp (south east side, adj. to on-street accessible parking space): Running slope is suitable at 7.6 percent. No TWSI is provided.

Transition between roadway and curb ramp surfaces is too high.







Curb ramp (south east side, adj. to on-street accessible parking space): Transition between roadway and curb ramp surfaces is too high.



Curb ramp (south east side, adj. to on-street accessible parking space): Running slope of flared side is suitable at 9%.



Curb ramp (south east side, adj. to on-street accessible parking space): Transition between roadway and curb ramp surfaces is too high.



View of staff parking lot (east side of site): No accessible parking spaces are provided.



Curb ramp (south east side, adj. to on-street accessible parking space): Running slope of flared side is suitable at 9.8%.



A12 Accessible walkway (east side of site). Surface is in very good condition and is well maintained. No problems were identified.







A13

View of staff parking lot (east side of site): No accessible parking spaces are provided.



A16

No tactile walking surface indicators typically provided at curb ramps at pedestrian crosswalks.



Approach to rear staff entrance / exit (north east side of site). No problems were identified. Chains mounted between posts are not cane detectable for users with vision loss and may result in potential bumping / tripping hazards.



Accessible walkway, to accessible entrance (south side), is in very good condition and surface is well maintained. No problems were identified.



ACCESSIBLE Walkway (view from north east side of site) is in very good condition and surface is well maintained. No problems were identified.



Accessible walkway, to accessible entrance (south side), is in very good condition and surface is well maintained. No problems were identified.








Typical exterior waste receptacle is accessible for users of mobility aids (e.g., open top height for use). Black colour contrasts well with surroundings.



A20 Typical exterior bench seating is accessible.
Adjacent clear space on at least one side of benches is not consistently provided.



View of accessible sidewalks and walkways (south west side of site).



View of staircase to main entrance which is not accessible. Handrail design is dated and not fully accessible. Stair tread and riser surfaces are in disrepair and rusting of handrails was evident at some locations.




A23
Typical exterior bench seating is accessible.
Adjacent clear space on at least one side of benches is not consistently provided.



Approach to waterfront, west side of site.
Stamped concrete / brick paver surface is generally in very good condition.







A25 Some bench seating is not accessible, with no back support and adjacent clear space provided on at least one side (e.g., for transfers). Some vegetation also requires maintenance where it obstructs use of bench.



A28 Typical bench seating with arm rests, both sides. Space is potentially available at side of bench for transfers.



Typical picnic tables are not accessible and are not provided on or as part of accessible route (e.g., placed on grass surface only).



Approach to waterfront (south west side). No problems were identified.



Typical picnic tables in background are not accessible and are not provided on or as part of accessible route (e.g., placed on grass surface only).



Accessible walkway (view from north west side of site). No problems were identified.







View of Somba K'e Park (north west side of site).



Typical picnic tables in background are not accessible and are not provided on or as part of accessible route (e.g., placed on grass surface only).



View of Somba K'e Park (north west side of site).



Some bench seating is not accessible, with no back support and at least one arm rest. Adjacent clear space provided on at least one side is typically limited size (e.g., for transfers).



View of entry point, Frame Lake Trail (north side of site).



Transition between edge of concrete and brick paver surfaces is uneven and sloped, which results in potential tripping hazard.







Generally, public sidewalks are well maintained, with surfaces in excellent condition. Suitable gratings are typically provided. Colour contrast appears to have faded for some grates.



A38 Generally, public sidewalks are well maintained, with surfaces in excellent condition. Suitable gratings are typically provided. Colour contrast appears to have faded for some grates.









B.1.0 GENERAL COMMENTS

Interior Environments:

Key elements reviewed in this section include: Building entrances and reception areas / lobbies; interior circulation routes / doors; and elevators and washroom facilities.

Refer to Section D, for a review of Council Chambers, Meeting Rooms and Staff Offices.

The following summary observations were made at the time of the audit:

- (a) One of two entrances provided is accessible (south side), however, some non-compliance issues were identified related to the size of the entrance vestibule (e.g., limited clear floor space is provided), as well as the size and mounting locations of the power door operator controls (e.g., exterior and interior sides of accessible entrance vestibule).
- (b) Men's and Women's washrooms are identified as accessible through door-mounted signage, however, features and amenities are typically non-compliant. Overall design is not compliant with current accessible design standards/guidelines and expectations.
- (b) A universal washroom is provided on 2nd floor, in close proximity to Council Chambers. Some non-compliance issues were identified including lack of power door operator at entrance and some limited clearances for interior floor space.
- (c) An elevator is provided for access between floor levels and key accessibility features appear to be suitable.
- (d) Overall, additional strategies to accommodate users with varying types of disabilities, including both public and staff, may need to be addressed on an ongoing basis, as identified in this section.







			Photo			Cost per		Additional	Bud	rt-Term Medium-Term Long	e (\$)	
Ref#		Accessibility Issue	Ref.	Recommendation(s)	Location(s)	Unit	# of Units	Comment	P1 Short-Term		P3 Long-Term	
В	B.2.0 BUILDING ENTRANCES											
Genera Commo			the building	tair access only (Referred to as West Entrance). is accessible (Referred to as South Entrance). Level ac	cess and a powe	r door operator	for users of mo	obility aids is provi	ded. A gently s	loped accessibl	e route is	
B.2.1		Door Width: Exterior / interior vestibule doors Clear width of 864 to 869 mm is compliant. Interior door closes very quickly. Accessible doors (both sides) are not consistently marked with the International Symbol of Accessibility (ISA) decal and/or signage is worn / faded. Exterior door is marked.	B1 to B8	Ensure accessible doors are marked with ISA decals (both sides). Coordinate with recommendations for vestibule upgrade. Refer to costing B.2.2.	South entrance.	NA Refer to B.2.2	NA	Cash Allowance Recommended				
B.2.2		Entrance Vestibule: Depth of vestibule (1543 mm in total) is non-compliant for accommodating users of mobility aids, especially larger scooters and power chairs. Only 560 mm clear width is provided between exterior door and interior door (when open, 90 degrees).	B3, B4, B6	Option 1: Expand vestibule to provide 1500 mm minimum clearance between doors that open in series (e.g., when interior vestibule door is in the open position). Coordinate provision of new PDO controls. Option 2: Alternatively, provide automatic sliding door system as part of existing vestibule (e.g., replace existing swing doors).	South entrance.	\$25,000.00	NA	Cash Allowance Recommended			\$25,000.00	
B.2.3			B2, B3, B4, B5	As priority & short term upgrade, provide new PDO controls (exterior and interior sides) 600 mm (min) to 1500 mm (max), clear of any inside corner or door swing. Re-adjust all door opening / closing timing as required. Alternatively, coordinate with vestibule upgrades B.2.2, depending on option implemented.	South entrance.	\$5,000.00	Varies	Cash Allowance Recommended	\$5,000.00			





		Photo			Cost per		Additional	Bud	iget Allowance	e (\$)
Ref #	Accessibility Issue	Ref.	Recommendation(s)	Location(s)	Unit	# of Units	Comment	P1 Short-Term	P2 Medium-Term	P3 Long-Term
B.2.4	Accessible entrance may be hard to identify and/or locate by users that are not familiar with the facility and when arriving at accessible parking area (e.g., no directional signage and door is not clearly visible due to setback etc.).	B1	Refer to Section A.2.0 for exterior signage upgrades.	South entrance.	NA	NA	Cash Allowance Recommended			
B.2.5	Door Hardware: Requires pinching of fingers and tight grasp to use. Some users who may be able to use stairs, may have difficulty using existing hardware.	B13, B14	Upgrade door hardware to large, D-pull type hardware or alternate accessible hardware. Address when hardware requires upgrading. No cash allowance is recommended at this time. Note: Assumed most users would enter via accessible entrance which is available.	West Entrance.	NA	NA				
							Cost Summary	\$5,000.00	\$0.00	\$25,000.00
							Total Cost B.2.0		\$30,000.00	





D. (#	4	Photo		1 (Cost per	# - 6 H - 2	Additional	Buc	lget Allowance	(\$)
Ref#	Accessibility Issue	Ref.	Recommendation(s)	Location(s)	Unit	# of Units	Comment	P1 Short-Term	P2 Medium-Term	P3 Long-Term
В	.3.0 Main Reception Areas	. & Loв	BIES							
B.3.1		B25, B27, B28	Install overhead identification signage, with accessibility features (e.g., colour contrast, large size text, pictograph etc.). Ensure chair is not kept underneath counter service during regular hours in order that users of mobility aids can approach and use directly. Alternatively, ensure staff are trained to provide accommodations immediately and based upon request. Note: A moveable chair is provided. Top seat surface is 478 mm high, with arm rests. Seat surface is 494 mm wide and 456 mm depth which is suitable.	Service Dept.	\$1,500.00 Cash Allowance	Varies	Staff Training / Awareness	\$1,500.00		
B.3.2		B23, B26, B27	information signage (e.g., International Symbol for	2nd floor, Customer Service Dept. (accessible counter) All transaction counters, 2nd floor.	\$3,500.00 (ALD) Cash Allowance	1	Policy / Practice / Procedure Review	\$3,500.00		
B.3.3		B20, B23, B26	Upgrade counters when interior renovations occur in future, to provide a lowered, accessible service	2nd floor, Municipal Enforcement / Customer Service / Mayor's & Executive Offices.	NA	3	Detailed Study Required			





		Photo			Cost per		Additional	Bud	lget Allowance	· (\$)
Ref#	Accessibility Issue	Ref.	Recommendation(s)	Location(s)	Unit	# of Units	Comment	P1 Short-Term	P2 Medium-Term	P3 Long-Term
B.3.4	Reception Counter: No lowered section of transaction counter is provided, with top surface mounted at standing height at 1058 mm. No knee space is provided below for users of mobility aids. Hand cleanser dispenser mounted too high.	B69, B70, B71	Lower and/or relocate hand cleanser dispenser to accessible height (1200 mm max). Provide lowered accessible transaction counters and/or shelf. (Note: Based on limited public use, assumed to be lower priority and upgrade can be addressed when systems furniture is upgraded. Priority may change if staff request for accommodation is made). Install counter loop when upgrading and/or provide assistive listening device with required information signage (e.g., International Symbol for Hearing Loss). A portable system may be suitable for use at all counters.	Main Floor, Community Services & Public Works.	\$5,000.00 Cash Allowance (Counters / ALD)	Varies	Maintenance Required		\$5,000.00	
B.3.5	Waiting Area: Furniture Clear space for mobilities aids is provided on one side of furniture. Furniture is not accessible with seat and table surfaces too low. Aisles between couch & table is narrow at 555 mm, however, space is available at one end of furniture for users of mobility aids to position. Note: Seating surface of leather couches is 412 mm high. Top surface of table is 424 mm high.	B29	Provide one accessible bench with back & arm support. Provide an accessible side table. As furniture is upgraded over time, provide accessible seating and table options. This includes bench seating with arm rests and/or without arm rests to allow for transfer from wheeled mobility aids.	Waiting Area, 2nd floor.	\$2,500.00 Cash Allowance	Varies	Facility Management Review	\$2,500.00		
B.3.6	Waiting Area: Furniture No accessible seating option identified. Chair obstructs accessible path of travel. Seat surface is very low, including for Muskoka chairs provided on other side of lobby. Generally, circulation is suitable with ample floor space available if maintained.	B9, B10, B11	Relocate chair to keep accessible route clear. Provide one accessible bench with back & arm support. Provide an accessible side table.	South entrance vestibule, main floor.	\$2,500.00 Cash Allowance	Varies	Facility Management Review	\$2,500.00		





		Photo			Cost per		Additional	Buo	dget Allowance	e (\$)
Ref #	Accessibility Issue	Ref.	Recommendation(s)	Location(s)	Unit	# of Units	Comment	P1 Short-Term	P2 Medium-Term	P3 Long-Term
B.3.7	Line-up Guides: A lower edge is not provided for cane detection along base. A horizontal band is provided at top, but it is not stable/firm and could result in potential tripping / bumping hazards for users with vision loss.	B22	Provide accessible line-up guides with cane detectable base and/or limit their use to prevent potential bumping hazards for users with vision loss. To be monitored.	West entrance lobby, 2nd floor.	NA	NA	Facility Management Review			
B.3.8	Information displays: (e.g., pamphlets) Displays are not provided along or adjacent to accessible route. (Note: A range of shelving heights is provided - top display is mounted at 1118 which is suitable for side approach and reach).	B19	Relocate information display shelves to interior entrance lobby, adjacent to accessible path of travel. Provide same information at accessible entrance location (main floor). Ensure key information is mounted at accessible height 1200 mm maximum. Facility Management to review all public displays for consistent placement of information to address accessibility needs, including display cabinets.	West entrance vestibule. South entrance vestibule, main floor.	NA	NA	Policy / Practice / Procedure Review			
B.3.9	Floor Surfaces: Matting was slippery at time of audit. Temporary warning signage was posted.	B18	Refer to B.4.9. Ensure flooring conditions are routinely monitored and maintained (e.g., matting provided and inspected) in order to prevent any potential slipping and tripping hazards during regular operating hours.	West entrance vestibule.	NA	NA	Maintenance Required			
B.3.10	Ceramic tile surfaces: Generally, surfaces were well maintained at time of audit with matte finish and limited to no glare reflected off of surface, which can be problematic for users with vision loss.	B8, B9, B10	Ensure flooring surface is not highly polished and that a matte finish is maintained. Alternatively, weighted floor mats to be provided in order to reduce / minimize glare if required.	vestibule, main	NA	NA	Maintenance Required			





		Photo			Cost per		Additional	Buc	lget Allowance	: (\$)
Ref #	Accessibility Issue	Ref.	Recommendation(s)	Location(s)	Unit	# of Units	Comment	P1 Short-Term	P2 Medium-Term	P3 Long-Term
B.3.11	Displays, Information Boards, Awareness & Alternate Formats: Some information and/or postings are mounted too high for users of mobility aids. Display cabinets typically have top surfaces mounted too high and/or were not designed with accessibility in mind for all features, including any printed information / text.	B21, B24	,	City Hall (throughout interior).	NA	1 (Ongoing Training Modules)	Staff Training / Awareness			
			If required, City should consider providing information re: accessibility conditions online, to assist users with understanding conditions, including areas where full access may not be available (e.g., 2nd floor). Provide future accommodations as required and based on request.	Website.	Internal	Coordinate with Ongoing website upgrades.	Policy / Practice / Procedure Review			
							Cost Summary	\$10,000.00	\$5,000.00	\$0.00
							Total Cost B.3.0		\$15,000.00	





		Photo			Cost per		Additional	Bu	dget Allowance	: (\$)
Ref #	Accessibility Iss	ue Ref.	Recommendation(s)	Location(s)	Unit	# of Units	Comment	P1 Short-Term	P2 Medium-Term	P3 Long-Term
В	.4.0 Interior Circul	ATION ROUTES	& Corridors							
Genera Comm	This section primarily ad space and / or to provide	e additional clear width fo	corridors and/or circulation corridors in staff areas whe r circulation corridors / routes. ulation related to spaces adjacent to staff offices (priva	·	,	,	partitioning and / o	r furniture can	be adjusted to in	ncrease floor
B.4.1	Accessible routes: Corrid width 920 mm (min) or 15 (preferred), high circulation 1100 mm (min) recomment Central corridor between off boardroom is suitable clear between 1307 to 1404 wide column, adjacent to washroentrance. Fire extinguisher projects mmm (115 mm) and is a pote bumping hazard, with bottom 1037 mm high, which is not detectable for users with vision 1500 mm (min) and min) and min of the second 1037 mm high, which is not detectable for users with vision 1500 mm (min) and min) and min of the second 1037 mm high, which is not detectable for users with vision 1500 mm (min) of the second 1500 mm (min)	on mm on areas. nded. idees and width (reduced at om one than 100 ntial n edge at cane	Provide wing wall for cane detection of fire extinguisher and/or relocate where it does not project into accessible routes. Check all potential wall-mounted locations as part of interior maintenance.	2nd floor corridor (adj. Boardroom). Entrance, Main floor (adj. to Office #118). Various locations, throughout interior.	NA	2 (sampled) Other locations to be determined.	Maintenance Required			
B.4.2	Typical corridors are 1200 r No major problems were ide key circulation routes.		No upgrade required.	2nd floor corridors (typical).	NA	NA				
B.4.3	Corridor is suitable at 1215	mm wide. B62	No upgrade required.	Main floor, IT/Systems (Room #121A).	NA	NA				
B.4.4	Corridor to elevator is 1500 (typical), reduced to 1399 m (where column projects). Overhead directional and el identification signage is difficentify from a distance.	m wide B47, B48 evator	Provide additional informational and directional signage to assist users with locating elevator to access to 2nd floor. Provide signage closer to accessible entrance and lobby area. Monitor placement of cabinetry and other equipment to ensure clear width of route to elevator and adjacent floor space is not obstructed.	Entrance lobby, Main floor.	\$1,500.00 Cash Allowance		Maintenance Required	\$1,500.00		





		Photo			Cost per		Additional	Bud	get Allowance	÷ (\$)
Ref#	Accessibility Issue	Ref.	Recommendation(s)	Location(s)	Unit	# of Units	Comment	P1 Short-Term	P2 Medium-Term	P3 Long-Term
B.4.5		B59, B60, B61	No upgrade required related to corridor clearances. Relocate fire extinguisher and/or provide wing-wall for cane detection and to prevent potential bumping hazards. Refer to Section C.5.0, Emergency Systems.	Main floor, corridor adjacent to entrance & corridor adjacent to Room #121A.			Maintenance Required			
B.4.6		B66, B67, B68, B69	If space is reconfigured in future, increase corridor clear width to 1100 mm or wider (preferred) based on expected level of use.	Central corridor, Main Floor (HR & Public Works).	NA	NA	Facility Management Review			
B.4.7		B70, 71, B72	No upgrade required at this time.	Main floor, corridors (south side), adj. to Community Services Area.						
B.4.8	Some corridor clearances are temporarily obstructed due to placement of equipment / furniture, boxes etc. However, suitable clear width appears to be available.	B43, B44, B73	Remove stored items to maximize clear width for circulation in all corridors, for users of mobility aids. Ensure 1100 mm clear width (minimum).	2nd floor, west side (various locations); Main floor, corridor adjacent to Staff Kitchen.	NA	NA	Maintenance Required			
B.4.9	Floor mats/runners were slippery at time of audit. Signage was posted to advise users of potential slippery conditions. Some glare was observed, reflected off vinyl floor surfaces but it was considered it		Ensure matting is cleaned / maintained after-hours, where it results in potential slipping hazards (e.g., full carpet cleaning). Ensure adjacent flooring surfaces (e.g., tile or vinyl) are not highly polished in order to prevent potential slipping hazards and problems with glare. Where matting is used, ensure edges are secured (e.g., double-sided adhesive tape, use of weighted mats and/or other measures). Ensure mats are well maintained in order to prevent tripping hazards for all users.	2nd floor, Entrance lobby and waiting area. 2nd floor corridors (various locations).	NA	NA	Maintenance Required			
							Cost Summary	\$1,500.00	\$0.00	\$0.00
							Total Cost B.4.0		\$1,500.00	





			Photo			Cost per		Additional	Buc	lget Allowance	· (\$)
Ref #		Accessibility Issue	Ref.	Recommendation(s)	Location(s)	Unit	# of Units	Comment	P1 Short-Term	P2 Medium-Term	P3 Long-Term
E	3.5.0	Doors & Doorways									
Genera		This section addresses key circulation do Rooms are addressed in Section D of this		g entrances into Departments that are provided on each	ch floor. Additional	doors related t	to other spaces	s such as Council	Chambers, Sta	ff Offices and M	leeting
		Refer to Mapping Section of this report fo	or door identi	fication (e.g., clear width dimensions) throughout the fa	acility and a summ	ary of key infor	mation, recogr	nizing the number o	of doors that we	ere reviewed for	this location.
				accessibility features provided, the recommended shor s, recognizing main entrances off of public corridors are		upgrades is to p	provide access	ibility for staff, as a	accommodation	s are requested	d. There
B.5.1			B26, B28,	No upgrades are required.	Entrance,	\$3,500.00	2	Facility		\$7,000.00	
		,	B30, B31		Municipal	(power door		Management			
		(or 860 mm min recommended).		Optional: Provide power door operator to at least	Enforcement,	operator)	Power Door	Review			
				one main entrance to Staff areas. Provide	2nd floor.		Operators				
		More recently renovated entrances		International Symbol of Accessibility decal to identify	(sampled).		(PDO's)				
		(e.g., solid wood finish) to Departments		accessible door. To be determined based on staff	01-11						
		or Offices have 852 mm clear width or		request for accommodation and / or if high level of	Staff Entrances (2nd floor.						
		more, with lever door hardware (typical). Door surfaces contrast well with		public use is expected.	secured):						
		adjacent walls.		Upgrade is not considered a high priority at this time	securea).						
		adjacent wans.		since door is secured access only for staff use. There	Mayors &						
		No power door operators are provided.		is no public access to these areas unless	Executive						
		Doors are secured at all times.		accompanied by staff.	Offices (2); Enforcement						
		Note: 850 mm (min) clear width		A cash allowance for two (2) power door	(1); Customer						
		meets National Building Code		operators is recommended. Entrances to Mayor's	Service (1).						
		requirement. 860 mm (min) is		& Executive Offices identified as highest priority							
		recommended as best practice.		and expected level of use.							
	ļ	ļ	ļ		ļ	ļ		<u> </u>		ļļ	





		Photo			Cost per		Additional	Buc	lget Allowance	e (\$)
Ref#	Accessibility Issue	Ref.	Recommendation(s)	Location(s)	Unit	# of Units	Comment	P1 Short-Term	P2 Medium-Term	P3 Long-Term
B.5.2	Main Departmental Entrance(s): Clear door width, 810 mm minimum (or 860 mm min recommended). 850 mm clear width is provided and is suitable for existing condition. Knob door hardware is not accessible. No power door operator is provided. Door is secured (staff use only). Glazing, bottom edge is mounted too high at 1117 mm, for users of mobility aids.		Modify door to provide lower glazing (bottom edge at 900 mm max.). Provide lever door hardware. Optional: Provide power door operator. To be determined based on staff request for accommodation and / or if high level of public use is expected. Upgrade is not considered a high priority at this time based on staff use only (e.g., door is secured access only). This door location is preferred for public access, including users of mobility aids, since other main entry door to Departmental Area and Staff Offices is non-compliant overall. A cash allowance for a power door operator is recommended.	Entrance, Main floor (adj. to Office #118).	\$500.00 (lever hardware set) \$1,500.00 (glazing) Optional: \$3,500.00 (power door operator)	1 door Various upgrades	Facility Management Review	\$2,000.00	\$3,500.00	
B.5.3		B62, B64, B65	Provide lever door hardware. No power door operators are recommended at this time, unless based on staff request for accommodation, and / or if a high level of public use is expected. Some doors are kept open during regular hours. Upgrade is not considered a high priority at this time, since area has limited public use. No cash allowance for power door operators is recommended at this time.	Entrance, Main floor (Room # 129), Human Resources. Entrance, Main floor (Room #106), Public Works, Community Services & HR. Entrance, Main Floor (Room #101), IT / Systems.	\$500.00 (lever hardware set) Optional: \$3,500.00 (power door operator)	3		\$1,500.00		





		Photo			Cost per		Additional	Bud	dget Allowance	e (\$)
Ref #	Accessibility Issue	Ref.	Recommendation(s)	Location(s)	Unit	# of Units	Comment	P1 Short-Term	P2 Medium-Term	P3 Long-Term
B.5.4	Main Departmental Entrance(s): Clear door width, 810 mm minimum (or 860 mm min recommended). Only 842 mm clear width is provided with high glazing (bottom edge at 1063 mm). On public side, there is no clear wall / floor space at latch side of door. However, door appears to be staff use only and is secured. Security Control is 1144 mm centre which is suitable. Door weight is very heavy. Knob door hardware is not accessible.	B74	Provide lever door hardware. Adjust door closer to allow opening pressure/force of 5 pounds (max). A power door operator is required due to limited clear floor and wall space at latch side of door (600 mm minimum required). (Note: It does not appear that this door can be widened due to limited adjacent wall space. Detailed review/design is required). No power door operator is recommended at this time based on staff use only (e.g., door is secured access only). Consider upgrade if staff request for accommodation, and / or if a high level of public use is expected. Upgrade is not considered a high priority at this time, since area has limited public use. No cash allowance for power door operator is recommended at this time.	Secondary Entrance, Main floor, Public Works, Community Services.	\$500.00 (lever hardware set) Optional: \$3,500.00 (power door operator)	1	Facility Management Review	\$500.00		
B.5.5	Exit Door (Ground Level): Wall and floor space clearance (latch side of door) for approach by users of mobility aids is not provided due to location of radiator at base.	B63	Coordinated upgrades are required for the facility as a whole if it is determined that all exit doors will be upgraded over time. Note: Exit door clear width was not measured at this location. Refer to Section C.5.0.	Main floor, exit (north west side).	NA	NA	Facility Management Review			





		Photo			Cost per		Additional	Buc	lget Allowance	e (\$)
Ref#	Accessibility Issue	Ref.	Recommendation(s)	Location(s)	Unit	# of Units	Comment	P1 Short-Term	P2 Medium-Term	P3 Long-Term
B.5.6	Entrance/Exits to stairwells (Ground Level): Clear door width, 810 mm minimum (or 860 mm min recommended). Clear width of 840 mm is suitable for existing condition (reduced to 810 mm at push bar hardware). Appears typical for exit doors. Additional Notes: Stair #1, interior door (sampled): Lower edge of glazing is too high for users of mobility aids, above 900 mm from floor. However, required clear wall space at latch side of door is also not provided. Level access to exterior is not currently provided for users of mobility aids due to high transition to exterior walkway (one step). Stair #2: No direct, level access to grade level is provided from main floor and through stairwell.	B75, B76		Stair #1, Main Floor (north east side).	NA TBD: (Optional) \$500.00 (lever hardware set) \$1,500.00 (Glazing) \$3,500.00 (power door operator)	NA				
							Cost Summary	\$4,000.00	\$10,500.00	\$0.00
							Total Cost B.5.0		\$14,500.00	





			Photo			Cost per		Additional	Buc	iget Allowance	e (\$)
Ref#		Accessibility Issue	Ref.	Recommendation(s)	Location(s)	Unit	# of Units	Comment	P1 Short-Term	P2 Medium-Term	P3 Long-Term
В	.6.0	Ramps									
Genera Comm		None provided at this location.									
								Cost Summary	\$0.00	\$0.00	\$0.00
								Total Cost B.6.0		\$0.00	





			Photo			Cost per		Additional	Bu	dget Allowance	e (\$)
Ref #		Accessibility Issue	Ref.	Recommendation(s)	Location(s)	Unit	# of Units	Comment	P1 Short-Term	P2 Medium-Term	P3 Long-Term
В	.7.0	STAIRS & STEPS									
Genera Comm				exit / circulation stair systems are provided at the nor ditions. Landing 2634 mm wide by 1728 mm depth (total)		ast sides of the	building. Refe	er to Mapping Secti	on of this repo	ort for stair locati	ons.
B.7.1		Handrail Provision: Typically provided on both sides at suitable height and with suitable grasping dimensions. No extensions are provided (top & bottom). Handrails have strong colour contrast (e.g., painted brown/black compared to beige wall colour and mounting surface).	B77, B78, B79, B81	Provide handrail extensions, with suitable returns (to the wall or floor) on top and bottom landings, and ensure suitable grasping dimension. Confirm all handrail requirements to determine if full upgrade / replacement is preferred. Based on limited to no public use, upgrade not considered a high priority and can potentially be addressed as part of future upgrades to stairs when other work is undertaken. Stairs appear to be used by staff for circulation. Address as higher priority if requested by staff as an accommodation. Note: Space may not be available at some bottom landings to accommodate horizontal extensions, which would project into adjacent route and/or project into accessible route to exit door.		\$2,500.00 per stair system (2 or 3 sets per stair) Cash Allowance	2	Cash Allowance Recommended		\$5,000.00	
B.7.2		Tread Nosings: No colour contrasted nosings are provided.	B78, B79, B81	Upgrade stair tread nosings, with colour contrasted,, slip resistant nosings (50 mm depth minimum, extending full width of each tread). Based on level of use, upgrade is not considered a high priority, unless staff accommodation is requested.	Stair #1 & #2.	\$5,000.00 Cash Allowance \$30.00 per tread (+/-)	150 stair treads (+/-)	Maintenance Required		\$5,000.00	
B.7.3		Tactile Warning Surface Indicators (TWSI): None provided at top landings.	B80, B81	Install TWSI's at top landings of exit stairs. Based on level of use, upgrade is not considered a high priority unless staff accommodation is requested.	Stair #1 & #2.	\$1,500.00 ea.	2			\$3,000.00	
								Cost Summary	\$0.00	\$13,000.00	\$0.00
								Total Cost B.7.0		\$13,000.00	





		Photo			Cost per		Additional	Bud	dget Allowance	: (\$)				
Ref#	Accessibility Issue	Ref.	Recommendation(s)	Location(s)	Unit	# of Units	Comment	P1 Short-Term	P2 Medium-Term	P3 Long-Term				
	ELEVATORS, LIFTS & ES													
General Comme	difficulty with maneuverability due to limite Hall call buttons are suitably mounted at \$1.00.000.	sed on size of building, number of floors (2) and facility occupancy / level of use, elevator appears to be suitable size. Elevator cab is 1759 mm wide by 1306 mm depth. Users of larger mobility aids may have culty with maneuverability due to limited interior floor space dimensions. I call buttons are suitably mounted at 900 mm centre. Push buttons are large size and illuminate when activated. Tactile directional arrows are provided above push buttons. dible "beep" signals are provided for up and down movement / travel and for users with vision loss. One "beep" when arriving at 2nd floor level.												
B.8.1	Key features of elevator are compliant, based on existing elevator model and size. Entrance door clear width is suitable at 915 mm. Control panel buttons are mounted at suitable height, include braille/tactile signage and illuminate when activated. Main floor button is identified with required symbol ("star") for users with vision loss. Entrance door and frame is colour contrasted with adjacent walls, to assist	B49 to B57	Adjust door opening / closing timing when elevator is serviced, as part of routine maintenance. Adjust door closing timing to 5 seconds or more. Provide door jamb signage (both sides of entrance door, both floors). Install handrail on side walls (2). Provide accessible handle on door panel for emergency phone and install suitable information and instructional signage.	Elevator.	\$3,500.00 Cash Allowance	1	Maintenance Required	\$3,500.00						
B.8.2	Elevator Cab: Floor space is limited, especially for users of larger wheeled mobility aids who may not be able to turn around fully and require backing out. No overhead mirror is provided.	B51	Install a flat mirror, mounted between the ceiling and handrail on the wall opposite to the door.	Elevator.	\$1,200.00	1		\$1,200.00						





		Photo Recommendation(s) Locati	Cost per Location(s) Unit #	# -6 11=:4-	Additional	Budget Allowance (\$)				
Ref #	Accessibility Issue	Ref.	Recommendation(s)	Location(s)	Unit	# of Units	Comment	P1 Short-Term	P2 Medium-Term	P3 Long-Term
B.8.3	Circulation / Elevator Lobby: Approach to elevator ranges between 1247 to 1741 mm wide (corridor). Lobby area in front of elevator (main floor) is 2237 mm wide which is suitable, reduced to 1520 mm wide at display case.	B48	Relocate display case and/or provide alternate display case that maximizes available floor space.	Elevator Lobby, Main Floor.	NA	NA	Facility Management Review			
B.8.4	Visual Indicator: No overhead visual cab position indicator signal is provided, beneficial for users with hearing loss to identify location of elevator when hall call button is activated.		Provide visual indicators above entrance door or alternate location to identify cab position.	Main & 2nd floors.	\$1,500.00 ea.	2		\$5,000.00		
B.8.5	General: Interior cab lighting level is low.	B51	As part of maintenance, upgrade lighting level by installing higher intensity bulbs for existing fixtures. Upgrade if required.	Elevator.	NA	NA	Maintenance Required			

Cost Summary	\$9,700.00	\$0.00	\$0.00
Total Cost B.8.0		\$9,700.00	





		Photo			Cost per		Additional	Buc	dget Allowance	: (\$)
Ref#	Accessibility Issue	Ref.	Recommendation(s)	Location(s)	Unit	# of Units	Comment	P1 Short-Term	P2 Medium-Term	P3 Long-Term
B.9.0	Washroom Facilities									
General Comments	which also includes the International Overall, there does not appear to be Separate Men's and Women's multi- which also includes the International A public universal washroom is proving	Symbol of Adams any additional occupancy was Symbol of Added on 2nd fl	ashrooms are provided for <u>public & staff</u> (main floor, accessibility. However, accessibility features are dated and space to provide a separate, universal washroom adjusted ashrooms are provided for <u>staff</u> (2nd floor, Mayor's & Excessibility. However, accessibility features are dated and provided to the Customer Service Department.	and are generally r jacent to existing v Executive Offices A and are generally r	non-compliant. vashrooms on inverse). Washroomon-compliant.	main floor. ms are identifi	ed as accessible th	v		
B.9.1	General: Washrooms (single occupancy) are not accessible. Interior floor space is very limited. Clear width of entrance doors are also too narrow at 645 mm wide (Room #127 & #128)	B82, B83, B84	When renovating spaces in future, consider full washroom upgrades where floor space allows. Existing floor space for staff washrooms is very limited and does not allow for expansion unless extensive renovation occurs. Detailed design and review is required for compliance. Consideration of the provision of a universal washroom for staff use, in an alternate location may be a preferred option, where floor space is available. No cash allowance for upgrades related to these washrooms is recommended at this time.	Washroom, 2nd floor, Staff Lunchroom (1). Washrooms, Main level, Room #127 & #128.	NA \$25,000.00 ea. (Universal Washroom) Cash Allowance	3	Detailed Study Required			





		Photo			Cost per		Additional	Buc	Budget Allowance	e (\$)
Ref #	Accessibility Issue	Ref.	Recommendation(s)	Location(s)	Unit	# of Units	Comment	P1 Short-Term	P2 Medium-Term	P3 Long-Term
B.9.2	Universal Washroom: General Suitable clear door width of 863 mm is provided. No power door operator is provided. Door mounted signage is not accessible. No emergency alarm is provided.	B101 to B106	Short Term: Provide accessible universal washroom identification signage, with braille/tactile features (mounted at latch side of door etc.). Provide power door operator and locking mechanism. Provide emergency alarm with signage. Provide rear grab bar at toilet. Provide accessible automatic hand dryer. Provide L-shaped grab bar on side wall at toilet. Provide toilet seat cover for support. Lower sanitary disposal bin at side of toilet, below grab bar.	Universal Washroom, 2nd floor.	\$5,000.00	Varies	Detailed Study Required	\$5,000.00		
B.9.3	No clear turning circle 1500 mm (minimum) and/or 1700 mm (preferred is provided as part of floor space and clear of all fixtures. Wall at entrance vestibule results in awkward configuration and reduces clear floor space. Lavatory is mounted too close to toilet front edge (745 mm clearance between), preventing transfer at front. Toilet seat height is suitable at 462 mm but no cover is provided. Toilet paper dispenser is not mounted in line with front edge of toilet (centre of dispenser mounted at 422 mm from front edge). No rear grab bar is provided at toilet. Side grab bar is not L-shaped. Horizontal bar is mounted at 901 mm high. Sanitary disposal bin mounted too high at side of toilet. Flip-down grab bar is provided at side of toilet, but it appears flimsy, and it is difficult to use when in down position (requires pull up, then down).	B103, B104, B105	Long Term: Remove wall at entrance vestibule and provide 1700 mm clear turning circle. Reconfiguration of toilet and sink is assumed to provide clear turning circle 1700 mm preferred (1500 mm minimum). Detailed design and review is required to confirm interior layout and floor space dimensions. Additional Notes: - Suitable clear transfer space at side of toilet is provided at 1200 mm Centre of toilet from side wall is mounted at suitable distance of 480 mm, with flush control on transfer side Floorspace adjacent to toilet: 1887 mm wide by 2070 mm depth (between wall at vestibule). Clear space from edge of toilet to wall at vestibule is only1389 mm (diametre) Top of folding grab bar at side if toilet is 902 mm high, with bottom rail at 788 mm.		\$5,000.00	Varies	Detailed Study Required		\$5,000.00	





		Photo			Cost per) Unit # of Units	Additional	Budget Allowance (\$)				
Ref #	Accessibility Issue	Ref.	Recommendation(s)	Location(s)	Unit	# of Units	Comment	P1 Short-Term	P2 Medium-Term	P3 Long-Term	
B.9.4	Lavatory: Mounting location limits maneuverability of mobility aids and transfer at front of toilet (745 mm clear width from front edge of toilet to side of sink). Paper towel dispenser control is not accessible (requires tight grasping / pinching of fingers to use). Mounting height suitable at 1030 mm high.		Relocate lavatory and provide accessible hand dryer (automatic preferred) and/or lever control. Coordinate with interior renovation (wall removal). No additional cash allowance is recommended. Refer to previous. Notes: Top surface is suitably mounted at 844 mm high, with knee space height below suitable at 765 mm (to depth of 366 mm). Lever blade faucet is suitable. Mirror is suitably mounted, with bottom edge at 992 mm high. Soap dispenser suitably mounted at 1136 mm, 380 mm from front edge of lavatory.	Universal Washroom, 2nd floor.	NA	NA	Detailed Study Required				
B.9.5	Entrances: Clear door width, 810 mm minimum (or 860 mm min recommended). Washrooms are identified as accessible through door signage. Clear door width is non-compliant, at only 738 mm. No power door operator is provided. Clear width of entry vestibule corridor into washroom is reduced to 950 mm (measured between wall and partition, Men's). Note: Same conditions are typical for both Men's & Women's.	B111 B112 to B116	Option 1: In lieu of renovating two washrooms to provide accessibility, provide a new universal washroom for staff when interior is renovated over time and/or based on staff request for accommodation. Remove International Symbol of Accessibility signage at existing washrooms. Note: Consider space adjacent to existing Men's washroom.	Men's & Women's, Staff Washrooms, 2nd floor.	\$25,000.00 Cash Allowance	NA	Facility Management Review			\$25,000.00	





		Photo			Cost per		Additional	Buc	lget Allowance	e (\$)
Ref #	Accessibility Issue	Ref.	Recommendation(s)	Location(s)	Unit	# of Units	Comment	P1 Short-Term	P2 Medium-Term	P3 Long-Term
B.9.6	Accessible stalls: Entrance door is suitable clear width at 872 mm but does not fully self-close. No clear turning circle of 1500 mm (minimum) is provided inside. Generally, no accessible design features were identified and/or they are non-compliant (e.g., intended accessible stall features). Toilet flush control is not on transfer side (Men's). Grab Bars are non-compliant where provided (e.g., grasping dimension, angled mounting at side & length). Additional Notes:		Alternatively, each washroom would need full upgrade to provide compliant accessibility features, including: - entrance with power door operator - lavatory - stalls (increase interior floor space to provide turning circle and transfer space at side) - amenities (e.g., lavatory & amenities, grab bars, mirrors, door hardware, emergency alarms, auto hand dryers etc.). Detailed design and review is required. No cash allowance for upgrades related to these washrooms is recommended at this time.	Accessible Staff Washrooms, 2nd floor.	NA	1 NA	Detailed Study Required			
	amenities: (Men's sampled) - Lavatories are mounted too close, side space below). Lower edge of mirror is motor stall is 1525 mm wide by 1481 mm depiration. Toilet is mounted too high at 500 mm.	Same conditions are typical for both Men's & Women's, including the following sampled features / amenities: (Men's sampled) - Lavatories are mounted too close, side by side and top surface is too high at 854 mm (781 mm kne space below). Lower edge of mirror is mounted too high at 1142 mm. - Stall is 1525 mm wide by 1481 mm depth. Clear width of 1324 mm is suitable, for approach to stall.								
B.9.8	Accessible route / corridor: Limited clear width of 1334 mm is provided along corridor to washroom entrances which makes maneuverability difficult when trying to enter washrooms, especially for users of larger wheeled mobility aids.	B85	No upgrade required. Refer to following recommendations in this section related to these washrooms.	Men's & Women's Accessible WR (Main floor).	NA	NA	Facility Management Review			





- 4"		Accessibility Issue	Recommendation(s) Location(s)		Cost per		Additional	Buc	get Allowance	: (\$)
Ref #	Accessibility Issue	Ref.	Recommendation(s)	Location(s)	Unit	# of Units	Comment	P1 Short-Term	P2 Medium-Term	P3 Long-Term
B.9.9	· · · · · · · · · · · · · · · · · · ·	B100	Remove door signage identifying washrooms as accessible. Washrooms to be designated as regular washrooms. Provide informational and directional signage to guide users to Universal Washroom, 2nd floor. Refer to B.9.10.	Men's & Women's Accessible WR (Main floor).	\$1,500.00	Varies (signage design & dev.)		\$1,500.00		
B.9.10			Based on existing conditions overall, in lieu of extensive renovations for two (2) washrooms, provide a separate universal washroom for public / staff use. (Note: Room adjacent to Archives may be a possible location).	Main Floor. (TBD)					\$25,000.00	





		Photo			Cost per		Additional	Buc	lget Allowance	ice (\$)	
Ref#	Accessibility Issue	Ref.	Recommendation(s)	Location(s)	Unit	# of Units	Comment	P1 Short-Term	P2 Medium-Term	P3 Long-Term	
B.9.11	Accessible stalls: 870 mm clear width of door is suitable. However, stall doors swing in which restricts maneuverability inside and self-closing requires adjustment (Women's). Overall, stalls are not consistently designed in both washrooms. No clear turning circle of 1500 mm (minimum) is provided inside. Transfer space beside toilet is non-compliant in Men's at 780 mm clear width, suitable in Women's at 908 mm wide. Lever flush handle is not on transfer side and toilet seat is too high at 491 mm (Men's) Note: Stall dimensions: 2866 mm length by 1418 mm depth (Men's); 1589 mm wide by 1683 mm depth (Women's). 1500 by 1500 mm clear floor area is not provided in front of stalls for maneuverability / approach adjacent to stall entrances.		Refer to B.9.9 and B.9.10 Short Term: Remove washroom identification signage on doors and ensure washrooms are not identified as accessible. Washrooms generally require a full redesign. All details and features to be validated as part of detailed design and review. Note: Other stall door features are typically not accessible (e.g., door is not self-closing, locking hardware etc.). Coat hooks typically mounted too high at 1594 mm (Men's sampled). Partitions also appear to be dated and in general disrepair. Angled grab bars at side of toilet and are grab bar grasping dimension (e.g., narrow) are non-compliant (both washrooms).	Men's & Women's Accessible WR (Main floor).							
B.9.12	Lavatory: Top surface mounted too high at 871 mm and lower edge of mirror too high. Limited clear width between partitions for approach at 837 mm (Men's, sampled). Knob faucet control is not accessible. No pipe protection below (both washrooms). Soap dispenser too high or requires long reach. Paper towel dispenser controls require twisting of wrist and mounted too high at 1412 mm (Men's).		Refer to B.9.9 and B.9.10 No upgrade required. Refer to other recommendations in this section for these washrooms.	Men's & Women's Accessible WR (Main floor).							





		Photo Recommendation(s)	Location(s)	Cost per		s Additional	Bud	iget Allowance	e (\$)	
Ref#	Accessibility Issue	Ref.	Recommendation(s)	Location(s)	Unit	# of Units	Comment	P1 Short-Term	P2 Medium-Term	P3 Long-Term
B.9.13	Lighting: Interior light switches are mounted too high at 1250 mm (Women's). Automati occupancy sensor is provided in Men's		No upgrade required. Refer to other	Men's & Women's Accessible WR (Main floor).	NA	NA				
B.9.14	Urinal: A lowered, floor mounted urinal is provided. Flush control is too high.	B90	Refer to B.9.9 and B.9.10 No upgrade required. Refer to other recommendations in this section for these washrooms. Note: Only one (1) is provided. No upgrade required unless more than one (1) urinal, if retrofitting washroom was under consideration.	Men's Accessible WR (Main floor).	NA	NA	Cash Allowance Recommended			
B.9.15	Urinal: No lowered, accessible urinal is provided. A step is provided in front of urinal.	B110	Note: Only one (1) is provided. No upgrade required	Men's Accessible Staff Washroom, 2nd floor.	NA	NA	Cash Allowance Recommended			
							Cost Summary	\$6,500.00	\$30,000.00	\$25,000.00
							Total Cost B.9.0		\$61,500.00	











Approach to accessible entrance (south side).

Exterior accessible door is marked with
International Symbol of Accessibility, but
interior doors are not.



Accessible entrance (south side): Power door operator control (exterior) is too small and difficult to locate. Door hardware is not accessible.



Accessible entrance (south side): Floor space is limited for interior vestibule, including space between two doors in series.



Clearance between doors is non-compliant and very limited. Use of PDO control for exterior door is obstructed by door swing.



Accessible entrance (south side): Power door operator control (interior) is too small and difficult to locate.



Clearance between doors is non-compliant and very limited. Use of PDO control for exterior door is obstructed by other door swinging towards control.







Accessible entrance (south side): Power door operator control (interior) is too small and difficult to locate.



View of interior lobby, accessible entrance (south side). Area is well maintained.

B8



View of interior lobby (South entrance, main floor). Generally, seating provided is not accessible. Floor space is well maintained.



View of interior lobby (South entrance, main floor). Generally, seating provided is not accessible



South entrance, main floor: Chair obstructs clear width of accessible route and corridor to elevator.



West entrance is not accessible for users of mobility aids due to stair access only.







Main entrance (west side): Door hardware is not accessible for users with limited manual dexterity. Signage is dated (Refer to Section C of this report).



Main entrance (west side): Door hardware is not accessible for users with limited manual dexterity.



Main entrance (west side): Temporary signage is posted and does not include accessibility features. Information was difficult to read due to glare at time of audit.



Main entrance (west side): Entrance is not accessible due to stair access only.



Main entrance (west side): Entrance is not accessible due to stair access only.



Main entrance (west side): Temporary signage is posted to advise that floors are "slippery".







Main entrance (west side): The same information is not provided at accessible entrance or at an adjacent accessible location.



2nd floor, Building Enforcement / Municipal Inspections Department.



2nd floor, elevator: No elevator identification signage with pictogram is provided. Elevator entry and framing is colour contrasted for visibility. No overhead elevator cab position (visual indicator) is provided.

B21

B24



2nd floor, entrance lobby: Line up guides do not have cane detectable lower edge which may result in bumping / tripping hazard for users with a vision loss.



2nd floor, Customer Service Counter. A lowered, accessible counter is provided adjacent to stand-up counter but may be difficult to identify.



2nd floor, entrance lobby and display area.



B22





B25

Main Floor, Customer Service Desk: Accessible counter & seating position may not be identifiable from a distance due to lack of overhead identification signage.



B28

Main Floor, Customer Service desk: Public Side. Entrance clear door width is suitable.



2nd floor, Mayor's and Executive Offices
Counter. Floor space is well maintained.
Entrance clear width is suitable.



2nd Floor, Waiting Area: Clear space for mobilities aids is provided on one side of furniture. Furniture is not accessible with seat

and table surfaces too low.




Main Floor, Customer Service Desk: Public Side. No signage identifying availability of assistive listening device for users with hearing loss identified.



Doors & Doorways: Clear door width is suitable for existing condition. Lever door hardware is accessible.







Council Chamber, Entrance to Mayor's Executive Offices (2nd floor): Clear door width is suitable for existing condition. Lever door hardware is accessible.



2nd floor, interior circulation, Mayor's & Executive Offices: View of corridor.



2nd floor, Mayor's & Executive Offices, interior circulation: Generally, suitable clear width provided along central corridors. Base of fire extinguisher is not cane detectable for users with vision loss and extinguisher is a bumping hazard.



2nd floor, interior circulation, Mayor's & Executive Offices: View of corridor. Some glare (a problem for users with vision loss) appears to be reflected off vinyl floor surfaces but is generally minor.



2nd floor, interior circulation, Mayor's & Executive Offices: View of corridor. Some glare (a problem for users with vision loss) appears to be reflected off vinyl floor surfaces but is generally minor.



2nd floor (south west side): Corridor is well maintained.

B36



B34





B37

2nd floor: Approach to work area (partitioned).



B38

2nd floor, work area: View of typical corridor.



B39

2nd floor corridor (south west side): Clear width is provided but is more limited in some areas. One side of corridor is partitioning which could potentially be adjusted.



B40

2nd floor, approach to Staff Kitchen and Lunchroom: Corridor is well maintained.



B41

2nd floor corridor (typical). Corridor is well maintained. Clear width is suitable.



B42

2nd floor corridor: Corridor is well maintained.
Clear width is suitable.








2nd floor corridor (south side): Clear width and circulation is obstructed by temporary storage of items.




2nd floor corridor (south side): Clear width and circulation is obstructed by temporary storage of items.



Main Floor, corridor to elevator: Overhead signage is difficult to identify from a distance.



Main Floor, corridor to elevator: Overhead signage is difficult to identify from a distance.



Main Floor, corridor to elevator: Configuration is awkward, however, suitable clearances are maintained.



Main Floor, elevator lobby: Suitable clear floor space is provided. Additional space is available if items not stored here and if display cabinet is moved.







B49
Elevator lobby, main floor. Entrance door and frame is colour contrasted with adjacent walls.

No overhead elevator cab position (visual indicator) is provided.



Typical elevator hall call button. Arrow is raised and button illuminates when activated.



Elevator: View of interior cab floor space.
Handrail is provided on one side only.



B52
Elevator: LED visual indicator (floor level).



Elevator: Cab control panel. Tactile and braille features provided.



Elevator (Main floor): No door jamb signage is provided.







Elevator cab, emergency phone: Cabinet door handle is not accessible.



B56 Elevator cab, emergency phone: Temporary & hand-written instructions are not accessible for all users.



No overhead elevator cab position (visual indicator) is provided.

B57



B58 Entrance, main floor (adj. to corridor to elevator lobby): Knob door hardware is not accessible. Lower edge of glazing is mounted too high.



Main floor, corridor (adj. to Office #118): Fire extinguisher projects from wall and is a potential bumping hazard.



Main floor, corridor (adj. to Office #118):
Suitable clear width is provided.







Main floor (north side): View of corridor adjacent to Office #118. Clear width is suitable and floor surface and clearances are well maintained.



Main floor, Entrance #106 to PW / Community Services / HR: Door clear width is suitable for existing condition. Knob door hardware is not accessible.



Main floor, Entrance #121A to IT/Systems:
Door clear width is suitable for existing
condition. Knob door hardware is not
accessible. Security control is suitably
mounted.



Main floor, Entrance to Human Resources (Room #129): Suitable clear width is provided, however knob door hardware is not accessible.



Exit door, main floor (north west side): Door is recessed and approach to clear wall space at latch side of door is obstructed due to radiator.



Main floor, Human Resources: Circulation is generally suitable for users of mobility aids and floor space is well maintained.







Main floor, Human Resources: Circulation is generally suitable for users of mobility aids and floor space is well maintained.



Main floor corridor (east side, adjacent to HR):
Clear width is provided, however, it is limited.



Main floor, Public Works reception: No lowered counter is provided.



Main floor, Community Services reception area (south east side): No lowered counter is provided.



B71 Corridor, main floor (south side): Suitable clearance is provided and corridor is well maintained. Dispensers are typically mounted too high.



Corridor, main floor (south side): Suitable clearance is provided and corridor is well maintained.

B72







Main floor, corridor adjacent to Staff Kitchen.
Equipment projects into clear width of accessible route.



B74 Main Floor, entrance to Public Works /
Community Services (Staff only): Knob door
hardware is not accessible and lower edge of
glazing is mounted too high.



55 Entrance to Stair #1 (interior door, northeast side): Clear door width is suitable for existing condition. Bottom edge of door glazing is mounted too high. Required clear wall space at latch side of door is not provided. (Note: Level access to exterior is not provided at this exit stair due to high transition)



Stair #1 (northeast side): Clear door width is suitable. Door glazing is mounted too high (bottom edge).



Stair #1 (northeast side): No handrail extensions are provided at bottom landings.

Exit door has one step to exterior walkway (not shown).



Stair #1 (northeast side): Stair treads do not have colour contrasted nosings.

B78







B79 Stair #1 (northeast side): No handrail extensions are provided at bottom landings. No colour contrasted nosings on stair treads.



Stair #1 (northeast side, 2nd floor): No TWSI is provided at top landings.



Stair #1 (northeast side, 2nd floor): Stair treads do not have colour contrasted nosings. No handrail extensions are provided.



Staff washroom, 2nd floor (unisex): No accessibility features identified. Interior floor space is very limited.



Staff washroom, main floor (unisex): No accessibility features identified. Interior floor space is very limited.



Staff washroom, main floor (unisex): No accessibility features identified. Interior floor space is very limited.







Men's & Women's washrooms, main floor:
Approach, off of public corridor adjacent to
main accessible entrance of facility.



Men's Accessible Washroom, main floor: Identified as accessible through door signage but is non-compliant.



Men's Accessible Washroom, main floor: Identified as accessible through door signage. Clear door width and interior features are typically non-compliant.



Men's Accessible Washroom, main floor: Interior features are non-compliant. Limited interior floor space.



Men's Accessible Washroom, main floor: Interior features are non-compliant.



Men's Accessible Washroom, main floor: A lowered, floor mounted urinal is provided, however, flush control is mounted too high.

B90







Men's Accessible Washroom, main floor: Interior features are non-compliant. Limited interior floor space.



Women's Accessible Washroom, main floor: Identified as accessible through door signage but is non-compliant.



Men's Accessible Washroom, main floor: Interior features are non-compliant.



Women's Accessible Washroom, main floor: Entrance clear door width is non-compliant.



Men's Accessible Washroom, main floor:
Interior features are non-compliant. Occupancy
light sensor is provided. Clear wall space at
latch side of door for approach to & use of door
hardware is not provided.



Women's Accessible Washroom, main floor: Interior features are non-compliant.







Women's Accessible Washroom, main floor:
Light switch is mounted too high.



B100 Women's Accessible Washroom, main floor: Interior features / floor space are noncompliant, including accessible stall dimensions.



Women's Accessible Washroom, main floor: Interior features are non-compliant. Limited clear floor space in front of entry to accessible stall. Accessible stall dimensions are limited.



B101 2nd Floor, Universal Washroom: Door mounted signage is not accessible. Clear door width is suitable, however, no power door operator is provided.



Women's Accessible Washroom, main floor: Interior features are non-compliant.



2 2nd Floor, Universal Washroom: Entrance vestibule is too narrow (clear width), especially for larger wheeled mobility aids.







2nd Floor, Universal Washroom: Limited clear floor space due to wall at entrance vestibule.

Lavatory is mounted in close proximity to toilet, for transfers at front of toilet.



B106

2nd Floor, Universal Washroom (Public):
Lavatory features are generally suitable. Paper
towel dispenser requires tight grasping or
pinching of fingers to use.



2nd Floor, Universal Washroom: No clear turning circle due to wall at entrance vestibule.



2nd Floor, Men's Accessible Washroom (Staff): Washroom is identified as accessible, however, features are typically non-compliant including accessible stall dimensions.



2nd Floor, Universal Washroom: Toilet paper dispenser is mounted too far from front edge of toilet. Sanitary dispenser is mounted too high on side wall. Flip-down grab bar requires adjustment.



B108

2nd Floor, Men's Accessible Washroom (Staff): Clear door width is non-compliant. Awkward configuration at entrance due to privacy partitioning.







2nd Floor, Men's Accessible Washroom (Staff): Lavatory configuration and mounting is non-compliant.



2nd Floor, Men's Accessible Washroom (Staff): Urinal is not accessible due to step.



2nd Floor, Men's Accessible Washroom
(Staff): Limited clear floor space in front of
entry to accessible stall. Accessible stall
dimensions are limited.



2nd Floor, Men's Accessible Washroom (Staff): Limited clear floor space in front of entry to accessible stall. Accessible stall dimensions are limited.



2nd Floor, Women's Accessible Washroom (Staff): Clear door width is non-compliant.
Awkward configuration at entrance due to privacy partitioning.



2nd Floor, Women's Accessible Washroom (Staff): Lavatory configuration and mounting is non-compliant.







B115

2nd Floor, Women's Accessible Washroom (Staff): Limited clear floor space in front of entry to accessible stall. Accessible stall dimensions are limited.



B116
2nd Floor, Women's Accessible Washroom
(Staff): Interior features / floor space are noncompliant, including accessible stall
dimensions and grab bars.





SECTION C: Building Systems, Controls & Communications





C.1.0 GENERAL COMMENTS

Building Systems, Controls and Communications:

Key elements reviewed in this section include: Exterior and interior lighting, interior signage & wayfinding, emergency systems and public amenities.

The following summary observations were made at the time of the audit:

- (a) Typically, interior lighting and fire alarm pull controls are mounted too high.
- (b) Generally, interior signage and wayfinding system is dated, with limited and/or no accessible design features integrated.
- (c) No visual alarms for users with hearing loss were identified.
- (d) No accessible public amenities are typically provided at this location.







		Photo	Photo Recommendation(s) Locat	Cost per Location(s) Unit	Cost per		Additional	Budget Allowance (\$)			
Ref#	Accessibility Issue	Ref.	Recommendation(s)	Location(s)	Unit	# of Units	Comment	P1 Short-Term	P2 Medium-Term	P3 Long-Term	
С	:.2.0 Exterior Lighting										
C.2.1	Lighting Levels: Night time light levels were not reviewed as part of the scope of this project. To be validated by Facility Manager.		A formal review of exterior lighting conditions to be conducted by Facility Manager during night-time conditions.	Throughout exterior.	\$350.00 Cash Allowance (External Study)	1	Facility Management Review	\$350.00			
							Cost Summary	\$350.00	\$0.00	\$0.00	
							Total Cost C.2.0		\$350.00		





		Photo			Cost per		Additional	Bud	lget Allowance	∍ (\$)
Ref#	Accessibility Issue	Ref.	Recommendation(s)	Location(s)	Unit	# of Units	Comment	P1 Short-Term	P2 Medium-Term	P3 Long-Term
С	:3.0 INTERIOR LIGHTING									
C.3.1	General: Lighting levels appeared to be suitable where they were observable at time of audit. Some areas were not illuminated at time of audit but suitable fixtures and task lighting options appeared to be in place.		No upgrades identified. Interior lighting conditions to be validated by Facility Manager (if required).	Various locations, throughout interior.	NA	NA	Facility Management Review			
C.3.2	Lighting controls: Mounting height at 1200 mm MAX. Push button type of switch was identified and is mounted too high at 1317 mm (centre). Light switch is mounted too high in Council Chamber, at 1260 mm (centre),	C3	When interior areas are retrofitted in future and/or based on staff requests for accommodation (e.g., office areas), lower light switches between 900 - 1000 mm and upgrade to "rocker" style switches during future interior upgrades (and not to exceed 1200 mm high from floor). Provide occupancy sensor controls where suitable. Prioritize lowering where switches are independently controlled by public or staff and where they are located along accessible routes. Patch and repair surfaces as required. No cash allowance is identified at this time.	Various locations, throughout interior. Main floor (corridor to elevator) and 2nd floor corridor (sampled). Council Chamber (sampled). Room 222.	\$1,500.00	Varies	Facility Management Review			
							Cost Summary	\$0.00	\$0.00	\$0.00
							Total Cost C.3.0		\$0.00	





		Photo			Cost per		Additional	Buc	lget Allowance	: (\$)
Ref#	Accessibility Issue	Ref.	Recommendation(s)	Location(s)	Unit	# of Units	Comment	P1 Short-Term	P2 Medium-Term	P3 Long-Term
C.4.0	Interior Signage & W	/ AYFII	NDING							
General Comments	Refer to Section B.4.0 for recommendati	ion related	d to elevator identification signage (Main floor).							
C.4.1	accessibility features provided. No accessible room identification signage was identified. Some room identification/directional signage is too	C4, C7, C12, C13, C14, C15, C16,	Conduct a detailed and coordinated signage & wayfinding study for all facilities, City-wide, based on accessibility audit findings for the portfolio as a whole. Implement interior signage upgrades according to requirements of current Accessibility Design Guidelines/standards & best practices. City should develop formalized Guidelines and strategies (e.g., use of pictograms, colour contrast, print size etc.). Detailed Study and Review is required prior to implementation to ensure consistency. Upgrades should be prioritized for higher use public areas and amenities (e.g., washrooms, offices, meeting rooms etc.). Existing signage system can be upgraded over the long term as areas of the facility are renovated. A preliminary Cash Allowance of \$10,000.00 is recommended for a study. No cash allowance specific to signage implementation is recommended at this time.		\$10,000.00	NA	Detailed Study Required		\$10,000.00	





		Photo	Recommendation(s) Locat		Cost per		Additional	Bud	get Allowance	e (\$)
Ref#	Accessibility Issue	Ref.	Recommendation(s)	Location(s)	Unit	# of Units	Comment	P1 Short-Term	P2 Medium-Term	P3 Long-Term
C.4.2	Departmental identification signage: Where newer departmental identification signage is provided (e.g., mounted overhead), colour contrast of printed text is limited at some locations (e.g., compared to background surface).	C16, C17	Refer to previous recommendation. A coordinated upgrade is recommended. Additional identification / directional signage could be provided, to supplement existing overhead / wall mounted signage.	2nd floor, entrance lobby, Customer Service (sampled).	NA	NA	Facility Management Review			
C.4.3	Room identification signage: No accessible design features identified (e.g., braille / tactile). Typical signage is dated, has small print, inconsistent use of colour contrast and mounted too high.		Refer to previous recommendation. A coordinated upgrade is recommended. At this time, since area is secured, staff would be required to guide users to this location.	Boardroom #213, (sampled).	NA	NA	Facility Management Review			
							Cost Summary	\$0.00	\$10,000.00	\$0.00
							Total Cost C.4.0		\$10,000.00	_





			Photo			Cost per		Additional	Buc	dget Allowance	: (\$)
Ref #		Accessibility Issue	Ref.	Recommendation(s)	Location(s)	Unit	# of Units	Comment	P1 Short-Term	P2 Medium-Term	P3 Long-Term
C	0.5.0	EMERGENCY SYSTEMS	- Fir	E & LIFE SAFETY ISSUES							
Genera Comm		An audible fire alarm system was identifi	ed for this	facility, with fire pull stations provided at key locations	S.						
C.5.1			C11	Lower fire alarm pull station controls that are provided along accessible routes, as interior upgrades are implemented over time. Patch and repair previous mounting locations. No Cash Allowance is identified at this time.	Staff Entrance, Municipal Enforcement, 2nd floor, Exit Stair, Main floor (sampled). Exit door, Main floor corridor (north west side). Various locations, throughout interior.	\$1,500.00 ea.	Varies	Facility Management Review			
C.5.2		Visual alarms: None provided for users who are Deaf.		Integrate and coordinate installation of visual alarm strobes to accommodate users who are deaf (assumed existing system can be adapted). Placement of visual alarms to be determined based on detailed review of current alarm system. To be validated by Facility Manager if existing system can be upgraded. Prioritize for high use locations such as Council Chambers, Public meeting rooms and universal washroom (2nd floor).	Throughout interior.	NA	NA	Detailed Study Required			





		Photo			Cost per		Additional	Bud	get Allowance	e (\$)
Ref#	Accessibility Issue	Ref.	Recommendation(s)	Location(s)	Unit	# of Units	Comment	P1 Short-Term	P2 Medium-Term	P3 Long-Term
C.5.3	Evacuation procedures: None formally identified during audit for users with disabilities. Fire & Life Safety: No posted plan was identified, specifically referencing accessibility. Plans appear to be strategically posted.	C9	City and Facility Manager to validate formal emergency evacuation policies, procedures and practices at this location, including means of egress for users of mobility aids and people with varying disabilities. This includes addressing evacuation from areas where there is no direct exit to grade and posting of information for Visitor's to the building and Staff, as required. Review feasibility of providing Areas of Refuge and / or provision of evacuation chairs on each floor. Provide Staff Training and Awareness as required, over both the short and long terms. Note: Coordinate training with development of internal policies and related procedures. Coordinate and Consult with City Fire Department / personnel.	Throughout interior.	NA	NA	Policy / Practice / Procedure Review			
C.5.4	Exit Doors (Ground Level): Clear door width, 810 mm minimum (or 860 mm min recommended). Clear width is suitable at 840 mm wide for an existing condition. Doors to exterior have high transition (e.g., one step). Interior Door (Stair #1): Lower edge of glazing is too high for users of mobility aids, above 900 mm from floor. Note: No staff using mobility aids were identified by the City at time of audit.		Refer to previous recommendation. No cash allowance is recommended at this time. Coordinate with broader evacuation plan / strategies proposed for this location. During short term, provide yellow painted nosings on steps. Establish Door Upgrade Program based on priority (e.g., clear width / hardware/ vision panels / power door operator provisions). Coordinate with upgrading of exterior route(s) at exit doors to provide level or ramped access for users of wheeled mobility aids. If upgrading areas and stairwells in future, provide increased clear door width of 860 mm (minimum).	North west side & South east side.	\$10- \$15,000.00 per exit upgrade (+/-) Cash Allowance		Facility Management Review			





		Photo Recommendation(s) Location		Cost per		Additional	Buc	lget Allowance	(\$)	
Ref#	Accessibility Issue		Recommendation(s)	Location(s)	Unit	# of Units	Comment	P1 Short-Term	P2 Medium-Term	P3 Long-Term
C.5.5	Automated external defibrillator (AED) cabinet: Some safety equipment is not mounted at an accessible height and location. Projection from wall is a potential bumping hazard for users with a vision loss.	C10	, , , , , ,	2nd floor (elevator lobby area).	NA	NA	Maintenance Required			
C.5.6	Fire Extinguishers: (wall-mounted) Fire extinguisher projects 255 mm and base is not cane detectable at 1219 mm high, resulting in a potential bumping hazard(s) for users with vision loss.		Relocate fire extinguishers (e.g., lower base to 680 mm height) and/or provide wing-walls for cane detection and to prevent potential bumping hazards. Alternatively, upgrade to newer models that do not project when replacement is required over time. Prioritize for highest use accessible routes. Refer to OVAL product specifications: http://ovalfireproducts.com/ada_requirements_for_fire_extinguisher_installation/	Throughout interior.	NA	NA	Facility Management Review			
							Cost Summary	\$0.00	\$0.00	\$0.00
							Total Cost C.5.0		\$0.00	





		Photo Recommendation(s) Loca		Cost per Unit		Additional Comment	Budget Allowance (\$)			
Ref#	Accessibility Issue	Ref.	Recommendation(s)	Location(s)	Unit	# of Units		P1 Short-Term	P2 Medium-Term	P3 Long-Term
C.	.6.0 PUBLIC AMENITIES - PU	JBLIC 7	TELEPHONES, DRINKING FOUNT	AINS, ETC.						
General Comme	8	ior.								
							Cost Summary	\$0.00	\$0.00	\$0.00
							Total Cost C.6.0		\$0.00	

С	C.7.0 CARD ACCESS SYSTEMS AND BUILDING SECURITY SYSTEMS										
C.7.1	Security Digital Key-Pads: Push-button and proximity swipe security controls are mounted at 1046 mm (centre) and are suitable.	C6	No upgrades required.	2nd floor, Staff Entrance, Municipal Enforcement (sampled).	NA	NA					
							Cost Summary	\$0.00	\$0.00	\$0.00	
							Total Cost C.7.0		\$0.00		












Main floor (Public Works): Overhead, **C1** departmental identification signage. Some signage text is suitable, with large text and strong colour contrast.



Dated room identification signage, typical office, main floor, Community Services. Generally no accessibility features.



C3 Light switches (typical), 2nd floor corridor (sampled). Not mounted at accessible height.



Main floor (Community Services): Overhead, directional signage. Some signage has small print.



Fire extinguisher cabinet projects from wall, with no cane detection feature at base for users with vision loss.



Fire pull stations are typically mounted too high. Security sensor / reader controls are mounted at accessible height.



C4





Main floor, exit (north west side): Approach to fire pull is obstructed due to radiator. Signage is dated & text has limited colour contrast compared to background. Signage background has limited colour contrast compared to mounting surface.



2nd floor corridor: Fire extinguishers project from wall and are a potential bumping hazard with base not mounted at cane detectable height.



AED Cabinet: Bottom edge is not cane detectable for users with a vision loss, therefore projection from wall is a potential bumping hazard.



Exit, main floor (south east side): Typical fire pull stations are mounted too high.



2nd floor evacuation plan: No information related to accessible evacuation routes or information.




Boardroom #213: Room identification signage does not have any accessibility features and is mounted too high.







Main floor: Overhead directional signage for elevator is difficult to read from a distance. International symbol / pictograph for elevator is not used.



2nd floor: Overhead departmental identification signage text has limited colour contrast compared with background and may be difficult to read from a distance for some users.



Exterior signage is dated, with inconsistent design and features.



2nd floor: Overhead departmental identification signage text has limited colour contrast compared with background and may be difficult to read from a distance for some users.



No overhead elevator identification signage is provided (with pictograph).

C15





SECTION D: Special Facilities, Spaces & Environments





D.1.0 GENERAL COMMENTS

Special Facilities, Spaces and Environments:

This section reviews accessibility features related to:

- 1. Council Chambers;
- 2. Meeting Rooms & Assembly Areas;
- 2. Staff Offices; and
- 3. Kitchens.

Additionally, since they are located on City Hall Grounds, the **Somba K'e Service Building** and the **Fireweed Studio** are also reviewed in this section. For some upgrades, a detailed review and design is required and costing would require additional feasibility studies and/or analysis. No cash allowance is identified for some recommended upgrades as identified in this report.

The following summary observations were made at the time of the audit:

- (a) The Records Storage Area (Main Level, adjacent to entrance) was locked at time of audit and was not reviewed.
- (b) The main public entrance to the Council Chamber consists of automatic sliding doors with ample clear width provided. No problems were identified. Sliding doors were turned off.
- (c) The Boardroom / Training Room, main floor, was occupied at time of audit and not reviewed. When auditor returned later to review space, glazed entrance doors were locked. Refer to Photo D24.
- (d) Typically, floor space and furniture in office areas and meeting rooms throughout the facility appears to be flexible for some accommodations to be made.
- (e) The Somba K'e Service Building washrooms were not identified as accessible through identification signage mounted on doors. Some accessibility features were identified for washrooms, however, some significant non-compliance issues were identified, including lack of transfer space at side of toilets.
- (f) As a designated heritage structure, Fireweed Studios generally has limited options for physical accessibility upgrades, with the exception of the main entrance which may be suitable for a retrofit. Additionally, enhancements to exterior signage can enhance accessibility. Staff volunteers can also provide accommodations based upon request, as well as providing information in alternate formats if requested.











		Photo Recommendation(s) Location		Cost per			Bud	dget Allowance	e (\$)	
Ref#	Accessibility Issue	Photo Ref.	Recommendation(s)	Location(s)	Unit	# of Units	Additional Comment	P1 Short-Term	P2 Medium-Term	P3 Long-Term
D.2.0	ASSEMBLY AREAS, ACTIV	VITY RO	OOMS & MEETING ROOMS							
General Comments	time of the audit and were in a fully o	pen position rs to Mayor's	r consists of automatic sliding doors with ample clear consists of automatic sliding doors with a consist of	, "Doors & Doorwa	ays".			Ū	loors were turne	d off at the
D.2.1	Entrance: Entrance door clear width appears to be suitable (visual inspection only). D-pull hardware is accessible. No power door operator is provided.	D24	Provide power door operator. Provide International Symbol of Accessibility decal to identify accessible door. Note: Room appeared to be a high priority, and assumed to have a high level of use by both staff and public. It is also in close proximity to accessible entrance. Interior floor space appears to be flexible for small or larger meetings, with furniture to accommodate accessibility needs (based on a visual review).	Main floor, Boardroom / Training Room.	\$3,500.00	1		\$3,500.00		
D.2.2	Entrance: Entrance door clear width is suitable at 860 mm. Knob door hardware is not accessible.	D25, D26, D27, D28	Provide lever door hardware. This room is considered a higher priority since staff can also use the space for meeting with visitors / public.	Meeting Room #116 (Main floor).	\$500.00	1		\$500.00		





					Cost per			Bud	lget Allowance	e (\$)
Ref#	Accessibility Issue	Photo Ref.	Recommendation(s)	Location(s)	Unit	# of Units	Additional Comment	P1 Short-Term	P2 Medium-Term	P3 Long-Term
D.2.3	Entrance & Circulation: Boardroom Entrance door clear width is too narrow at 752 mm (e.g., older style wooden door). Knob door hardware is not accessible. This room is considered a higher priority based on its size and public / staff level of use, as well as proximity to Mayor's / Executive Offices, in order to provide accommodations for users that may not be able to enter private offices.	D18, 19	Provide increased clear width at entrance, with accessible door hardware, when space is upgraded in future or prioritize based on requested staff / public accommodations, including power door operator provisions. Costing includes removal of existing door and frame, widening of door opening, provision of new door frame, new power door operator/signage, remedial work to walls (drywall & painting). Long Term Planning: Establish a "Door Upgrade Program" based on prioritization of doorways (e.g., clear width / hardware/ vision panels / power door operator provision).	Boardroom #213.	\$10,000.00 Cash Allowance	(set: door widening & power door operator / door hardware etc.)	Facility Management Review		\$10,000.00	
D.2.4	Furniture & Circulation: Typically, floor space and furniture in meeting rooms appears to be flexible for some accommodations to be made. Chairs are adjustable. Table is suitable, with top surface at 760 mm high, with 720 mm high knee space provided below (ample clear width under table is also provided for mobility aids). Suitable clear aisle space is provided, typically between 1056 to 1481 mm clear width around table. Clear width is reduced to only 977 mm at one end of table where boxes are stored.	D26	Relocate boxes in order to provide clear floor space and clear width for circulation around all sides of table.	Meeting Room #116 (Main floor).	NA	NA	Maintenance Required			





					Cost per	# of Units	Additional Comment	Buc	lget Allowance	⊖ (\$)
Ref#	Accessibility Issue	Photo Ref.	Recommendation(s) L	Location(s)	Unit			P1 Short-Term	P2 Medium-Term	P3 Long-Term
D.2.5	Furniture & Circulation: Table Suitable knee space of 708 mm high with ample width/depth is provided. Top surface at 747 mm is suitable. Chairs are adjustable. Accessible seating positions can be accommodated at end or side of table if furniture is adjusted. Typical aisle clear width 900 to 2200 mm when not obstructed. Some aisle space clearances around table are obstructed due to storage of chairs and/or furniture placement.		Relocate stored furniture and equipment that reduces clear width of aisles around table and / or City to provide staff / visitor accommodations based upon request. When furniture is upgraded in future, provide at least one accessible counter surface (e.g., for food / drinks etc.). Note: Whiteboard bottom edge is lowered and can accommodate users from a seated position. Typical counter/cupboard allows side approach and reach for users of mobility aids. No accessible surface or knee space is provided below. Top surface is 928 mm high (e.g., standing height).	Boardroom #213.			Maintenance Required			
D.2.6	Public Speaker's Podium / Lectern: Appears to be flexible (portable / moveable). Designed for standing height only, with top surface at 1099 mm. No knee space is provided below due to shelving. No accessible option identified. Ample clear floor space is provided adjacent to accommodate users of mobility aids (1500+ mm clear aisle width for approach).	D13	Provide an accessible speaker's podium (e.g., height adjustable, with automatic controls and suitable operating controls). Coordinate provision of accessible microphone (e.g., adjustable) and related technology. To be reviewed with requirements for Assistive Listening Devices (ALD's) identified in this section.	Council Chambers.	\$5,000.00 Cash Allowance		Facility Management Review	\$5,000.00		





					Cost per			Bud	get Allowance	e (\$)
Ref#	Accessibility Issue	Photo Ref.	Recommendation(s)	Location(s)	Unit	# of Units	Additional Comment	P1 Short-Term	P2 Medium-Term	P3 Long-Term
D.2.7	Mayor / Councilor Seating Positions: (Upper Level) Located on a raised platform with no accessible route due to step access only. Colour contrasted nosings are provided on steps, however it is limited. Suitable clear width for approach to seating positions is provided, measured at 1666 mm (edge of desk to face of radiator at rear wall).		Provide modular / portable ramping system for at least one side, based on request for accommodation(s). Priority to be identified by City. This is considered a short term upgrade prior to conducting any detailed and permanent retrofit. Alternatively, this cash allowance can be integrated as part of future upgrade considerations when space is renovated in future.	Council Chambers.	\$7,500.00 Cash Allowance		Detailed Study Required		\$7,500.00	
D.2.8	Notes: Existing top surface is suitable at 780 mm high, with knee space height below at 736 mm. Clear width below is suitable at 986 mm.	D13, D15, D16	Provide permanent ramped access to upper seating level on at least one side (both sides preferred), based on request for accommodation and/or when space is renovated in future. Appears existing millwork is suitable (e.g., Council & Staff seating positions) but it should be reviewed in future against accessibility requirements which may change over time. No cash allowance is provided. Detailed review and study is required. Note: This recognizes that there are a variety of design options and there could be additional impacts to floor space and staff / public seating areas.	Council Chambers.	\$15,000.00 Cash Allowance		Major Capital Upgrade Consideration			
		D16	Provide stronger colour contrasted stair nosings when steps require upgrading in future (e.g., based on condition).	Council Chambers.	NA	NA				





		Plus	Recommendation(s)		Cost per			Budget Allowance (\$)			
Ref#	Accessibility Issue	Photo Ref.		Location(s)	Unit	# of Units	Additional Comment	P1 Short-Term	P2 Medium-Term	P3 Long-Term	
D.2.9	Clerk's Seating Position: Level access provided. Suitable clear width for approach to seating positions measured at 1200 mm (edge of desk to rear wall when entering at side).	D12	No upgrade recommended. Note: Desk is suitable with existing top surface at 780 mm high, with knee space height below at 739 mm & depth of 482 mm. Ample clear width below is suitable.	Council Chambers.							
D.2.10	Circulation: Council Chambers Typical clear width around main circulation routes into and out of Council Chambers ranges between 1200 to 1500 mm, with some clearances significantly wider where a higher level of public access is expected (e.g., centre aisle).	D4, D11, D13, D14, D15	City Staff to address customer service issues (ongoing basis) and provide requested accommodations in advance for all users of all ages and abilities. This may include adjusting furniture and aisle clearances and maintaining consistent accessibility requirements at all times, recognizing furniture is flexible and clear widths may be reduced at times.	Council Chambers.	NA		Policy / Practice / Procedure Review				





					Cost per			Bud	lget Allowance	e (\$)
Ref#	Accessibility Issue	Photo Ref.	Recommendation(s)	Location(s)	Unit	# of Units	Additional Comment	P1 Short-Term	P2 Medium-Term	P3 Long-Term
D.2.11	Circulation: Media / Staff / Public Seating Areas Furniture (seats & tables) are flexible (e.g., moveable and adjustable). Media Table: Suitable knee space is provided below at 718 mm, however, depth is limited. Top surface is suitable at 746 mm high. Staff Seating Area: Some aisle clearances are too narrow (e.g., reduced to 800 mm) for users of mobility aids, however, furniture is flexible. Typical clear width of 1200 to 1500 mm appears to be available at variety of seating / viewing positions (front & back / centre), where users of mobility aids can be accommodated.		City Staff to address customer service issues (ongoing basis) and provide requested accommodations in advance for all users of all ages and abilities. This may include adjusting furniture and aisle clearances and maintaining consistent accessibility requirements at all times, recognizing furniture is flexible and clear widths may be reduced at times. Consider providing adjustable height work/seating tables (one for each side) and accessibility options when upgrading furniture in future.	Council Chambers.	NA		Policy / Practice / Procedure Review			





				Cost per	Cost ner		Additional Comment	Budget Allowance (\$)			
Ref#	Accessibility Issue	Photo Ref.	Recommendation(s)	Location(s)	Unit	# of Units		P1 Short-Term	P2 Medium-Term	P3 Long-Term	
D.2.12	Assistive Listening Device (ALD): None identified for the facility, through signage. No International Symbol for Hearing Loss pictograph was identified, to indicate the availability of an ALD or related equipment. Note: Existing system appears new and may be equipped with an ALD.		Provision of ALD system to be validated by City. A cash allowance is recommended, assuming no ALD is available. At minimum, provide a portable assistive listening device (e.g., with suitable # of receivers) and/or hearing loop system, for users with hearing loss, that is made available upon request. If portable, device may be suitable for use throughout facility (e.g., other meeting/boardrooms or customer service counter). Install For options, refer to the Better Hearing Solutions website: http://www.betterhearingsolutions.ca/	Chambers.	\$5,000.00	NA	Facility Management Review	\$5,000.00			
							Cost Summary	\$14,000.00	\$17,500.00	\$0.00	
							Total Cost D.2.0		\$31,500.00		





					Cost per			Bud	get Allowance	e (\$)
Ref#	Accessibility Issue	Photo Ref.	Recommendation(s)	Location(s)	Unit	# of Units	Additional Comment	P1 Short-Term	P2 Medium-Term	P3 Long-Term
D.3	3.0 KITCHENS, CAFETERIAS	& DININ	G AREAS							
General Commen	nts	•	include any accessibility features. No staff with disservery limited. Refer to Section B.9.0, Washrooms		ntified at the ti	me of the audit				
D.3.1	Entrance: Clear door width, 810 mm minimum (860 mm min recommended). Clear width is less than 800 mm	D57, D58, D59	Kitchen entrance, floor space layout and interior amenities requires a full re-design for accessibility. City to provide required accommodations over	2nd floor: Staff Lunchroom & Lounge. Main floor: Staff	NA		Detailed Study Required			
	(typical, 2nd floor). 848 mm clear width provided (Main floor). Knob type door hardware is not		the short term for visitors and staff with disabilities, as requested. No cash allowance is identified at this time.	Kitchen						
	accessible.		Detailed design and review is required.							
	No accessibility features identified for furniture, work surfaces, counters and related equipment. Wall-mounted features/amenities are also typically mounted too high.		Notes: Over the short term, upgrade to entrance is not recommended unless consideration for addressing accessibility is made for the facility as a whole, based on recognition that older areas of this facility may not have been upgraded recently.							
	Note: On main floor, clear floor space in front of fixed counters is 2764 mm wide by 2492 mm depth.		It was assumed that the priority for upgrades over the short term would be for visitor's with disabilities since accessibility is very limited for staff work areas and amenities in general.							





					Cost per			Bud	get Allowance	e (\$)
Ref#	Accessibility Issue	Photo Ref.	Recommendation(s)	Location(s)	Unit	# of Units	Additional Comment	P1 Short-Term	P2 Medium-Term	P3 Long-Term
D.3.2	Seating / Dining Areas: Floor space is generally open concept to accommodate portable seating and tables (e.g., 2nd floor lunchroom).	D57, D58, D59	City to provide required accommodations over the short term for visitors and staff with disabilities, as requested. Furniture to be upgraded to include accessibility features when procurement takes place over time and coordinated with other accessibility upgrades for the space as a whole. This includes side tables and equipment, as well as furniture in lounge area (e.g., table & couch). No upgrades recommended at this time. No cash allowance is identified at this time.	2nd floor: Staff Lunchroom & Lounge. Main floor: Staff Kitchen.	NA		Detailed Study Required			
D.3.3	No accessible design features identified. No accessible sink, appliances (fridge/stove) or counter is provided. Approach to counter / cabinets is limited due to furniture placement (2nd floor), especially for users of mobility aids. Existing counter top surface is for standing height use, mounted at 915 mm +/- or higher (Note: measured on Main Floor).	D58, D59	Kitchen floorspace layout requires re-design for accessibility. Reconfiguration of space is required, including food preparation areas and cabinetry. No costing provided as detailed study recommended. Provide lowered counter section and sink. Upgrade cabinetry to provide some shelving within accessible height range. When upgrading appliances in future, procurement to address accessible design requirements (e.g., fridge, stove, microwave, coffee machine etc.). Coordinate provision of accessible display shelves (e.g., magazines) and lowered phone / fire extinguisher equipment, where required.	2nd floor: Staff Lunchroom & Lounge. Main floor: Staff Kitchen.	NA		Detailed Study Required			





					Cost per		Additional Comment	Budget Allowance (\$)			
Ref#	Accessibility Issue	Photo Ref.	Recommendation(s)	Location(s)	Unit	# of Units		P1 Short-Term	P2 Medium-Term	P3 Long-Term	
D.3.4	accommodations) for use by staff and vi considered more practical than a retrofit	sitors. Provision of cabinet and	sible counter unit (or alternate arrangements / on to be validated by Facility Manager. This is d storage space over the short term, based on ccommodations that can be made as required to								
							Cost Summary Total Cost D.3.0	\$0.00	\$0.00 \$0.00	\$0.00	





					Cost per			Buc	lget Allowance	e (\$)
Ref#	Accessibility Issue	Photo Ref.	Recommendation(s)	Location(s)	Unit	# of Units	Additional Comment	P1 Short-Term	P2 Medium-Term	P3 Long-Term
D.4.0	OFFICE ENVIRONMENTS									
General Comments	Typical entrances to older offices (main	floor) are nor	-compliant with limited clear width and provision c	of knob door hardy	ware which is n	ot accessible.				
Comments			ade with existing furniture, which appears to be fleming and review of occupancy needs etc., to address							
	Main entrances into Departments are ac	ddressed in S	ection B.5.0, Doors & Doorways. Refer to Mapping	g Section for door	locations and	a summary of k	ey information. No	power door op	erators were ide	entified.
	Generally, staff offices have potential flo be re-arranged for staff with disabilities		rirculation by users of wheeled mobility aids, howe	ver, accommodat	ions would nee	ed to be made v	with existing furnitur	re, which appe	ars to be flexible	e and could
D.4.1	Offices and Work Related Areas: General use, design & circulation Clear aisle width is 1130 mm which is suitable.	D45, D47	No upgrade required. City to provide required accommodations over the short term for visitors and staff with disabilities, as requested. Note: Work desks are high, with stool seating. Alternate work areas for staff using mobility aids would need to be identified.	Customer Service, 2nd floor (staff side).	NA	NA				
D.4.2	Office Furniture: (sampled) Top of desk surface is 734 mm, with 708 mm high knee space below which is suitable Approach into work area ranges between 951 to 1079 mm wide. Clear width between edge of desk and opposite wall (visitor side) is 1517 mm.	D29	City to provide accommodations as required for staff / public, based upon request. If required, upgrades can be addressed as part of City procurement: future purchases for furniture / equipment can include accessibility provisions (e.g., seating, tables, use of colour contrast, accessible operating control heights, and other features etc., depending type of furniture or equipment).	Main floor, Room #118 (sampled).	NA		Policy / Practice / Procedure Review			





					Cost per			Bud	get Allowance	e (\$)
Ref#	Accessibility Issue	Photo Ref.	Recommendation(s)	Location(s)	Unit	# of Units	Additional Comment	P1 Short-Term	P2 Medium-Term	P3 Long-Term
D.4.3	Offices and Work Related Areas: General use, design & circulation. Typical offices provide limited clear floor space, and no specific accessibility features were identified. Typical furniture is not accessible, including work surfaces. Some of the primary / main paths of travel appear to be suitable with clear width provided (1100 mm +), leading to partitioned work areas. Individual work areas typically have more limited clear floor space and circulation aisles. Some entry points to open work areas are also too narrow for users of mobility aids. Circulation is also very limited in some areas, due to furniture / equipment placement. Note: Partitioned areas are generally provided on 2nd floor only.	D38, D39, D40, D43, D48, D49, D50, D51, D52, D53, D54	If required, develop a City-wide Policy that allows Staff accommodations to be made where no existing accessibility provisions are included (e.g., narrow approach aisles to work surfaces / areas that limit wheelchair & scooter maneuverability) or there are temporary barriers. Based on interior layout, a full interior reconfiguration of furniture & equipment is required for accessibility. Budget can vary significantly dependent upon final design and options considered. Coordinate upgrades to provide accommodations as required for staff / public, including users of mobility aids. Typical office furniture and equipment is flexible for adjustments to be made. Policy can also address how future upgrades of staff amenities or furniture procurement (e.g., systems furniture, tables, whiteboards, phones, storage areas and seating etc.) can take accessibility issues into consideration.	Offices (Main & 2nd Floors).	NA		Policy / Practice / Procedure Review			
D.4.4	Staff Equipment Rooms: Generally, interior circulation for users of mobility aids is limited. No accessible equipment / features identified.	D36	No upgrades recommended. Refer to D.4.1 and D.4.2.	Main floor (sampled).	NA		Facility Management Review			





					Cost per		Additional	Budget Allowance (\$)			
Ref#	Accessibility Issue	Photo Ref.	Recommendation(s)	Location(s)	Unit	# of Units	Additional Comment	P1 Short-Term	P2 Medium-Term	P3 Long-Term	
D.4.5	Entrance (Private Offices): Clear door width, 810 mm minimum (or 860 mm min recommended). For newer offices, clear width is 852 to 858 mm (typical), which is suitable for existing condition. Knob door hardware is not accessible. Note: Room #119 and Room #141 sampled (Program Coordinator). Assumed same features for other offices based on visual inspection (10 locations +/-). Note: 850 mm (min) clear width meets National Building Code requirement.	D29, D30, D31, D32, D33, D34, D35, D37, D44	No upgrades recommended. Refer to D.4.6. Long Term Planning: Establish a "Door Upgrade Program" based on prioritization of doorways (e.g., clear width / hardware/ vision panels / power door operator provision). Prioritize based on requested staff accommodations and / or highest priority offices (e.g., Mayor's / Executives) where public have highest frequency of use. A preliminary cash allowance is identified.	Offices, Main floor: Room #136; Room #119; Room #141. HR (2), Public Works. Office #211, 212, 222 (Sampled Locations). Refer to Mapping.	\$10,000.00 Cash Allowance per upgrade (1 door widening & power door operator / hardware)		Detailed Study Required				





					Cost per			Buc	lget Allowance	e (\$)
Ref#	Accessibility Issue	Photo Ref.	Recommendation(s)	Location(s)	Unit	# of Units	Additional Comment	P1 Short-Term	P2 Medium-Term	P3 Long-Term
D.4.6	Entrance (Private Offices): Clear door width, 810 mm minimum (or 860 mm min recommended). Some older office entrances (2nd floor) are typically non-compliant, with clear width less than 800 mm and knob door hardware. Most offices appear to have original wood doors and knob hardware (typical). Note: 850 mm (min) clear width meets National Building Code requirement.	D41, D42, D55	for a typical private staff office, on each floor	Main & 2nd Floors (Private Office). TBD	\$10,000.00 Cash Allowance per upgrade (1 door widening & power door operator / hardware)	4	Detailed Study Required		\$20,000.00	\$20,000.00
							Cost Summary	\$0.00	\$20,000.00	\$20,000.00
							Total Cost D.4.0		\$40,000.00	





					Cost per			Buo	lget Allowance	e (\$)
Ref#	Accessibility Issue	Photo Ref.	Recommendation(s)	Location(s)	Unit	# of Units	Additional Comment	P1 Short-Term	P2 Medium-Term	P3 Long-Term
D.5.0	Somba K'e Service Bu	IILDING								
General Comments		hrough door s				ms (e.g., grab	bars, automatic har	nd dryer, occup	eancy sensor lig	ıhting),
D.5.1	Exterior route to main entrance: Running slope is too steep in some areas, exceeding 5% with no ramping provided. Cross-slope exceeds 2% in some areas. Clear width of pathway is too narrow for users of mobility aids.		Conduct feasibility / design study for retrofit of existing or the provision of a separate, universal washroom and changeroom facility adjacent to existing service building and/or as part of an addition to existing with new exterior accessible routes. A preliminary cash allowance is identified. Additional costs to be determined for detailed designs, reviews and related studies. No upgrade is recommended at this time. A complete re-design of exterior and interior features is required to address accessibility. It does not appear practical to upgrade existing.	Exterior approaches.	\$5,000.00		Major Capital Upgrade Consideration	\$5,000.00		





					Cost per			Bud	lget Allowance	e (\$)
Ref#	Accessibility Issue	Photo Ref.	Recommendation(s)	Location(s)	Unit	# of Units	Additional Comment	P1 Short-Term	P2 Medium-Term	P3 Long-Term
D.5.2	Entrances: Clear door width, 810 mm minimum (or 860 mm min recommended). Clear door width is only 840 mm (reduced to 795 mm at panic hardware, 1040 mm high). Door glazing: Lower edge is mounted too high, above 900 mm. Note: 850 mm (min) clear width meets National Building Code requirement.	D84	Refer to D.5.1. Upgrade to existing entrance door would be required.	Main entrance.						
D.5.3	Entrances: Clear door width, 810 mm minimum (or 860 mm min recommended). Not identified as accessible through door mounted signage. Clear door width of 840 mm is suitable for existing, with lever hardware. Note: 850 mm (min) clear width meets National Building Code requirement.		Refer to D.5.1. Upgrade to existing entrance doors would be required, including provision of power door operators etc.	Men's & Women's Washrooms.						





					Cost per			Bud	lget Allowance	e (\$)
Ref#	Accessibility Issue	Photo Ref.	Recommendation(s)	Location(s)	Unit	# of Units	Additional Comment	P1 Short-Term	P2 Medium-Term	P3 Long-Term
D.5.4	Clear floor space: Clear turning circle of 1500 mm is provided, however, no clear transfer space at side of toilet is provided.		Refer to D.5.1. Note: Design review to determine if provision of smaller, corner-mount lavatories will allow for suitable transfer space at side of toilet (900 mm wide, minimum), as part of interior retrofit. Clear turning circle of 1700 mm (minimum) is recommended, with larger diametre preferred as best practice for wheeled mobility aids.							
D.5.5	850 mm top surface height).	are generally	space is provided at side of toilets due to vaccessible (e.g., 730 mm knee space below /							
							Cost Summary	\$5,000.00	\$0.00	\$0.00
							Total Cost D.5.0		\$5,000.00	





					Cost per			Buc	lget Allowance	e (\$)
Ref#	Accessibility Issue	Photo Ref.	Recommendation(s)	Location(s)	Unit	# of Units	Additional Comment	P1 Short-Term	P2 Medium-Term	P3 Long-Term
D.6	0 FIREWEED STUDIO									
General Comments		•	ccupied part-time by volunteer staff. (Refer to phot constructed in the 1930's) and is operated by the	,	ts.					
D.6.1	Exterior route to main entrance: No problems were identified. Concrete sidewalk is in excellent condition. Bench seating is provided adjacent and is addressed in Section A of this report.	D97 to D101	No upgrade required.	Exterior areas.	NA	NA				
D.6.2	Building identification signage is "rustic" design (mounted above entrance), with no accessibility features. Interpretive plaque signage has limited to no accessibility features and is not colour/tonal contrasted with mounting surface.	D97, D103	Provide a combination building identification sign and interpretive sign, with accessibility features (e.g., colour contrast, braille/tactile, large print etc.). Signage can provide all information re: interior layout and features (e.g., description for users who may not be able to enter). Mount on lowered base (e.g., cantilevered) with signage at accessible viewing height / angle for reading and touch, located adjacent to studio facade and entry. Other mounting options may be preferred.	Exterior (front area).	\$4,000.00 Cash Allowance		Detailed Study Required	\$4,000.00		





					Cost per			Bud	lget Allowance	e (\$)
Ref#	Accessibility Issue	Photo Ref.	Recommendation(s)	Location(s)	Unit	# of Units	Additional Comment	P1 Short-Term	P2 Medium-Term	P3 Long-Term
D.6.3	Main Entrance: Clear door width is too narrow at 728 mm (interior side) and 778 to 824 mm clearance (exterior side). Wood door weight / opening force and swing is unique and problematic for some users. Level threshold / transition is suitable. Door hardware is unique for this heritage facility and is not fully accessible. Note: Doors are often kept open when facility is in use. A screen door is provided.	D106, D107	Modify entrance door framing to provide suitable clear width of 860 mm preferred. Provide large D-pull door hardware on exterior side and/or alternate accessible hardware option. City to validate whether modification is permitted. (Note: It appears that screen door on interior side and some other wood framing has been previously modified).	Main entrance.	\$5,000.00		Detailed Study Required		\$5,000.00	
D.6.4	Interior circulation: Interior floor space is well maintained and typically free of obstructions. Some temporary storage of items may present periodic barriers, however, this can be remediated through ongoing monitoring and staff / volunteer awareness.		Volunteer staff to provide accommodations based upon request. No design / architectural upgrades are recommended There are also potential structural constraints (e.g., wall removal / replacement to allow increased clear width, expansion etc.). Heritage features would also be impacted in a negative way if retrofitting is considered.	Interior areas.	NA		Policy / Practice / Procedure Review			





					Cost per			Bud	get Allowance	∍ (\$)
Ref#	Accessibility Issue	Photo Ref.	Recommendation(s)	Location(s)	Unit	# of Units	Additional Comment	P1 Short-Term	P2 Medium-Term	P3 Long-Term
D.6.5	Displays / Awareness & Alternate Formats: Interior shelving typically provides a range of heights for diverse users. No lowered customer service / transaction desk is provided, however, it appears services are intended to be more informal for this type of facility.		Volunteer staff to provide accommodations based upon request. Arts and crafts information could be documented in a brochure and accessible format, for users who cannot access shelving. Information can also be provided online as an alternate format. Provide key information / retail objects at a range of accessible heights. Provide all priority information and/or brochures to be displayed at accessible height and lower eye / reach level. Ensure staff at this location are provided with disability awareness / sensitivity training as part of City's broader and ongoing staff training initiatives. No Cash Allowance for training of key Staff at this location is provided at this time.	Interior areas.	NA		Policy / Practice / Procedure Review			
	·						Cost Summary	\$4,000.00	\$5,000.00	\$0.00
							Total Cost D.9.0		\$9,000.00	











Main entrance, Council Chamber: Automatic sliding doors.



Council Chamber: View of interior layout and furniture.



Main entrance, Council Chamber: Vestibule is well maintained.



Council Chamber: Approach to Staff Seating
Areas (rear of room).



Main entrance, Council Chamber: Automatic sliding doors.



Council Chamber: Approach to Staff Seating Areas.







Council Chamber: Approach to Public and Media Seating Gallery.



Council Chamber: Approach to Public and Media Seating Gallery.



Council Chamber: Typical working surface, Media Gallery.



Council Chamber: Approach to Staff Seating Areas.



Council Chamber: Approach to Staff Seating Areas.



Council Chamber: Clerk or other Staff Seating Position (level access).







D13

Council Chamber: Speaker's Podium. No accessibility features identified.



D14

Council Chamber: Approach from public gallery. Step access only.



D15

Council Chamber: Approach to upper seating level from Staff Seating Area. Step access only.



D16

Council Chamber: Approach to upper seating level. Colour contrasted nosing is provided on steps but it is limited.



D17

Council Chamber: Mayor & Councilor seating positions (upper level).



D18

2nd floor Boardroom (Room #213): Entrance clear width and knob door hardware is not accessible.







2nd floor Boardroom (Room #213): Door clear width is too narrow. Knob door hardware is not accessible.



2nd floor Boardroom (Room #213): Counter allows for side approach and use only and top surface is mounted at standing height.



2nd floor Boardroom (Room #213): Generally, table and seating is flexible for accommodations to be made.



2nd floor Boardroom (Room #213): Storage of chairs reduces clear aisle width in some areas.



2nd floor Boardroom (Room #213): Cart obstructs clear aisle width.



Main floor, Boardroom / Training Room: No power door operator is provided.



D22





Staff Meeting Room, #116 (Main floor): Entrance clear width is suitable. Lever door hardware is not accessible.



Staff Meeting Room, #116 (Main floor): Table and seating is flexible with clear floor space available for users of mobility aids.

D26



Staff Meeting Room, #116 (Main floor): Some aisle clear width is reduced due to storage of materials. Floor space is available for users of mobility aids.

D27



D28 Staff Meeting Room, #116 (Main floor): Clear aisle is reduced at end of table due to chair placement. However, chairs are moveable.



Staff Office, Room #118, main floor: Limited clear entrance width & knob door hardware is not accessible.



D30 Staff Office, Room #121A, main floor: Limited clear entrance width & knob door hardware is not accessible.







Staff Office, Room #121A, main floor: Door clear width is suitable for existing condition. Knob door hardware is not accessible.




D32 Staff Office, main floor (rear of building): Door clear width is suitable for existing condition. Knob door hardware is not accessible.



Staff Office, Human Resources (Main Floor):
Door clear width is suitable for existing condition.
Knob door hardware is not accessible.



Staff Office, Human Resources (Main Floor):
Door clear width is suitable for existing condition.
Knob door hardware is not accessible.



D35 Staff Office, Director of Community Services, Room #136 (Main Floor): Door clear width is suitable for existing condition. Knob door hardware is not accessible.



Example of Staff Equipment Room (main floor):
No door is provided. Generally, interior circulation
for users of mobility aids is limited.







Private Office, Main Floor (south side): Door clear width is suitable for existing condition. Knob door hardware is not accessible.



Mayor's & Executive Offices, 2nd floor: Typical aisle space for circulation at staff work areas.



Mayor's & Executive Offices, 2nd floor: View of central corridor with suitable clear width.



Mayor's & Executive Offices, 2nd floor: Some work spaces have limited clear floor space for users of mobility aids.



D41 Mayor's & Executive Offices, 2nd floor: Entrances to Offices #211 & #212 non-compliant with less than 800 mm clear width and knob door hardware.



Director of Planning, 2nd floor (Room #222):
Entrance is non-compliant with less than 800 mm clear width and knob door hardware.








Staff work area, 2nd floor (south side): Typical narrow entry into staff work area. Circulation for users of mobility aids is limited due to storage of boxes.



Private Office, 2nd floor (east side). Typical entrances have limited clear width and knob door hardware which is not accessible.



Staff work area, 2nd floor (Customer Service): Work desks are high, with stool seating.

D45



Private Office, 2nd floor (east side). Typical entrances have limited clear width and knob door hardware which is not accessible.



Staff work area, 2nd floor (Customer Service):
Work desks are high, with stool seating.



Staff work area, 2nd floor: Generally, work areas would require reconfiguration of furniture & equipment to address accessibility.







2nd floor (central area): Approach to some work areas is reduced due to placement of furniture / equipment.



2nd floor (central area): Narrow entry point at partitioned staff work area.



2nd floor (south east side): Generally, work areas would require reconfiguration of furniture & equipment to address accessibility.



Staff work area, 2nd floor (south side): Some corridor clear width is obstructed temporarily due to storage of items.



D53 Staff work area, 2nd floor (Municipal Inspection / Building Enforcement): Narrow entry point at staff work area.



Staff work area, 2nd floor (Municipal Inspection / Building Enforcement): Generally, work areas would require reconfiguration of furniture & equipment to address accessibility.







D55 Staff work area, 2nd floor (south side): Typical private offices. Typical knob door hardware is not accessible.



Staff work area, 2nd floor (south side): Typical circulation routes.



2nd floor, Staff Lunchroom & Lounge: No accessibility features or amenities identified.

D57



2nd floor, Staff Lunchroom & Lounge: No accessibility features or amenities identified.



Main floor, Staff Kitchenette: No accessibility features or amenities identified.

D59







Somba K'e Service Building (exterior): No building identification signage was identified at time of audit.



Somba K'e Service Building (exterior): Approach to storage and utilities areas.



Somba K'e Service Building (exterior): Garage entrance door at rear of building.



Somba K'e Service Building (exterior): Approach from driveway at rear of building.



Somba K'e Service Building (exterior): Walkway is narrow. Running slope of walkway to entrance is too steep for users of mobility aids, exceeding 11%.

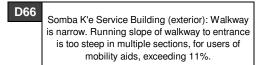


Somba K'e Service Building (exterior): Running slope of walkway to entrance is too steep in multiple sections, for users of mobility aids, exceeding 11%.











Somba K'e Service Building (exterior): Running slope of walkway to entrance (upper section) is too steep in multiple sections, for users of mobility aids, exceeding 9%.



Somba K'e Service Building (exterior): Walkway is narrow. Running slope of walkway to entrance is too steep for users of mobility aids, exceeding 11%.



Somba K'e Service Building (exterior): Crossslope is too steep at some sections, exceeding



D68 Somba K'e Service Building (exterior): Running slope of walkway to entrance (upper section) is too steep in multiple sections, for users of mobility aids, exceeding 9%.



Somba K'e Service Building (exterior): Crossslope is too steep at some sections, exceeding 2%.







D72 Somba K'e Service Building (exterior): At lower section of walkway, cross-slope is suitable at 2% or less. Walkway is narrow.



D73 Somba K'e Service Building (exterior): At lower section of walkway, cross-slope is suitable at 2% or less.



Somba K'e Service Building (exterior): Running slope of walkway to entrance (lower section) is suitable in some areas, for users of mobility aids, at 5% or less.



D75 Somba K'e Service Building (exterior): Running slope of walkway to entrance (lower section) is suitable in some areas, for users of mobility aids, at 5% or less.



D76 Somba K'e Service Building (exterior): At lower section of walkway, cross-slope is suitable at 2% or less.



Somba K'e Service Building (exterior): At lower section of walkway, cross-slope is suitable at 2% or less.







D79 Somba K'e Service Building (exterior): View of approach to walkway that leads to entrance of facility. Walkway is narrow.



Somba K'e Service Building (exterior): View of adjacent areas.



Somba K'e Service Building (exterior): View of adjacent areas.



Somba K'e Service Building (exterior): View of adjacent areas.



Somba K'e Service Building (exterior): Approach to storage and utilities areas.



Somba K'e Service Building (exterior): Main entrance is not accessible with limited clear width and high glazing. Push bar hardware reduces clear width.







D85 Somba K'e Service Building (interior): Main entrance is not accessible with limited clear width and high glazing.



Somba K'e Service Building (interior): Many interior areas are used for storage. Clear floor space is limited.



Somba K'e Service Building (interior): Many interior areas are used for storage. Clear floor space is limited.



Somba K'e Service Building (interior): Many interior areas are used for storage, including changing benches.



D89 Somba K'e Service Building (interior):
Washrooms are not identified as accessible through door mounted signage. Signage is not accessible.



Somba K'e Service Building (interior): Many interior areas are used for storage. Clear floor space is limited.

D90







Somba K'e Service Building (interior): Many interior areas are used for storage. Clear floor space is limited. Clothes hooks are mounted too high.



Somba K'e Service Building (interior): Men's washroom is not accessible. Clear door width is limited but suitable for existing condition. Lever door hardware is provided. No power door operator is provided.



Somba K'e Service Building (interior): Men's washroom is not accessible. Clear door width is limited but suitable for existing condition. Lever door hardware is provided. No power door operator is provided.



Somba K'e Service Building (interior): Men's washroom is not accessible although some accessibility features are provided (e.g., grab bars). No transfer space is provided at side of toilet. Interior floor space is limited.



Somba K'e Service Building (interior): Women's washroom is not accessible although some accessibility features are provided (e.g., grab bars). No transfer space is provided at side of toilet. Interior floor space is limited.



Somba K'e Service Building (interior): Men's washroom is not accessible although some accessibility features are provided.

D96







Pireweed Studio (exterior): General view.
Building identification signage above entrance is
a "rustic" design and is not legible from a
distance.



Pireweed Studio (exterior): Ample clear width is provided along pedestrian sidewalk, leading to and from studio.



Pireweed Studio (exterior):



Fireweed Studio (exterior): Ample clear width is provided along pedestrian sidewalk, leading to and from studio.



D101
Fireweed Studio (exterior): Typical bench seating for City Hall Grounds. Stop seat surface is low.
No adjacent rest area for users of mobility aids is provided at one side.



Pireweed Studio (exterior): Level transition at entrance.







Fireweed Studio (exterior): Building identification signage is "rustic" design, with no accessibility features. Interpretive plaque signage has limited to no accessibility features, mounted adjacent to entrance.



D106 Fireweed Studio (exterior): Clear door width is too narrow. D-pull hardware is small size with limited colour contrast.



D104 Fireweed Studio (exterior): General view.



Fireweed Studio (exterior): Level transition at entrance. Clear door width is too narrow



D105
Fireweed Studio (exterior): General view.



D108 Fireweed Studio (interior): Floor space is well maintained. Some lower and higher shelving is not within accessible height range.







D109

Fireweed Studio (interior): Floor space is well maintained.



D110

Fireweed Studio (interior): Customer service / transaction desk is not accessible.



D111

Fireweed Studio (interior): Floor space is well maintained.



D112

Fireweed Studio (interior): Some lower and higher shelving is not within accessible height range.





Yellowknife Curling Club

FOR STAFF REVIEW D1 - December 2017

Prepared for:



Prepared by:



SPH Planning & Consulting Ltd 113 Miranda Avenue Toronto, ON M6B 3W8

2



Table of Contents

Introduction

	Facility Audit Summary	4
	Site Mapping & Floor Plans	5
	Barrier Removal Action Plan	6
	Section A: Exterior Environments	A1
A.1.0	General Comments	A2
A.2.0	Site & Building Signage	А3
A.3.0	Public Transportation – Transit Stops and Shelters	A4
A.4.0	Parking and Passenger Loading Zones	A5
A.5.0	Exterior Pedestrian Routes	A6
A.6.0	Ramps	A7
A.7.0	Stairs and Steps	A7
A.8.0	Exterior Amenities and Street Furniture	A8
	Section A Photos	A9

:	Section C: Building Systems, Controls and Communications	C1
C.1.0	General Comments	C2
C.2.0	Exterior Lighting	C3
C.3.0	Interior Lighting	C4
C.4.0	Interior Signage and Wayfinding	C5
C.5.0	Emergency Systems - Fire and Life Safety Issues	C6
C.6.0	Public Amenities - Public Telephones, Drinking Fountains	C9
	Section C Photos	C10
C.4.0 C.5.0	Interior Signage and Wayfinding Emergency Systems - Fire and Life Safety Issues Public Amenities - Public Telephones, Drinking Fountains	C5 C6 C9

	Section B: Interior Environments	B1
B.1.0	General Comments	B2
B.2.0	Building Entrances	В3
B.3.0	Main Reception Areas and Lobbies	B5
B.4.0	Interior Circulation Routes and Corridors	B6
B.5.0	Doors and Doorways	B8
B.6.0	Ramps	В9
B.7.0	Stairs and Steps	B10
B.8.0	Elevators, Lifts and Escalators	B11
B.9.0	Washroom Facilities	B12
	Section B Photos	B14

	Section D: Special Facilities, Spaces and Environments	D1
D.1.0	General Comments	D2
D.2.0	Assembly Areas, Activity Rooms and Meeting Rooms	D3
D.3.0	Kitchens, Cafeterias and Dining Areas	D5
D.4.0	Office Environments	D6
D.5.0	Curling Rink	D7
D.6.0	Dressing & Change Rooms	D9
	Section D Photos	D10





1.0 Introduction

This Barrier Removal Action Plan identifies all work and upgrades required to make the **YK Curling Club** accessible, meeting the needs of all building users from a 'cross-disability' perspective. The overall goal of this project is to improve the level of accessibility experienced at this location by users with a broad range of disabilities. Accessibility compliance for this building was evaluated based on criteria established within the Ontario Building Code (OBC 2012, Section 3.8, including amendments for 2015), the Canadian Standards Association's "Accessible Design for the Built Environment" (B651-12, revised 2015) design standard, the AODA's Integrated Accessibility Standards Regulations (IASR) "Design of Public Spaces Standards" (Part IV.1, Accessibility Standards for the Built Environment), recognized "best practices" including the **City of Calgary Accessibility Design Standards (2016) / BF Design Guide (2017),** and the consultant's audit experience.

1.1 Report Organization

The Barrier Removal Action Plan is organized as a spreadsheet, following the headings used to describe a typical "journey sequence" a user might take, which is also used during the auditing process. This allows easy cross-referencing by municipal Staff and Facility Managers responsible for this location. The Action Plan consists of **four (4) Sections**:

- A: Exterior Environments
- **B: Interior Environments**
- C: Building Systems, Controls and Communications
- D: Special Facilities, Spaces and Environments

For each Section, detailed recommendations are provided to remove barriers and address any accessibility issues identified during the audit process. Priorities for removing barriers related to specific building elements and the location of barriers are also identified. Finally, estimates for removing barriers, based on the number of units involved or 'quantity', are identified to establish a detailed barrier removal budget for each section. Costing estimates reflect 2017 dollars and the Consultant's experience with similar building types and knowledge of existing pricing in today's construction market. Additionally, cost data for the Canadian construction industry was referenced as required to provide accurate estimates, based on Hanscomb's "Yardsticks for Costing" (current edition).

2.0 ESTABLISHING PRIORITIES

Priorities for barrier removal and prevention are identified based on the Consultant's professional opinion and experience. Generally, priorities reflect a variety of criteria to ensure a cross-disability approach is applied to each barrier removal activity. This approach recognizes that there were different types of barriers identified at this location that affect different types of disabilities. Priorities are important to provide a baseline for strategically removing barriers in the most cost effective ways. Overall, recommendations for barrier removal at this location are based on the following "high, medium and low" priority rating scale:

actions that have minor cost implications (e.g., temporary obstructions, maintenance issues).	implementation: 0 to 2 Years
Priority 2 (Medium-Term): Essential items required to provide an acceptable level of access for persons with disabilities, and to be completed within the short term (e.g., highly used items). Generally relates to actions that need to be implemented as soon as it is practical.	Time period for implementation: 3 to 6 Years

Priority 3 (Long-Term): Items of best practice (e.g., Guidelines & CSA) and/or to be implemented when relevant area/element of the building is renovated, maintained, or upgraded. Often refers to actions that require significant structural alterations and construction costs, which would only be possible to implement over a long-term works schedule.

Time period for implementation: 7 to 10 Years

Time period for

This priority rating scale is designed as a framework only, for assisting with the implementation decision-making process. Overall, this scale should not be viewed as a 'rigid' evaluation tool, recognizing many priorities are very subjective in nature – what may be a considered a high priority for removing barriers related to one type of disability may not be seen as a high priority for another type.





3.0 BUDGET SUMMARY

Preliminary budget estimates for this location, itemized for each Accessibility Audit Report Section, are summarized as follows:

Section	Cost
A. Exterior Environments	\$10,250.00
B. Interior Environments	\$266,800.00
C. Building Systems, Controls & Communications	\$350.00
D. Special Facilities, Spaces & Environments	\$11,500.00
Total Cost (All Sections):	\$288,900.00

Preliminary budget estimates for this location, according to priority levels for each Accessibility Audit Section, are summarized as follows:

Section	Priority 1	Priority 2	Priority 3
A. Exterior Environments	\$5,250.00	\$5,000.00	\$0.00
B. Interior Environments	\$66,800.00	\$0.00	\$200,000.00
C. Building Systems, Controls & Communications	\$350.00	\$0.00	\$0.00
D. Special Facilities, Spaces & Environments	\$11,500.00	\$0.00	\$0.00
Total Cost (By Priority):	\$83,900.00	\$5,000.00	\$200,000.00

4.0 Additional Comments

The following Barrier Removal Action Plan provides a detailed overview of accessibility issues to be addressed at this location, individual priorities and preliminary cost estimates for each building or site element reviewed during the audit.





FACILITY AUDIT SUMMARY



Date of Audit: July 2017

Name of Auditor(s):

Shane Holten

YK Curling Club

Facility Information

Name:	Yellowknife Curling Club
Туре:	Curling Rink
Contact Person:	Dave Hurley
Address:	6006 50 Avenue
Date of Construction:	Unknown
Number of Floor(s):	1, plus basement level
Gross Floor Area (GFA) or Square Footage:	Unknown
General Layout & Configuration:	Curling Rink, Enclosed Viewing Areas, Change Rooms, Public Washrooms, Kitchen & Pro Shop, Staff Office.



Accessibility Information

Estimated # of Total Parking Spaces:	30 - Parking spaces were not marked and could not be counted.
Number of Accessible Parking Spaces:	0 - No accessible parking spaces were marked.
Total # of Entrance(s):	2
Total # of Accessible Entrance(s):	1 (partial) - Level access is provided at main entrance.
Number of Public Entrance(s):	1
Number of Staff Entrance(s):	1 (marked as "Concession", through exterior signage)





SITE MAPPING + FLOOR PLANS

1. Exterior Mapping: YK Curling Club

2. Floor Plans: YK Curling Club







Facility:

Yellowknife Curling Club

Address:

6006 50 Avenue

Title:

Site Plan

Ref North N.T.S



Prepared by:



Project Name:

Accessibility Audit

Project #:

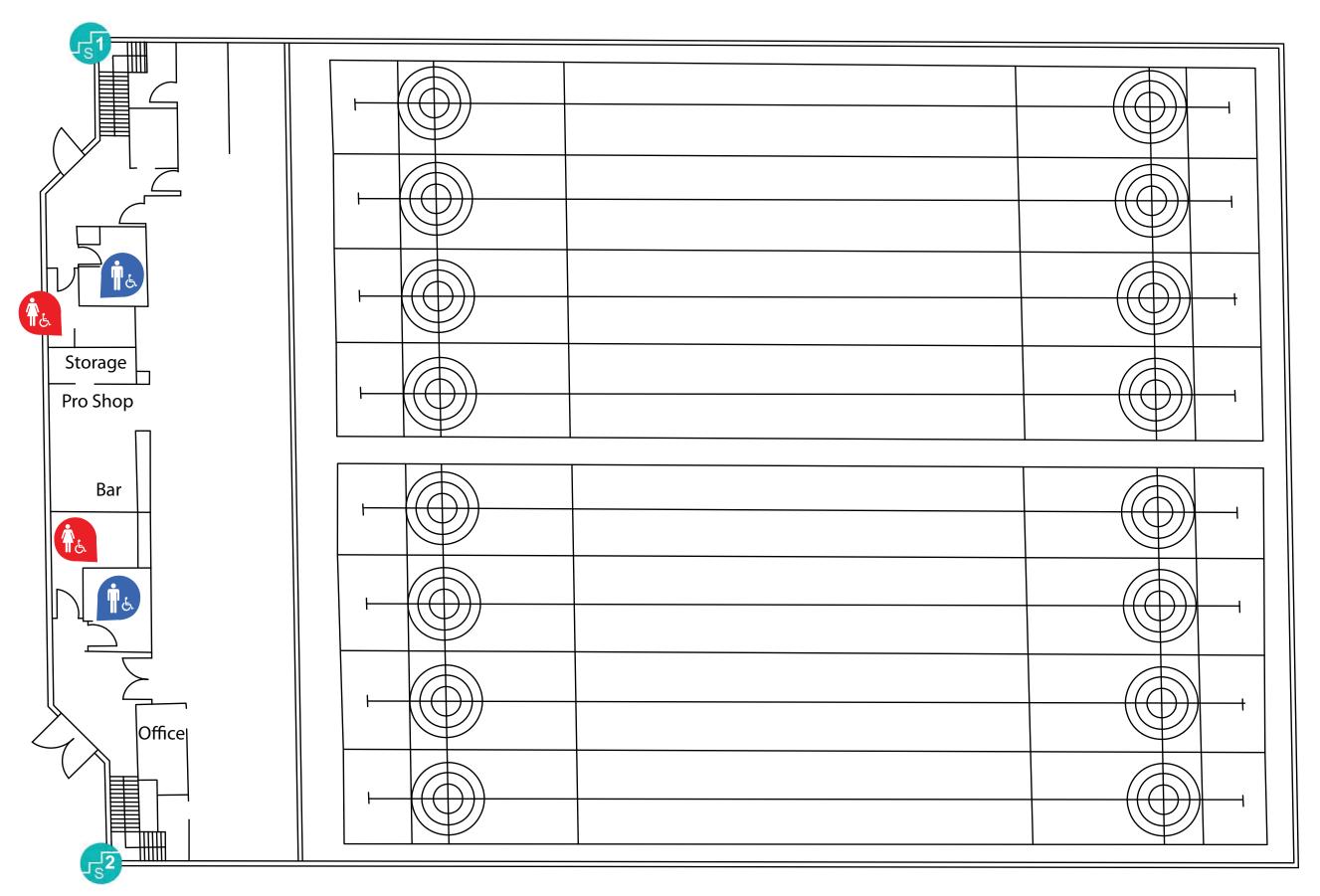
CoYK-010517

Date:

09-28-2017

Sheet:

A-101





Facility:

Yellowknife Curling Club

Address:

6006 50 Avenue

Title:

Upper Level

Ref North N.T.S



Prepared by:



Project Name:

Accessibility Audit

Project #:

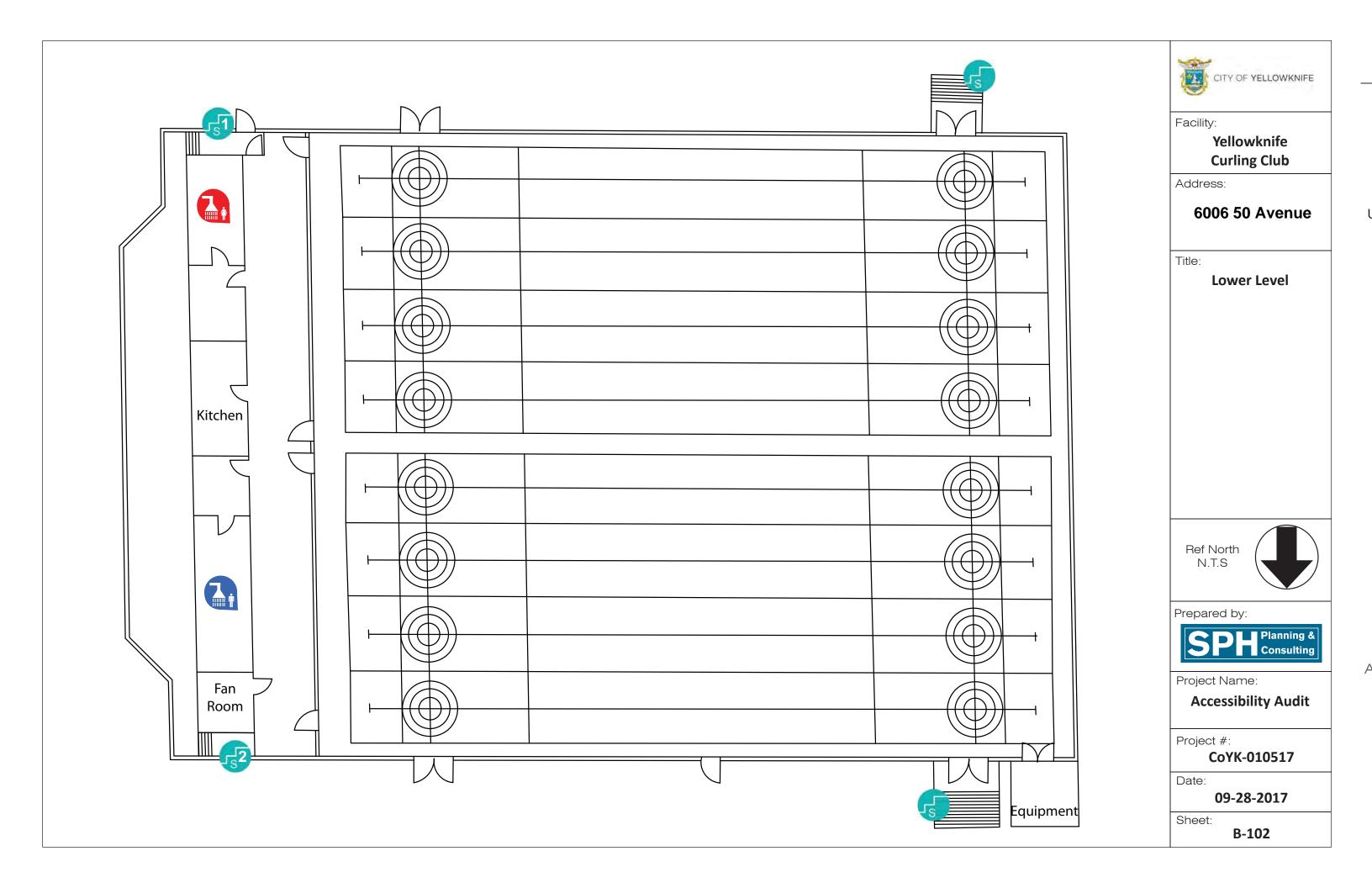
CoYK-010517

Date:

09-28-2017

Sheet:

B-101





BARRIER REMOVAL ACTION PLAN

Section A: Exterior Environments

Section B: Interior Environments

Section C: Building Systems, Controls & Communications

Section D: Special Facilities, Spaces & Environments









A.1.0 GENERAL COMMENTS

Exterior Environments:

Key elements reviewed in this section include: site and building identification and information signage; parking; exterior pedestrian circulation routes; and street furniture / public amenities.

The following summary observations were made at the time of the audit:

- (a) At time of audit, one exterior entrance driveway was under construction and was not reviewed.
- (b) No accessible parking spaces identified through pavement markings, however, spaces appear to be available.
- (c) Informational and directional signage is typically limited and/or dated.
- (d) Generally, no provision of accessible seating or rest areas was identified throughout exterior.







Accessibility Issue TE & BUILDING SIGNAG Building identification signage is pro No building address signage was id signage: suilding identification signage provision ppears to be suitable but is dated and ifficult to identify facility when pproaching from parking lot and main intrance drive aisle. Sext is dark red colour, which contrasts well with white background.	entified.	Recommendation(s) nounted on front façade of this facility. Based on existing condition of facility, upgrade is not considered a high priority or immediate need unless exterior renovations are undertaken. When upgrading exterior in future, provide new building and site identification signage, that is clearly visible and prominent, viewable when approaching from site perimetre and entrance driveways, and with	(south side).	Unit NA	# of Units Varies	Additional Comment Facility Management Review	P1 Short-Term	P2 Medium-Term	P3 Long-Term
Building identification signage is pro No building address signage was id ignage: suilding identification signage provision ppears to be suitable but is dated and ifficult to identify facility when pproaching from parking lot and main ntrance drive aisle. ext is dark red colour, which contrasts	entified.	Based on existing condition of facility, upgrade is not considered a high priority or immediate need unless exterior renovations are undertaken. When upgrading exterior in future, provide new building and site identification signage, that is clearly visible and prominent, viewable when approaching	(south side).	NA	Varies	Management			
No building address signage was id signage: suilding identification signage provision ppears to be suitable but is dated and ifficult to identify facility when pproaching from parking lot and main ntrance drive aisle.	entified.	Based on existing condition of facility, upgrade is not considered a high priority or immediate need unless exterior renovations are undertaken. When upgrading exterior in future, provide new building and site identification signage, that is clearly visible and prominent, viewable when approaching	(south side).	NA	Varies	Management			
suilding identification signage provision ppears to be suitable but is dated and ifficult to identify facility when pproaching from parking lot and main ntrance drive aisle.	1	considered a high priority or immediate need unless exterior renovations are undertaken. When upgrading exterior in future, provide new building and site identification signage, that is clearly visible and prominent, viewable when approaching	(south side).	NA	Varies	Management			
ddress identification signage is not rovided.		full accessibility features integrated.							
nformational / Directional Signage: Io directional signage is provided to dentify location of entrances, when rriving and parking. However, they are enerally prominent, depending on pproach into site.		Install identification/directional signage to guide users to location of entrances from parking area. To be coordinated with accessibility upgrades if implemented. No cash allowance is identified at this time for signage upgrades.	Throughout exterior.	NA	1	Maintenance Required			
ighting: laytime lighting conditions were eviewed only. Generally, lighting xtures appear to be provided as part of xterior façade and / or canopy.			Throughout exterior.	Allow \$250.00 for external review	See Action C.2.1.	Facility Management Review	\$250.00		
						Total Cost	\$250.00	\$0.00 \$250.00	\$0.00
ay evi	time lighting conditions were ewed only. Generally, lighting ures appear to be provided as part of	time lighting conditions were ewed only. Generally, lighting tres appear to be provided as part of	time conditions. To be conducted by Facility Manager. ewed only. Generally, lighting lighting conditions were ewed only Generally, lighting lighting conditions were Coordinate with Action C.2.1.	time conditions. To be conducted by Facility Manager. ewed only. Generally, lighting lighting conditions were ewed only Generally, lighting lighting conditions were ewed only Generally, lighting Coordinate with Action C.2.1.	time conditions. To be conducted by Facility exterior. \$250.00 for Manager. \$250.00 for external review Coordinate with Action C.2.1.	time conditions. To be conducted by Facility exterior. \$250.00 for external review Coordinate with Action C.2.1.	time conditions. To be conducted by Facility Manager. time conditions. To be conducted by Facility Manager. Coordinate with Action C.2.1. time conditions. To be conducted by Facility Manager. Coordinate with Action C.2.1. time conditions. To be conducted by Facility Manager. Coordinate with Action C.2.1. Coordinate with Action C.2.1.	time conditions. To be conducted by Facility exterior. \$250.00 for external review Coordinate with Action C.2.1. Cost Summary \$250.00 for external review Cost Summary \$250.00 for external review	time conditions. To be conducted by Facility where the end only. Generally, lighting trees appear to be provided as part of prior façade and / or canopy. time conditions. To be conducted by Facility where the exterior of the exterior o





	Accessibility Issue	Photo Recommendation(s) Lo	Location(s)	Cost per Unit		Units Additional	Budget Allowance (\$)			
Ref#	Accessibility Issue	Ref.	Recommendation(s)	Location(s)	Unit	# of Units	Comment	P1 Short-Term	P2 Medium-Term	P3 Long-Term
A.3.0	Public Transportation	n - Tr	ANSIT STOPS & SHELTERS							
A.3.1	Not applicable. Not part of the scope	e of this pro	oject.							
						(Cost Summary	\$0.00	\$0.00	\$0.00
							Total Cost A.3.0		\$0.00	





		Photo			Cost per		Additional	Bud	dget Allowance	: (\$)
Ref #	Accessibility Issue	Ref.	Recommendation(s)	Location(s)	Unit	# of Units	Comment	P1 Short-Term	P2 Medium-Term	P3 Long-Term
	.0 Parking & Passenger	Load	ING ZONES							
General Comment	S One parking lot is located directly a	djacent to	the main and secondary entrances to this facility. No p	parking spaces ar	e marked.					
	No designated accessible parking s	spaces are	provided and/or marked.							
A.4.1	Provision & Design: No accessible parking spaces are marked or provided. No parking spaces are marked, therefore, a space count could not be conducted. It is estimated that 20 to 30 spaces could potentially be available. Note: Any passenger loading zone could potentially be integrated as part of re-design in future.				\$5,000.00 Cash Allowance	Varies	Detailed Study Required		\$5,000.00	
							Cost Summary	\$0.00	\$5,000.00	\$0.00
							Total Cost A.4.0		\$5,000.00	





		Photo			Cost per		Additional	Buc	lget Allowance	e (\$)
Ref#	Accessibility Issue	Ref.	Recommendation(s)	Location(s)	Unit	# of Units	Comment	P1 Short-Term	P2 Medium-Term	P3 Long-Term
	 EXTERIOR PEDESTRIAN	Rout	TES							
Genera Comme			utes and/or provision is very limited at this location, rec adjacent parking lot (Ruth Inch Pool) and/or from site p				ers would arrive at	this location b	y vehicle. No se	eparated
A.5.1	No clearly separated public sidewalk / accessible routes are provided, linked to parking and entrance(s). Note: Original design did not appear to	A3, A4, A5, A6, A7, A8, A9.	Short Term: Provision of one accessible curb ramp (with TWSI). To be provided adjacent to a new accessible parking space. Coordinate with main entrance upgrades. Coordinate re-design and provision of clearly separated/marked public accessible routes from site perimeter with other parking lot upgrades (if required). Detailed review and design is required to identify provision of a new public sidewalks (e.g., concrete). Curb ramps and tactile walking surface indicators etc., may also be required. Exterior and related landscape design to be considered if full upgrade of existing facility is considered feasible. No cash allowance is identified at this time for long term upgrades which are extensive.	Parking lot.	\$5,000.00	Varies	Detailed Study Required			
							Cost Summary	\$5,000.00	\$0.00	\$0.00
							Total Cost A.5.0		\$5,000.00	





		Photo Recommendation(s) L	Location(s)	Cost per		Additional	Budget Allowance (\$)			
Ref #	Accessibility Issue	Ref.	Recommendation(s)	Location(s)	Unit	# of Units	Comment	P1 Short-Term	P2 Medium-Term	P3 Long-Term
Α.	.6.0 RAMPS									
A.6.1	Not applicable. No exterior ramps a	e provide	d at this location.							
							Cost Summary	\$0.00	\$0.00	\$0.00
								ψ0.00	ψ0.00	ψ0.00
							Total Cost A.6.0		\$0.00	

A	A.7.0 S	Stairs & Steps
A.7.1		Not applicable at this location. No stairs or steps identified throughout exterior. Exterior stairs / steps associated with exits generally are dated design, and are not part of an accessible route (e.g., exits from lower Curling Rink areas).
<u> </u>		

Cost Summary	\$0.00	\$0.00	\$0.00
Total Cost A.7.0		\$0.00	





		Photo		Location(c)	Cost per		Additional	Buc	dget Allowance	e (\$)
Ref#	Accessibility Issue	Ref.	Recommendation(s)	Location(s)	Unit	# of Units	Comment	P1 Short-Term	P2 Medium-Term	P3 Long-Term
А	.8.0 Exterior Amenities & S	STRE	ET FURNITURE							
A.8.1	Seating & Rest Areas:	A12	There is limited to no landscaped areas at this location, including no adjacent accessible public	Throughout exterior and	NA	TBD	Facility Management			
	No accessible seating and rest areas were identified.		sidewalks.	parking lot.			Review			
	One (1) existing wooden bench was identified, however, it is not accessible and is in considerable disrepair.		No rest areas appear to be required based on assumption users typically arrive at this location by vehicle.							
	a. d. to co. total add a do spa		Consideration for accessible seating and rest area options may be needed if renovations are							
			considered in future. Providing a bench/rest area adjacent to accessible parking spaces could be considered when spaces are upgraded.							
			To be reviewed by City and Facility Management.							
			No cash allowance is identified at this time.							
A.8.2	Amenities & Street Furniture:		No upgrades required at this time.	Throughout exterior and	NA	Varies	Facility Management			
	Generally, none provided and/or identified.		To be addressed as part of extensive renovation and/or new facility design if implemented.	parking lot.			Review			
							Cost Summary	\$0.00	\$0.00	\$0.00
							Total Cost A.8.0		\$0.00	











View towards main entrance from parking lot. No accessible routes are typically provided due to high transitions between parking surface and concrete walkways.



View towards main entrance from parking lot. No accessible routes are typically provided due to high transitions between parking surface and concrete walkways.



No curb ramp is provided. Transition between parking area and sidewalk leading to main entrance is too high for users of mobility aids.

A3



Parking Lot: No spaces are marked. No accessible parking spaces are designated through pavement markings or signage.



View towards secondary entrance from parking lot. Asphalt appears to be in poor condition in some areas.



Parking Lot: No spaces are marked. No accessible parking spaces are designated through pavement markings or signage.







Approach to secondary entrance: Clear width of sidewalk is reduced significantly by guardrail.



A10 Secondary entrance: Marked as "Concession" entrance. Level access is provided for users of mobility aids. Entrance is not marked as accessible through signage.



A8 No curb ramp is provided. Transition between parking area and sidewalk leading to secondary entrance is too high for users of mobility aids.



Main entrance: Level access is provided for users of mobility aids. Entrance is not marked as accessible through signage.



Approach to secondary entrance: Clear width of sidewalk is reduced significantly by guardrail.



Bench is not accessible and is dated construction.







A13 No curb ramp is provided. No informational or directional signage is provided to guide users to main entrance.



No curb ramp is provided. Transition between parking area and sidewalk leading to main entrance is too high for users of mobility aids.



View of south side of building.

A15



No sidewalk is provided off of main entrance driveway and from site perimetre, off of 50 Avenue.



No sidewalk is provided off of main entrance driveway and from site perimetre, off of 50 Avenue.



At time of audit, main entrance driveway was under construction.









B.1.0 GENERAL COMMENTS

Interior Environments:

Due to overall conditions of this facility, with limited or no accessibility features provided, the recommended short term focus for upgrades is to provide accessibility for spectators (e.g., viewing, seating, circulation) in at least one area of the upper enclosed area of the Curling Rink.

Detailed review and design is required to address accessibility in Change Rooms and related areas for circulation, as part of the lower level.

The following summary observations were made at the time of the audit:

- (a) Curling Rink viewing area (Lower Level) and Changerooms are reviewed in Section D, "Special Facilities, Spaces and Environments" of this report.
- (b) No elevator access is provided to lower level. Priority for potential improvements is focused on upper level, recognizing full accessibility upgrades may need to be implemented in stages.
- (c) Men's and Women's washrooms are identified as accessible through door-mounted signage, however, features and amenities are typically non-compliant. Overall design is not compliant with current accessible design standards/guidelines and expectations.
- (d) Generally, detailed design and review is required to validate options for the provision of upgrades related to elevator and washroom accessibility. Provision of one (1) universal washroom on upper level is a key consideration, instead of renovating multiple washrooms.
- (e) Overall, additional strategies to accommodate users with varying types of disabilities will need to be considered by the City, including consideration for addressing needs at an alternate location (if available) and / or longer term planning for the provision of a new facility.







		Photo			Cost per	Cost per Unit # of Units	Additional	Bud	get Allowance	e (\$)
Ref #	Accessibility Issue	Ref.	Recommendation(s)	Location(s)	Unit	# of Units	Comment	P1 Short-Term	P2 Medium-Term	P3 Long-Term
B.2.	Building Entrances									
General Comments	One door of a multi-door main ("front however, it is partially obstructed and	,	o the building is accessible, with level access and a poly marked.	ower door operato	or for users of m	nobility aids. A	gently sloped acc	essible route is	provided to thi	s entrance,
B.2.1	Main Entrance: Exterior vestibule door (double door system, with centre mullion). Clear door width, 810 mm minimum (or 860 mm min recommended). Level access is provided at doorway. Clear width of 845 mm is suitable for an existing condition (one door leaf). However, it is reduced to 773 mm at panic push bar height). Lower edge of glazing is too high for users of wheeled mobility aids for visibility. No power door operator (PDO) is provided. Note: 850 mm (min) clear width meets National Building Code requirement. 860 mm (min) is recommended as best practice.	B1, B2	Upgrade door to provide 860 mm clear width (minimum) and with a suitable vision panel. Provide power door operator (PDO). Ensure accessible door is marked with ISA decals (both sides). Notes: Consider removing double doors to provide a single door leaf, since existing door glazing is noncompliant. Additionally, overhead clearance at doors appears to be limited and housing for PDO and related hardware may have to be offset, and mounted adjacent to single door leaf.		\$10,000.00	NA	Cash Allowance Recommended	\$10,000.00		





		Photo		Cost per Location(s) Unit # of U			Additional	Bud	lget Allowance	e (\$)
Ref#	Accessibility Issue	Ref.	Recommendation(s)	Location(s)	Unit	# of Units	Comment	P1 Short-Term	P2 Medium-Term	P3 Long-Term
B.2.2	Main entrance: Interior vestibule door (double doors). Clear width is non-compliant (one door leaf at 744 mm, reduced to 678 mm at panic push bar height. No door glazing is provided. No power door operator (PDO) is provided.	B4, B5	Option 1: Provide power door operator (PDO) that opens both doors at same time. Upgrade both doors with a suitable vision panel. Ensure accessible doors are marked with ISA decals (both sides of both doors). Option 2: Consider removing double doors to provide a single door leaf, with suitable glazing and PDO. Mark with ISA decals (both sides)	Main entrance. (Interior door)	\$10,000.00	NA	Cash Allowance Recommended	\$10,000.00		
							Cost Summary	\$20,000.00	\$0.00	\$0.00
							Total Cost B.2.0		\$20,000.00	





		Photo			Cost per		Additional	Buc	lget Allowance	e (\$)
Ref#	Accessibility Issue	Ref.	Recommendation(s)	Location(s)	Unit	# of Units	Comment	P1 Short-Term	P2 Medium-Term	P3 Long-Term
В	3.3.0 Main Reception Are	as & Lo	OBBIES							
B.3.1	Floor Surfaces: No problems identified with vinyl flooring at the time of audit. Floor reflects some glare but it is not considered excessive.	B2, B3, B4 B21, B23	Ensure flooring conditions are routinely monitored and maintained (e.g., matting provided and inspected) in order to prevent any potential slipping and tripping hazards. Ensure flooring surface is not highly polished and that a matte finish is maintained.	Main entrance lobby.	NA	NA	Maintenance Required			
B.3.2	Display Boards, Awareness & Alternate Formats: Some lowered sections of bulletin boards are mounted too high, above 1100 mm and most information is not legible for users of wheeled mobility aids due to mounting height. Some information and/or postings are mounted too high for users of mobility aids.	B7	Provide key information at accessible height. Ensure posted information addresses accessibility issues for communications / print documentation etc. Provide all priority information and/or brochures to be displayed at accessible height and lower eye / reach level. Ensure staff at this location are provided with disability awareness / sensitivity training as part of City's broader and ongoing staff training initiatives. No Cash Allowance for training of key Staff at this location is provided at this time.	Main entrance lobby/corridor.	NA	1 (Ongoing Training Modules)	Staff Training / Awareness			
			If required, City should consider providing information re: accessibility conditions online, to assist users with understanding conditions, including areas where full access may not be available (e.g., lower level / basement). Provide future accommodations as required and based on request.	Website.	Internal	Coordinate with Ongoing website upgrades.	Policy / Practice / Procedure Review			
							Cost Summary	\$0.00	\$0.00	\$0.00
							Total Cost B.3.0		\$0.00	





		Photo			Cost per		Additional	Buc	lget Allowance	(\$)
Ref#	Accessibility Is	Ref.	Recommendation(s)	Location(s)	Unit	# of Units	Comment	P1 Short-Term	P2 Medium-Term	P3 Long-Term
В	4.0 Interior Circ	CULATION ROUT	es & Corridors							
Genera Comme	nts:		culation was identified for Upper Level. related to Concession Stand / Bar and Pro-shop, locat	ted on Upper Leve	el.					
B.4.1	Clear Width: Suitable clear width of 108 provided at entry. Generally, circulation in st is suitable. Some tempora was observed. Some mounting heights for are too high, for users of new clear that the suitable is the suitable in the suitable in the suitable is the suitable in the suitable in the suitable is the suitable in the suitable is the suitable in the suitable in the suitable is the suitable in the suitable in the suitable is the suitable in the suitable in the suitable is the suitable in the suitable in the suitable is the suitable in the suitable in the suitable is the suitable in the suitable in the suitable is the suitable in the su	aff work areas rry storage or retail items	Remove temporarily stored items on regular basis to prevent obstructions, especially for users of mobility aids. Provide staff / public accomodations based upon request.		NA	NA	Maintenance Required			
B.4.2	Accessible routes: Corr width 920 mm (min) or 1 (preferred), high circular 1100 mm (min) recomme No problems were identific is flexible to provide suitable clearances. Some tempor furniture & equipment was	500 mm tion areas. ended. ed. Furniture ble ary storage of	Ensure circulation routes are not temporarily obstructed during regular operating hours.	Throughout interior, upper level.			Maintenance Required			
B.4.3	Furniture: Tables: Knee space is property at 716 mm high, with suite width and top surface mount mm high. Chairs are flexible and typically are accessible rests provided.	10, B11, bvided below able clear unted at 752 ble / movable	Ensure staff are trained to provide accommodations immediately and based upon request. Furniture can be adjusted to increase clear width for circulation etc. As furniture is upgraded over time, provide accessible seating and table options. This includes seating with arm rests to allow for transfer from wheeled mobility aids.	Throughout interior, upper level.	NA	NA	Policy / Practice / Procedure Review			





		Photo			Cost per		Additional	Buc	e (\$)	
Ref#	Accessibility Issue	Ref.	Recommendation(s)	Location(s)	Unit	# of Units	Comment	P1 Short-Term	P2 Medium-Term	P3 Long-Term
B.4.4	Floor Surfaces: Glare & potential slipping hazards - no major problems identified at time of audit. In some areas where vinyl flooring is used, some glare is reflected but it is not considered excessive.		Ensure flooring surfaces are not highly polished in order to prevent potential slipping hazards and problems with glare. Install a window blind for glazing at Secondary entrance/exit (Refer to Photo B21). Where matting is used, ensure edges are secured (e.g., double-sided adhesive tape, use of weighted mats and/or other measures). Ensure mats are well maintained in order to prevent tripping hazards for all users.	Entrance vestibule; Throughout interior, upper level.	NA	NA	Maintenance Required			
							Cost Summary	\$0.00	\$0.00	\$0.00
							Total Cost B.4.0		\$0.00	





		Photo			Cost per		Additional	Budget Allowance (\$)		e (\$)	
Ref#	Accessibility Issue	Ref.	Recommendation(s)	Location(s)	Unit	# of Units	Comment	P1 Short-Term	P2 Medium-Term	P3 Long-Term	
В	B.5.0 Doors & Doorways										
Genera Comme	This section focuses on doorways related to upper floor recognizing there is no elevator access to lower level (basement). Additional doors related to other spaces such as Curling Rink and Change Rooms (lower level) are addressed in Section D of this report.										
	Due to overall conditions of facility, with limited or no accessibility features provided, the recommended short term priority for upgrades is to provide accessibility for visitors and spectators (e.g., viewing, seating, circulation) on upper floor.									seating,	
B.5.1		B18, B19, B20, B21	Remove temporarily stored boxes obstructing exit door (Note: Facility was not open and/or occupied at time of audit).	Exit doors, upper level. (typical)	NA	NA	Maintenance Required				
	Clear width at 845 mm is suitable for existing condition. Panic push bar and D-pull hardware is provided. Clear width is reduced to less than 800 mm at panic push bar height.		No upgrades are recommended for short term. Generally, exits would have limited public use.								
	Note: 850 mm (min) clear width meets National Building Code requirement. 860 mm (min) is recommended as best practice.										
B.5.2	Exit door: Level access is provided. Suitable clear width is provided at 850 mm, however, it is reduced to only 773 mm mm clear width at panic push bar height. Door glazing is mounted too high (lower edge), for users of mobility aids. Interior lobby area and floor space is well maintained.	B22, B23, B24	No upgrade is recommended at this time. Coordinated upgrades are required for the facility as a whole if it is determined that all exit doors will be upgraded over time. Refer to Section D, for review of exits related to Curling Rink.	Secondary entrance / exit (upper level).	NA	NA	Facility Management Review				
							Cost Summary	\$0.00	\$0.00	\$0.00	
							Total Cost B.5.0		\$0.00		





		Photo		Cost per Additional	Bud	Budget Allowance (\$)					
Ref#	Accessibility Issue	Ref.	Recommendation(s)	Location(s)	Unit	# of Units	Comment	P1 Short-Term	P2 Medium-Term	P3 Long-Term	
B.6.0	B.6.0 RAMPS										
General Comments	None provided at this location.										
						(Cost Summary	\$0.00	\$0.00	\$0.00	
							Total Cost B.6.0				





		Photo	Photo Recommendation(s) Location(s) Unit # of Units	Additional	Buc	: (\$)				
Ref #	Accessibility Issue	Ref.	Recommendation(s)	Location(s)	Unit	# of Units	Comment	P1 Short-Term	P2 Medium-Term	P3 Long-Term
B.7.0	STAIRS & STEPS									
General Comments		of 180 mm i	P) main exit stairs are provided, referred to as Stair #1 s typical and suitable (Note: measurements were sam a Section D of this report.			•	•		circulation stair	between
B.7.1		B26, B28, B29, B30, B31, B32	Provide new handrails at 860 to 920 mm high (e.g., including required extensions, with suitable returns to the wall or floor) on top and bottom landings. Ensure suitable grasping dimension 30 to 40 mm (max). Confirm all handrail requirements as part of detailed design.	Stair #1 and #2.	\$5,000.00 Cash Allowance	2	Cash Allowance Recommended	\$5,000.00		
B.7.2		B26, B28, B29, B30, B31	Upgrade stair tread nosings, with colour contrasted,, slip resistant nosings (50 mm depth minimum, extending full width of each tread). Based on level of use, upgrade is considered a higher priority.	Stairs: Entrance Lobby; Exit Stairs (east & west sides).	\$5,000.00 Cash Allowance \$30.00 per tread (+/-)	60 stair treads (+/-)	Maintenance Required	\$1,800.00		
B.7.3	Tactile Warning Surface Indicators (TWSI): None provided at top landings.	B25, B30	Install TWSI's at top landings of exit stairs. Based on level of use, upgrade is considered a higher priority.	Stair #1 and #2.	\$1,500.00 ea.	2		\$3,000.00		
							Cost Summary	\$9,800.00	\$0.00	\$0.00
							Total Cost B.7.0		\$9,800.00	





		Photo			Cost per		Additional	Buc	lget Allowance	e (\$)		
Ref#	Accessibility Issue	Ref.	Recommendation(s)	Location(s)	Unit	# of Units	Comment	P1 Short-Term	P2 Medium-Term	P3 Long-Term		
В.	B.8.0 ELEVATORS, LIFTS & ESCALATORS											
General Comme	nts	•	vator upgrade may not be considered feasible or higher ay be a higher priority recognizing level access is prov		mobility aids (e	.g., scooters a	nd power wheelch	airs) as identifi	ed in this repor	t.		
B.8.1	Elevator Provision: Currently, no elevator access is provided between both floor levels.		Conduct feasibility study / analysis to determine feasibility of ugrades to all areas of this facility, including elevator provision. This would then determine options for other required accessibility upgrades (e.g., Curling Rink access, washrooms and change rooms).	Throughout interior.	\$10,000.00 Cash Allowance (study)	NA	Detailed Study Required	\$10,000.00				
B.8.2	Elevator Provision: No elevator is provided at this location to access lower level (basement).		Consider installation of a full size elevator or alternatively, an accessible lift (if required due to structural or space constraints), to provide access to the lower floor and amenities. This can be coordinated if major capital renovations are being considered to make the facility fully accessible (e.g., through future expansion or additions etc.). Suitable space will have to be located for elevator. Short term: Provision of a stair chair lift of vertical platform lift may be a consideration for short term upgrade.	NA	\$200,000.00 Cash Allowance (minimum) Detailed study and design required	1	Major Capital Upgrade Consideration			\$200,000.00		

Cost Summary	\$10,000.00	\$0.00	\$200,000.00
Total Cost B.8.0	4	S210,000.00	





			Photo		Cost per	# of Units	Additional	Budget Allowance (\$)				
Ref #		Accessibility Issue	Ref.	Recommendation(s)	Location(s)	Unit	# of Units	Comment	P1 Short-Term	P2 Medium-Term	P3 Long-Term	
Е	B.9.0 Washroom Facilities											
Genera Comm	Two sets of separate Men's and Women's multi-occupancy washrooms are provided on main floor, level 1. Washrooms are identified as accessible through door mounted signage at entrances, which also includes the International Symbol of Accessibility, however, all existing washrooms are not accessible. Change Room Washrooms (Lower Level): For issues related to washroom facilities in Change Rooms, refer to Section D of this report.									th also		
B.9.1			B33, B34, B37	Short term: In lieu of renovating two washrooms to provide accessibility, provide a new universal washroom for public. Convert existing Men's washroom, which appears to be most suitable location. Upgrade identification signage. Note: Includes upgrade to entrance door to increase clear width to 860 mm (min) and provision of power door operator. Consider relocating entrance door to provide access directly off of entrance vestibule rather than short corridor where existing entrance is located.	Men's & Women's washrooms, 1st floor (adj. to main entrance).	\$25,000.00 Cash Allowance	NA	Facility Management Review	\$25,000.00			
B.9.2				Refer to B.9.1. Additional washroom accessibility upgrades to be considered if facility as a whole is extensively renovated and/or expanded etc. (e.g., additions).	Men's & Women's washrooms, 1st floor (adj. to secondary entrance).	NA	NA					





	Accessibility Issue	Photo Ref.	Recommendation(s) L		Cost per		Additional Comment	Budget Allowance (\$)		
Ref#				Location(s)	Unit	# of Units		P1 Short-Term	P2 Medium-Term	P3 Long-Term
B.9.3	General Comments: Existing washrooms marked as accessible are non-compliant due to stall dimensions and other features. Lavatories are not accessible, with no knee space provided below.		Remove International Symbol of Accessibility signage at all existing washrooms and identify as regular washrooms. Provide accessible washroom identification signage (e.g., braille / tactile) that is suitably mounted (e.g., latch side of door).	Men's & Women's washrooms, 1st floor (adj. to entrance)	\$1,500.00	4		\$1,500.00		
B.9.4	Directional Signage: General upgrade (short term).		If implemented, provide directional signage (at regular washroom location) to identify location of new universal washroom. Coordinate with B.9.1	Secondary entrance vestibule.	\$500.00	1		\$500.00		
							Cost Summary	\$27,000.00	\$0.00	\$0.00
						Total Cost \$27,000.00				











В1

Main entrance: Level access is provided at doorway but there is no accessible route provided to entrance. Limited clear width is provided. No power door operator is provided.



B2

View of entrance lobby and entrance to Manager's Office.



B

View of entrance lobby from Women's washroom area.



B4

Entrance to viewing and assembly area, upper level. Limited clear width. No power door operator provided. No door glazing.



B5

Information boards are typically mounted too high and posted information is cluttered. AED cabinet is mounted too high, with no cane detectable leading edge.



B6

Viewing and assembly area, upper level. Generally, furniture is flexible.







Viewing and assembly area, upper level, adjacent to Manager's Office. Generally, furniture is flexible.



View of viewing / assembly / dining area, upper level.



Approach to Manager's Office, upper level. Office was locked at time of audit.



View of viewing / assembly / dining area, upper level.



View of concession stand / bar and Pro-shop, upper level.



View of viewing / assembly / dining area, upper level.







Suitable clear width is provided at entry to Concession Stand / Bar and Pro-shop Area (upper level).



View of viewing / assembly / dining area, upper level.

08/07/2017



View of staff work area behind Concession Stand
/ Bar (upper level).



View of viewing / assembly / dining area, upper level.



View of Pro-shop area, upper level (adjacent to Concession Stand / Bar). Generally, no accessibility features identified (e.g., mounting heights for retail displays etc.).



18 View of exit doors, upper level. One exit door was temporarily obstructed due to placement of boxes.







Circulation door leading to washrooms and secondary entrance / exit (grade level).



Circulation door leading to secondary entrance / exit (grade level).



Secondary staff entrance / exit: Some glare observed.



Secondary staff entrance / exit: Level access is provided.



Secondary staff entrance / exit: Bottom edge of door glazing is mounted too high for users of mobility aids.



Secondary staff entrance / exit: View of interior lobby area and entrances to viewing / assembly area (upper floor).








View of approach to Stair #1 and secondary entrance / exit. No TWSI is provided at top landing.



Stair #1: No colour contrast is provided on stair tread nosings for users with a vision loss.

Handrails have large grasping surface / dimension.



Stair #1: View of landing area (lower level).

B27



Stair #1: Handrails have large grasping surface / dimension. No colour contrast is provided on stair tread nosings for users with a vision loss.



Stair #2: No colour contrast is provided on stair tread nosings for users with a vision loss.



Stair #2: No TWSI provided at top landing. No colour contrast is provided on stair tread nosings for users with a vision loss. Handrails have large grasping surface / dimension.







Stair #2: Handrails have large grasping surface / dimension. No colour contrast is provided on stair tread nosings for users with a vision loss.



Main Floor (adj. to entrance): Men's Washroom.
Identified as accessible through door signage but
it is not accessible.



Stair #2: No colour contrast is provided on stair tread nosings for users with a vision loss.

Handrails have large grasping surface / dimension.



Main Floor (adj. to entrance): Men's Washroom. Identified as accessible through door signage but it is not accessible.



Main Floor: Approach to Men's & Women's washrooms adjacent to main entrance.



Main Floor (adj. to entrance): Men's Washroom.

Identified as accessible through door signage but

it is not accessible.







Main Floor (adj. to entrance): Women's Washroom. Identified as accessible through door signage but it is not accessible.



Women's Washroom (adj. to entrance): Identified as accessible through door signage but it is not accessible. No accessible lavatory.



Women's Washroom (adj. to entrance): Identified as accessible through door signage but it is not accessible. Stall dimensions non-compliant.



Women's Washroom (adj. to entrance): Identified as accessible through door signage but it is not accessible.



Main Floor (adj. to secondary entrance):
Approach to Men's & Women's washrooms.



Main Floor (adj. to secondary entrance): Women's Washroom. Identified as accessible through door signage but it is not accessible.

B42







Main Floor (adj. to secondary entrance):
Women's Washroom. Identified as accessible through door signage but it is not accessible.



B46 Main Floor (adj. to secondary entrance):
Women's Washroom. Identified as accessible through door signage but it is not accessible.



B44 Main Floor (adj. to secondary entrance):
Women's Washroom. Identified as accessible through door signage but it is not accessible.



Main Floor (adj. to secondary entrance): Men's Washroom. Identified as accessible through door signage but it is not accessible.



Main Floor (adj. to secondary entrance):
Women's Washroom. Identified as accessible through door signage but it is not accessible.



Main Floor (adj. to secondary entrance): Men's Washroom. Identified as accessible through door signage but it is not accessible.







Main Floor (adj. to secondary entrance): Men's Washroom. Identified as accessible through door signage but it is not accessible.



Main Floor (adj. to secondary entrance): Men's Washroom. Identified as accessible through door signage but it is not accessible.



Main Floor (adj. to secondary entrance): Men's Washroom. Identified as accessible through door signage but it is not accessible.





SECTION C: Building Systems, Controls & Communications





C.1.0 GENERAL COMMENTS

Building Systems, Controls and Communications:

Key elements reviewed in this section include: Exterior and interior lighting, interior signage & wayfinding, emergency systems and public amenities.

The following summary observations were made at the time of the audit:

- a) Typically, interior lighting and fire alarm pull controls are mounted too high. Fire safety plans are posted at entrance / exit doors.
- (b) Generally, interior signage and wayfinding system is dated, with limited and/or no accessible design features integrated. Based on size of this facility, a comprehensive signage / wayfinding program is not expected.
- (c) No visual alarms for users with hearing loss were identified.
- (d) No accessible public amenities are typically provided at this location.







			Photo			Cost per		Additional	Bud	get Allowance	(\$)
Ref#		Accessibility Issue	Ref.	Recommendation(s)	Location(s)	Unit	# of Units	Comment	P1 Short-Term	P2 Medium-Term	P3 Long-Term
C	.2.0	Exterior Lighting									
C.2.1		Lighting Levels: Night time light levels were not reviewed as part of the scope of this project. To be validated by Facility Manager.		A formal review of exterior lighting conditions to be conducted by Facility Manager during night-time conditions.	Throughout exterior.	\$350.00 Cash Allowance (External Study)		Facility Management Review	\$350.00		
								Cost Summary	\$350.00	\$0.00	\$0.00
								Total Cost C.2.0		\$350.00	





		Photo			Cost per		Additional	Bud	get Allowance	(\$)
Ref#	Accessibility Issue	Ref.	Recommendation(s)	Location(s)	Unit	# of Units	Comment	P1 Short-Term	P2 Medium-Term	P3 Long-Term
С	3.0 Interior Lighting									
C.3.1	General: Lighting levels appeared to be suitable where they were observable at time of audit. Some areas were not illuminated at time of audit but suitable fixtures and task lighting options appeared to be in place.		No upgrades identified. Interior lighting conditions to be validated by Facility Manager (if required).	Various locations, throughout interior.	NA		Facility Management Review			
C.3.2	Lighting controls: Light switches are typically mounted too high at 1420 mm. (sampled at main entrance lobby)		1000 mm and upgrade to "rocker" style switches during future interior upgrades (and not to exceed	Various locations, throughout interior. Main Entrance vestibule. (sampled)	\$1,500.00	Varies	Facility Management Review			
							Cost Summary	\$0.00	\$0.00	\$0.00
							Total Cost C.3.0		\$0.00	





		Photo			Cost per		Additional	Bud	get Allowance	: (\$)
Ref#	Accessibility Issue	Ref.	Recommendation(s)	Location(s)	Unit	# of Units	Comment	P1 Short-Term	P2 Medium-Term	P3 Long-Term
C.4	.0 Interior Signage & W	AYFIN	NDING							
C.4.1	Signage system: Generally dated, limited and/or no accessibility features provided. No accessible room identification signage was identified. Some room identification/directional signage is too small (e.g., for washrooms). Some posted information signs are temporary and may cause visual clutter (e.g., entrance lobby). Room identification signage is typically decals pasted on walls and is not effective due to limited colour contrast in some areas (e.g., Pro-Shop, upper level). International Symbol of Accessibility identifies washrooms as accessible when they are not.	C2, C3, C4	Conduct a detailed and coordinated signage & wayfinding study for all facilities, City-wide, based on accessibility audit findings for the portfolio as a whole. Implement interior signage upgrades according to requirements of current Accessibility Design Guidelines/standards & best practices. City should develop formalized Guidelines and strategies (e.g., use of pictograms, colour contrast, print size etc.). Detailed Study and Review is required prior to implementation to ensure consistency. Upgrades should be prioritized for higher use public areas and amenities (e.g., washrooms). Existing signage system can be upgraded over the long term as areas of the facility are renovated. Based on size of facility, no cash allowance is recommended for a study/review related to this facility. No cash allowance specific to signage implementation is recommended at this time.	Throughout interior.	NA	NA	Facility Management Review			
	•	•					Cost Summary	\$0.00	\$0.00	\$0.00
							Total Cost C.4.0		\$0.00	





		Photo			Cost per		Additional	Bud	get Allowance	(\$)
Ref #	Accessibility Issue	Ref.	Recommendation(s)	Location(s)	Unit	# of Units	Comment	P1 Short-Term	P2 Medium-Term	P3 Long-Term
C.5.0	EMERGENCY SYSTEMS	- Firi	E & LIFE SAFETY ISSUES							
General Comments	A fire alarm system was identified for this	s facility, v	vith fire pull stations provided at key locations.							
C.5.1	Fire alarm pull stations: Typically mounted too high for reach by users of mobility aids, at 1420 mm or higher. (Sampled at main entrance lobby).		Lower fire alarm pull station controls that are provided along accessible routes, as interior upgrades are implemented over time. Patch and repair previous mounting locations. No Cash Allowance is identified at this time.	Various locations, throughout interior.	\$1,500.00 ea.		Facility Management Review			
C.5.2	Visual alarms: None provided for users who are Deaf.		Integrate and coordinate installation of visual alarm strobes to accommodate users who are deaf (assumed existing system can be adapted). Placement of visual alarms to be determined based on detailed review of current alarm system. To be validated by Facility Manager if existing system can be upgraded. No Cash Allowance is identified at this time. To be coordinated if upgrades implemented (e.g., prioritized and costed as part of new universal washroom if provided).	Throughout interior.	NA	NA	Detailed Study Required			





		Photo			Cost per		Additional	Bud	get Allowance	: (\$)
Ref#	Accessibility Issue	Ref.	Recommendation(s)	Location(s)	Unit	# of Units	Comment	P1 Short-Term	P2 Medium-Term	P3 Long-Term
C.5.3	Evacuation procedures: None formally identified during audit for users with disabilities. Users of mobility aids generally have access to upper level only at this time. Fire & Life Safety: No posted plan was identified, specifically referencing accessibility. Plans appear to be strategically posted. Lower level exits from Curling Rink and enclosed viewing areas are typically not provided on an accessible route. Stair access only is provided between upper and lower levels.		City and Facility Manager to validate formal emergency evacuation policies, procedures and practices at this location, including means of egress for users of mobility aids and people with varying disabilities. Direct access to grade level is potentially provided from upper level only, through main and secondary exits. Provide Staff Training and Awareness as required, over both the short and long terms. Note: Coordinate training with development of internal policies and related procedures. Coordinate and Consult with City Fire Department / personnel.	Throughout interior.	NA	NA	Policy / Practice / Procedure Review			
C.5.4	Automated external defibrillator (AED) cabinet: Some safety equipment is not mounted at an accessible height and location. Projection from wall is a potential bumping hazard for users with a vision loss.	C5	Lower AED cabinet and/or provide wing-walls for cane detection and to prevent potential bumping hazards. Ensure operating hardware is provided at accessible height. Ensure clear floor space is provided adjacent for use and approach by users of mobility aids.	Upper Level, main entrance (interior doorway).	NA	NA	Maintenance Required			
C.5.5	Fire Extinguishers: (wall-mounted) Fire extinguisher projects from wall, however, it is not a bumping hazard.	C3	Upgrade to newer models that do not project when replacement is required over time. Prioritize for highest use accessible routes. Refer to OVAL product specifications: http://ovalfireproducts.com/ada_requirements_for_fire_extinguisher_installation/	Upper Level.	NA	NA	Facility Management Review			





		Photo			Cost per		Additional	Budget Allowance (\$)		
Ref#	Accessibility Issue	Ref.	Recommendation(s)	Location(s)	Unit	# of Units	Comment	P1 Short-Term	P2 Medium-Term	P3 Long-Term
C.5.6	Exiting (lower Level): No level access is provided to exterior at Emergency Exits from lower level. Short steps or transitions are provided from interior to exterior, typically 100 to 200 mm or higher.	C8, C9	During short term, upgrade colour contrast on steps where it has faded (e.g., yellow painted nosings). Over the longer term, coordinate upgrades if other accessibility improvements are made (e.g., elevator access between upper & lower levels) and related to providing ramped or sloped access at exit door locations with broader evacuation plan / strategies proposed for this location. At least one exit on each side should be upgraded. To be validated by Facility Manager. No Cash Allowance is identified at this time. detailed design & review is required.	Various Emergency Exit locations (lower level)	NA	NA	Detailed Study Required			
							Cost Summary	\$0.00	\$0.00	\$0.00
							Total Cost C.5.0		\$0.00	





		Photo			Cost per		Additional	Bud	get Allowance	(\$)
Ref #	Accessibility Issue	Ref.	Recommendation(s)	Location(s)	Unit	# of Units	Comment	P1 Short-Term	P2 Medium-Term	P3 Long-Term
С	.6.0 Public Amenities - Pu	IBLIC	TELEPHONES, DRINKING FOUNT	TAINS, ETC.						
C.6.1	Drinking Fountain: No accessible drinking fountain is provided. Note: Existing fountain was not in working order and is located in lower level which has stair access only.	C7	Provide at least one accessible fountain in facility (e.g., in main entrance lobby). No cash allowance is recommended at this time, since an existing Concession area is provided. Provision of water fountain does not appear to be a high priority for upper level usage.	Upper Level.	\$3,500.00 Cash Allowance	NA	Cash Allowance Recommended			
C.6.2	Accessible Vending Machines: None provided in an accessible area of this facility (e.g., Upper Level). Vending machine controls are not accessible, however, machine is located on lower level which is currently not accessible due to stair access only.	C7	City to consider provision of additional vending machines with accessibility features. Note: A vending machine is provided on 2nd floor, which does not have elevator access.	Upper Level.	NA	NA	Facility Management Review			
							Cost Summary	\$0.00	\$0.00	\$0.00
							Total Cost C.6.0		\$0.00	











Fire safety plans are provided adjacent to exits.

Information boards are typically mounted too high and posted information is cluttered. AED cabinet is mounted too high, with no cane detectable leading edge.



Fire safety plans are provided adjacent to exits. Identification and directional signage for washrooms is not accessible and not highly visible (e.g., limited colour contrast and mounted too high).



ldentification and directional signage for washrooms is not accessible and not highly visible (e.g., limited colour contrast and mounted too high).



Exterior entrance identification sign is worn / faded, with no accessibility features (e.g., large text / colour contrast etc.).



AED Cabinet: Bottom edge is not cane detectable for users with a vision loss, therefore projection from wall is a potential bumping hazard for users with a vision loss.



Typical fire pull and light switch are mounted too high for users of mobility aids.







Lower Level: Drinking fountain was not in working order and was not wall-mounted.

Vending machine controls are not accessible.



Exit from Curling Rink (typical): Stepped transition only.



Exit from Curling Rink (typical): Stepped transition only.





SECTION D: Special Facilities, Spaces & Environments





D.1.0 GENERAL COMMENTS

Special Facilities, Spaces and Environments:

This section reviews accessibility features related to:

- 1. Meeting Rooms & Assembly Areas;
- 2. Staff Offices;
- 3. Kitchens & Dining Areas; and
- 4. Curling Rink and Dressing & Change Rooms.

Due to limited accessibility features and amenities provided at this location as part of its original design and considering the age of this facility, extensive renovations are required to address current accessible design requirements. As a result, for many upgrades, detailed review and design is required and costing would require additional feasibility studies and/or analysis. No Cash Allowance is identified for some recommended upgrades as identified in this report.



- (a) Generally, both change room and washroom amenities (lower level) were not originally designed with accessibility in mind, and detailed design and upgrades are required. No elevator access is provided to change rooms which are located on lower level.
- (b) Manager's Office was locked at time of audit and interior was not reviewed. Based on visual inspection, entrance door appears to be typical, same as other doors at this location.
- (c) With no elevator access provided to the lower level, viewing & assembly area is not accessible to users of mobility aids.







					Cost per			Buc	lget Allowanc	e (\$)
Ref#	Accessibility Issue	Photo Ref.	Recommendation(s)	Location(s)	Unit	# of Units	Additional Comment	P1 Short-Term	P2 Medium-Term	P3 Long-Term
D.2.0	ASSEMBLY AREAS, ACT	TIVITY R	OOMS & MEETING ROOMS							
General Comments		•	s (upper and lower levels). No private meeting or actions a review of circulation related to the viewing areas	•			o-shop, located on	upper level.		
D.2.1		D10, D11, D33, D34	No immediate upgrades required unless full retrofit is implemented to provide elevator. City should consider developing protocols for provision of accommodations as required at alternate locations, for users with varying disabilities. Ensure staff are trained to provide accommodations immediately and based upon request. Furniture can be adjusted to increase clear width for circulation etc. As furniture is upgraded over time, provide accessible seating and table options. This includes seating with arm rests to allow for transfer from wheeled mobility aids.	Area (lower level).	NA	NA	Policy / Practice / Procedure Review			
D.2.2	Glazing: Viewing windows have lowered bottom edge for viewing from a seated position. No problems were identified.	D6, D33	No upgrades required.	Rink Viewing Areas (upper & lower levels).	NA	NA				





					Cost per			Buc	lget Allowanc	e (\$)
Ref#	Accessibility Issue	Photo Ref.	Recommendation(s)	Location(s)	Unit	# of Units	Additional Comment	P1 Short-Term	P2 Medium-Term	P3 Long-Term
D.2.3	Assistive Listening Device: None identified for the facility, through signage. No International Symbol for Hearing Loss pictograph was identified, to indicate the availability of an ALD or related equipment.		Consider providing a portable assistive listening device (e.g., with suitable # of receivers) and/or hearing loop system, for users with hearing loss, that is made available upon request. If portable, device may be suitable for use throughout facility and at other areas as well (e.g., Concession, Pro-Shop). For options, refer to the Better Hearing Solutions website: http://www.betterhearingsolutions.ca/	Throughout interior.				\$2,500.00		
							Cost Summary	\$2,500.00	\$0.00	\$0.00
							Total Cost D.2.0		\$2,500.00	-





					Cost per			Buc	lget Allowanc	e (\$)
Ref #	Accessibility Issue	Photo Ref.	Recommendation(s)	Location(s)	Unit	# of Units	Additional Comment	P1 Short-Term	P2 Medium-Term	P3 Long-Term
D.3.	0 KITCHENS, CAFETERIAS	8 & D INI	NG AREAS							
General Comments		tand & Bar", I	located on upper level of the facility, which has Kitche	en features in the	staff work area	s. Generally, o	riginal design did n	ot address an	y accessibility f	eatures /
D.3.1	Accessible counter: None provided on either public or staff side. Note: Existing counter top surface is for standing height use only at 920 mm high.	D2, D3, D4	Upgrade counter to provide a lowered, accessible service counter (on both public & staff sides of counter). Coordinate with other interior upgrades if implemented.	Concession stand / bar (upper level).	\$1,500.00	1	Detailed Study Required	\$1,500.00		
D.3.2	Dining Area: Floor space is generally open concept and flexible to accommodate portable seating and tables.	D2	Refer to Section B.	Concession stand / bar (upper level).	NA	NA	Detailed Study Required			
D.3.3	Kitchen: No accessible design features identified. No accessible sink, appliances (fridge/stove) or counter is provided.	D2, D3, D4	No upgrades are recommended in short term. No cash allowance identified at this time. When upgrading appliances in future, procurement to address accessible design requirements for any equipment that applies to this facility (e.g., fridge, stove, microwave, coffee machine etc.). Provide accommodations based upon request and to be determined on an ongoing basis. Note: It was assumed that the priority for upgrades over the short term would be for visitor's with disabilities since accessibility is very limited for this facility as a whole.	Staff Lunch Room, Room #1.	NA	NA				
		•			•		Cost Summary	\$1,500.00	\$0.00	\$0.00
							Total Cost D.3.0	_	\$1,500.00	





					Cost per			Bud	lget Allowanc	e (\$)
Ref #	Accessibility Issue	Photo Ref.	Recommendation(s)	Location(s)	Unit	# of Units	Additional Comment	P1 Short-Term	P2 Medium-Term	P3 Long-Term
D.	4.0 Office Environments	3								
General Comme			I floor space for circulation by users of wheeled mobi	lity aids, however	, accommodati	ons would nee	d to be made with e	existing furnitu	re (e.g., could	be re-
D.4.1	Offices and Work Related Areas: The Manager's office was locked at time of audit. Interior was not reviewed. Assumed that Maneuverability is typically limited with the need to reconfigure furniture/layout to provide any future accommodations for users of mobility aids. Typical furniture is not accessible, including work surfaces and/or counters/sinks that may be available.	D1	If required, develop a City-wide Policy that allows Staff accommodations to be made where no existing accessibility provisions are included (e.g., narrow aisles that limit wheelchair & scooter maneuverability) or there are temporary barriers. Policy can also address how future upgrades of staff amenities or furniture procurement (e.g., systems furniture, tables, whiteboards, phones, storage areas and seating etc.) can take accessibility issues into consideration. No cash allowance is recommended at this time.	Manager's Office (upper level).	NA	NA	Policy / Practice / Procedure Review			
D.4.2	Door clear width: Clear door width, 810 mm minimum (or 860 mm min recommended). Appears to be a wider door (not measured). However, knob door hardware is not accessible. Note: 850 mm (min) clear width meets National Building Code requirement.		No upgrade recommended at this time. Provide lever door hardware if requested as a staff accommodation. If required, provide increased clear width at entrance when office is upgraded in future and/or to provide staff accommodation if requested. No cash allowance is recommended at this time.	Manager's Office (upper level).	\$500.00	Varies	Facility Management Review			
							Cost Summary	\$0.00	\$0.00	\$0.00
							Total Cost D.4.0		\$0.00	





					Cost per			Buc	lget Allowanc	e (\$)
Ref #	Accessibility Issue	Photo Ref.	Recommendation(s)	Location(s)	Unit	# of Units	Additional Comment	P1 Short-Term	P2 Medium-Term	P3 Long-Term
D.	5.0 Curling Rink Facilit	TES								
D.5.1		D12, D13	No upgrade is recommended at this time. To be coordinated if other extensive upgrades are implemented to provide access to lower level. Note: Provide increased clear width at entrance, with accessible door hardware, when space is upgraded in future or prioritize based on requested staff / public accommodations, including power door operator provisions (if required).	Entrances #1 & #2. Curling Rink (lower level).	NA	2	Cash Allowance Recommended	\$7,500.00		
D.5.2		D14, D15, D17, D21	No upgrade is recommended at this time. To be coordinated if other extensive upgrades are implemented to provide access to lower level. Note: Carpeted centre aisle is 1200 mm wide or less. Aisle along window wall is 1900 mm wide. Typical aisles along perimetre of curling rink, leading to exit doors are narrow, at less than 1200 mm.	Curling Rink (lower level).	NA	NA	Facility Management Review			





		Photo Cost per Accessibility Issue Photo Recommendation(s) Location(s) Unit # of Unit			Cost ner			Budget Allowance (\$)		
Ref #	Accessibility Issue		# of Units	Additional Comment	P1 Short-Term	P2 Medium-Term	P3 Long-Term			
D.5.3	General: Accommodations for users with disabilities.		Staff to provide accommodations as requested. Coordinate with ongoing staff customer service training, conducted for recreation facility staff on an ongoing basis.	Throughout facility.	NA		Staff Training / Awareness			
							Cost Summary	\$7,500.00	\$0.00	\$0.00
							Total Cost D.5.0		\$7,500.00	





			Cost	Cost per			Budget Allowance (\$)			
Ref #	Accessibility Issue	Photo Recommendation(s) Location(s) Unit # of Units		Additional Comment	P1 Short-Term	P2 Medium-Term	P3 Long-Term			
D.6	d.6.0 Dressing & Change Rooms									
General Comment	There are two (2) Change Rooms provided on the lower level (basement), adjacent to assembly and viewing area for the Curling Rink. Generally, both changing room and washroom amenities (lower level) were not originally designed with accessibility in mind, and detailed design and upgrades are required. No elevator access is provided to change rooms which are located on lower level.									
D.6.1	Entrances: Door clear width: Clear door width, 810 mm minimum (or 860 mm min recommended). Clear door width is too narrow at 750 mm. D-pull and push plate door hardware is typical and suitable. No power door operators are provided. Note: 850 mm (min) clear width meets National Building Code requirement. Change Rooms / Washrooms / Locker Rooms:	D24, D25, D26, D27,	Refer to B.8.1 re: feasibility study. No upgrades are recommended for typical change rooms at this time recognizing there is no elevator access between floor levels. Interior layout and configuration generally requires full retrofit for accessibility. Detailed design and review required to upgrade any existing change room to be fully compliant. This will include widening entrance doors and installing power operators, expanding and upgrading the washroom facilities, and creating new fully accessible roll-in shower facilities. No upgrades are recommended for change rooms and interior amenities at this time.	Change Rooms #1 to #7.	NA	NA	Detailed Study Required			
	Interior floor space is generally limited for circulation. No accessibility features are identified. Toilet stall dimensions are very limited. Typical benches, hangers, and any shelving were not designed for accessibility. No accessible lockers identified.	D28, D29, D30, D36, D37, D38, D39	Note: Based on occupancy and detailed understanding of level of use. It may not be feasible to provide upgrades at this location, due to the age of the facility and overall limited provision of accessibility features throughout. It may be more practical to coordinate and facilitate use of other City facilities to address accessibility needs at this time (if available).				Cost Summary	\$0.00	\$0.00	\$0.00
							Total Cost D.9.0	\$0.00	\$0.00 \$0.00	Φ υ.υυ











Manager's Office (upper level): Door clear width and knob door hardware is not accessible.



Serving Bar and Kitchen (upper level): No lowered, accessible counter is provided.

D2



Serving Bar and Kitchen (upper level): View of entrance area with suitable clear width for users of mobility aids.



Concessions / Bar and Kitchen (upper level): Typical interior floor space and configuration.



Curling Rink Viewing Level (accessed from Lower Level): View of floor space provided.



Curling Rink Viewing Level (accessed from Lower Level): View of floor space provided.

D6



D4





D7

Curling Rink Viewing Level (accessed from Lower Level): View of floor space provided.



D10

Curling Rink Viewing Area (lower level): View of floor space provided.



Curling Rink (accessed from Lower Level): Level access at entry #1 and suitable clear door width is provided for an existing condition, however, no elevator access is provided to this level.



D11

Curling Rink Viewing Area (lower level): View of tables and bench seating.



D9 Entrance, Curling Rink (accessed from Lower Level): Level access at entry #1 and suitable clear door width is provided for an existing condition, however, no elevator access is provided to this level.



Curling Rink (accessed from Lower Level): Level access at entry #2 and suitable clear door width is provided for an existing condition, however, no elevator access is provided to this level.







Curling Rink (accessed from Lower Level): Level access at entry #2 and suitable clear door width is provided for an existing condition, however, no elevator access is provided to this level.



Curling Rink (accessed from Lower Level):
Entrance from viewing area and aisle at rear of ice surface.



Curling Rink (accessed from Lower Level):
Central aisle does not have space to turn around for users of mobility aids.



D16 Exit from Curling Rink: Typically stepped with no accessible route.



Curling Rink (accessed from Lower Level): Aisle at side is not accessible due to limited clear width.



D18 Exit from Curling Rink: Typically stepped with no accessible route.







Curling Rink: View of rink surface which was under maintenance.



Entrance to curling rink from viewing area.



Curling Rink: Typical aisle clearances around ice surfaces.



Men's Changeroom (Lower Level): No accessibility features identified. No elevator access is provided to lower level. Entrance clear width is too narrow.



Men's Changeroom (Lower Level): No accessibility features identified. Door clear width is typically too narrow with knob door hardware.



Men's Changeroom (Lower Level): View of locker room.



D22





Men's Changeroom (Lower Level): Existing locker room layout.



Men's Changeroom (Lower Level): Existing locker room layout.



Men's Changeroom (Lower Level): Vanity and bench seating.



Men's Changeroom (Lower Level): Washroom stall layout / configuration.



Men's Changeroom (Lower Level): Washroom stall layout / configuration.



Men's Changeroom (Lower Level): Washroom stall layout / configuration.







Concession / Serving Window (lower level):
Serving counter is mounted at standing height.
Space appeared to be under renovation.



Lower Level: Drinking fountain was not in working order and was not wall-mounted.

Vending machine controls are not accessible.



Viewing & Assembly Areas (lower level): No elevator access is provided to lower level.

D33

D36



Women's Changeroom (Lower Level): No accessibility features identified. No elevator access is provided to lower level.



Women's Changeroom (Lower Level): Entrance door clear width is too narrow.



Women's Changeroom (Lower Level): View of entry corridor to interior spaces.







Women's Changeroom (Lower Level): Existing locker room layout.



Women's Changeroom (Lower Level): Vanity and bench seating.



Women's Changeroom (Lower Level):
Washroom stall layout / configuration.







Yellowknife Public Library

FOR STAFF REVIEW D1 - February 2018

Prepared for:



Prepared by:



SPH Planning & Consulting Ltd 113 Miranda Avenue Toronto, ON M6B 3W8



Table of Contents

	Introduction	2		
	Facility Audit Summary	4		
	Site Mapping & Floor Plans	5		
	Barrier Removal Action Plan	6		
	Section A: Exterior Environments	A1	Section C: Building Systems, Controls and Communication	ons (
A.1.0	General Comments	A2	C.1.0 General Comments	С
A.2.0	Site & Building Signage	A3	C.2.0 Exterior Lighting	С
A.3.0	Public Transportation – Transit Stops and Shelters	A4	C.3.0 Interior Lighting	С
A.4.0	Parking and Passenger Loading Zones	A5	C.4.0 Interior Signage and Wayfinding	С
A.5.0	Exterior Pedestrian Routes	A6	C.5.0 Emergency Systems - Fire and Life Safety Issues	C
A.6.0	Ramps	A7	C.6.0 Public Amenities - Public Telephones, Drinking Fountains	C
A.7.0	Stairs and Steps	A9	C.7.0 Card Access Systems and Building Security Systems	C
A.8.0	Exterior Amenities and Street Furniture	A10	Section C Photos	c
	Section A Photos	A11		
	Section B: Interior Environments	B1	Section D: Special Facilities, Spaces and Environments	
B.1.0	General Comments	B2	D.1.0 General Comments	С
B.2.0	Building Entrances	В3	D.2.0 Assembly Areas, Activity Rooms and Meeting Rooms	
B.3.0	Main Reception Areas and Lobbies	В6	D.3.0 Libraries	
B.4.0	Interior Circulation Routes and Corridors	В8	D.4.0 Office Environments	
B.5.0	Doors and Doorways	B10	Section D Photos	
B.6.0	Ramps	B12		
B.7.0	Stairs and Steps	B13		
B.8.0	Elevators, Lifts and Escalators	B14		
B.9.0	Washroom Facilities	B17		
	Section B Photos	B19		





1.0 INTRODUCTION

This Barrier Removal Action Plan identifies all work and upgrades required to make the YK Library accessible, meeting the needs of all building users from a 'cross-disability' perspective. The overall goal of this project is to improve the level of accessibility experienced at this location by users with a broad range of disabilities. Accessibility compliance for this building was evaluated based on criteria established within the Ontario Building Code (OBC 2012, Section 3.8, including amendments for 2015), the Canadian Standards Association's "Accessible Design for the Built Environment" (B651-12, revised 2015) design standard, the AODA's Integrated Accessibility Standards Regulations (IASR) "Design of Public Spaces Standards" (Part IV.1, Accessibility Standards for the Built Environment), recognized "best practices" including the City of Calgary Accessibility Design Standards (2016) / BF Design Guide (2017), and the consultant's audit experience.

1.1 Report Organization

The Barrier Removal Action Plan is organized as a spreadsheet, following the headings used to describe a typical "journey sequence" a user might take, which is also used during the auditing process. This allows easy cross-referencing by municipal Staff and Facility Managers responsible for this location. The Action Plan consists of **four (4) Sections**:

- A: Exterior Environments
- **B: Interior Environments**
- C: Building Systems, Controls and Communications
- D: Special Facilities, Spaces and Environments

For each Section, detailed recommendations are provided to remove barriers and address any accessibility issues identified during the audit process. Priorities for removing barriers related to specific building elements and the location of barriers are also identified. Finally, estimates for removing barriers, based on the number of units involved or 'quantity', are identified to establish a detailed barrier removal budget for each section. Costing estimates reflect 2017 dollars and the Consultant's experience with similar building types and knowledge of existing pricing in today's construction market. Additionally, cost data for the Canadian construction industry was referenced as required to provide accurate estimates, based on Hanscomb's "Yardsticks for Costing" (current edition).

2.0 ESTABLISHING PRIORITIES

Priorities for barrier removal and prevention are identified based on the Consultant's professional opinion and experience. Generally, priorities reflect a variety of criteria to ensure a cross-disability approach is applied to each barrier removal activity. This approach recognizes that there were different types of barriers identified at this location that affect different types of disabilities. Priorities are important to provide a baseline for strategically removing barriers in the most cost effective ways. Overall, recommendations for barrier removal at this location are based on the following "high, medium and low" priority rating scale:

Priority 1 (Short-Term): Items giving immediate concern for safety or a significant barrier that requires prompt attention. Generally relates to a building code issue as well as actions that have minor cost implications (e.g., temporary obstructions, maintenance issues).

Time period for implementation: 0 to 2 Years

Priority 2 (Medium-Term): Essential items required to provide an acceptable level of access for persons with disabilities, and to be completed within the short term (e.g., highly used items). Generally relates to actions that need to be implemented as soon as it is practical.

Time period for implementation: 3 to 6 Years

Priority 3 (Long-Term): Items of best practice (e.g., Guidelines & CSA) and/or to be implemented when relevant area/element of the building is renovated, maintained, or upgraded. Often refers to actions that require significant structural alterations and construction costs, which would only be possible to implement over a long-term works schedule.

Time period for implementation: 7 to 10 Years

This priority rating scale is designed as a framework only, for assisting with the implementation decision-making process. Overall, this scale should not be viewed as a 'rigid' evaluation tool, recognizing many priorities are very subjective in nature – what may be a considered a high priority for removing barriers related to one type of disability may not be seen as a high priority for another type.





3.0 BUDGET SUMMARY

Preliminary budget estimates for this location, itemized for each Accessibility Audit Report Section, are summarized as follows:

Section	Cost		
A. Exterior Environments	\$68,750.00		
B. Interior Environments	\$162,750.00		
C. Building Systems, Controls & Communications	\$12,850.00		
D. Special Facilities, Spaces & Environments	\$51,150.00		
Total Cost	\$295,500.00		

Preliminary budget estimates for this location, according to priority levels for each Accessibility Audit Section, are summarized as follows:

Section	Priority 1	Priority 2	Priority 3
A. Exterior Environments	\$36,250.00	\$7,500.00	\$25,000.00
B. Interior Environments	\$82,250.00	\$10,500.00	\$70,000.00
C. Building Systems, Controls & Communications	\$5,350.00	\$7,500.00	\$0.00
D. Special Facilities, Spaces & Environments	\$16,150.00	\$25,000.00	\$10,000.00
Total Cost	\$140,000.00	\$50,500.00	\$105,000.00

4.0 Additional Comments

The following Barrier Removal Action Plan provides a detailed overview of accessibility issues to be addressed at this location, individual priorities and preliminary cost estimates for each building or site element reviewed during the audit.





FACILITY AUDIT SUMMARY



Date of Audit:

July 2017

Name of Auditor(s):

Shane Holten

Facility Information

Name:	Yellowknife Library (Centre Square Mall)
Туре:	Library
Contact Person:	Dave Hurley
Address:	5022 49th Street, 2nd Floor
Date of Construction:	1990 (original occupancy, Centre Square Mall)
Number of Floor(s):	1
Gross Floor Area (GFA) or Square Footage:	Unknown
General Layout & Configuration:	Staff Offices, Information Desks, Meeting/Assembly Rooms, Book Stacks, Quiet Reading Areas and Public Washrooms.

Accessibility Information

Estimated # of Total Parking Spaces:	Unknown - Parking Garage was locked at time of audit. To be validated by Facility Manager.
Number of Accessible Parking Spaces:	Unknown - Parking Garage was locked at time of audit. At least one (1) accessible space is available for on-street parking.
Total # of Entrance(s):	2 (street level)
Total # of Accessible Entrance(s):	2 (street level)
Number of Public Entrance(s):	1 (off of elevator lobby)
Number of Staff Entrance(s):	1 (same as public, off of elevator lobby)









SITE MAPPING + FLOOR PLANS

1. Exterior Mapping: YK Library

2. Floor Plans: YK Library









Building Exit

Stair or Step(s)

Pedestrian Route

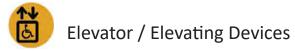
Parking Lot

Accessible Entrance or Exit with Power Door Operator (PDO)

Non-Accessible Entrance or Exit

Accessible Parking Spaces

R Reception





Accessible Seating Spaces































City of Yellowknife

Title:

Legend

Prepared by:



Project Name:

Accessibility Audit

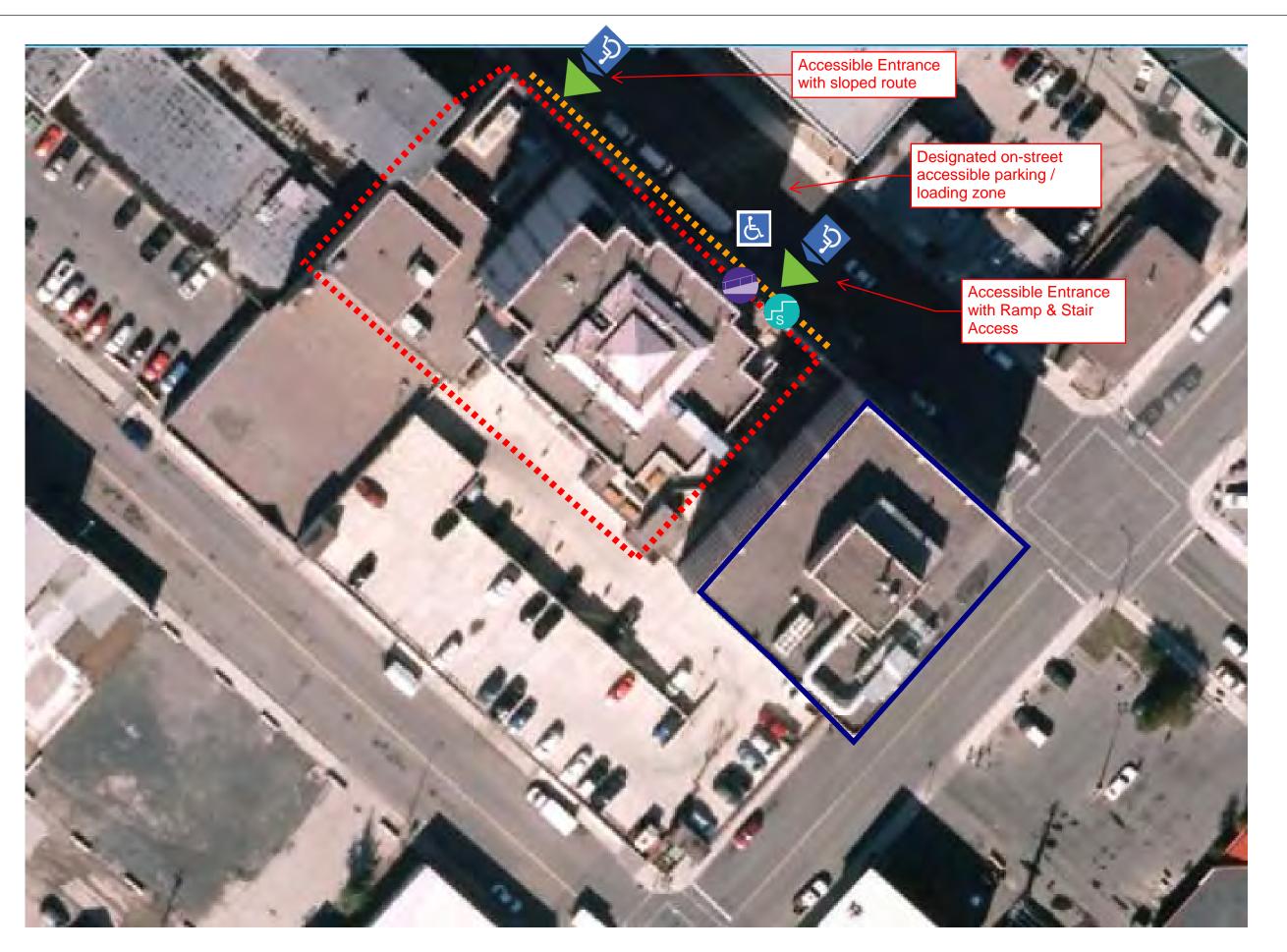
Project #:

CoYK-010517

Date:

Sheet:

L-1





Facility:

Public Library

Address:

2nd Floor, 5022 49 St, Yellowknife, NT X1A 3R8

Title:

Site Plan

Ref North N.T.S

Prepared by:



Project Name:

Accessibility Audit

Project #:

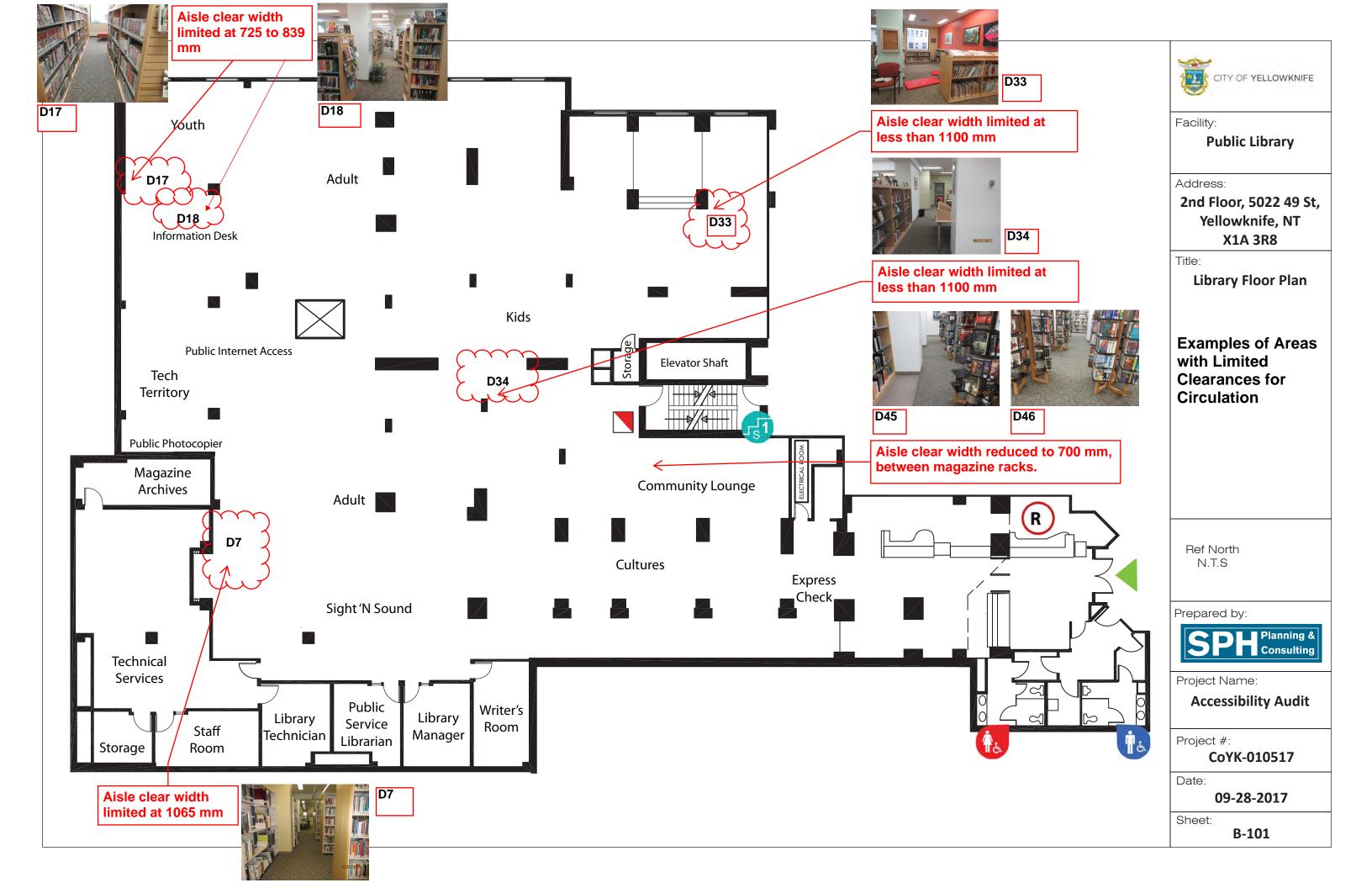
CoYK-010517

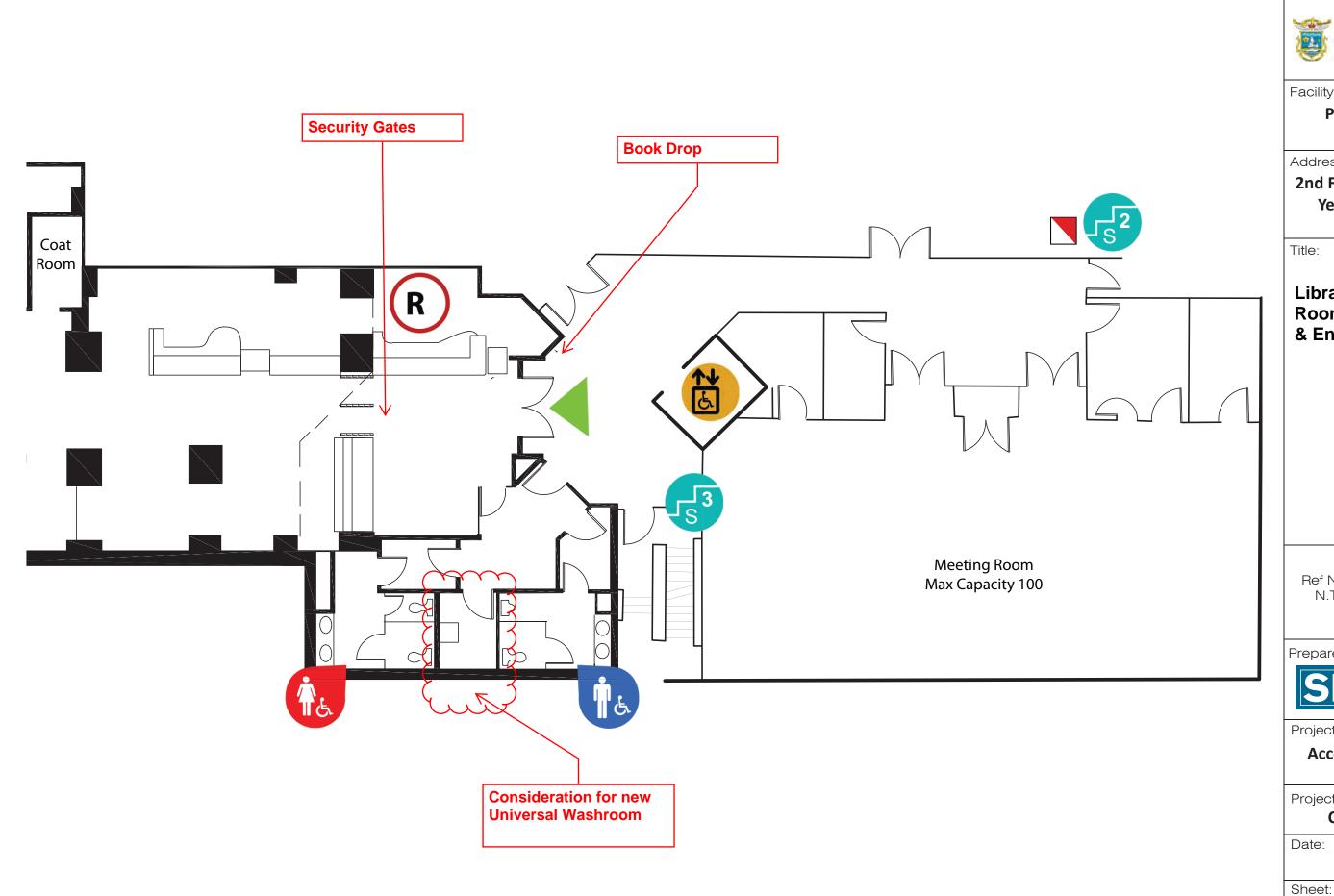
Date:

09-28-2017

Sheet:

A-101







Facility:

Public Library

Address:

2nd Floor, 5022 49 St, Yellowknife, NT X1A 3R8

Library Meeting Room, Washroom & Entrance Details

Ref North N.T.S

Prepared by:



Project Name:

Accessibility Audit

Project #:

CoYK-010517

09-28-2017

B-102



BARRIER REMOVAL ACTION PLAN

Section A: Exterior Environments

Section B: Interior Environments

Section C: Building Systems, Controls & Communications

Section D: Special Facilities, Spaces & Environments









A.1.0 GENERAL COMMENTS

Exterior Environments:

Key elements reviewed in this section include: site and building identification and information signage; parking; exterior pedestrian circulation routes; and street furniture / public amenities.

The following summary observations were made at the time of the audit:

- (a) On-street accessible parking was identified. However, the number of spaces is not clearly identified by pavement markings. Curb is painted blue to mark accessible parking area and/or drop off zone, which extends across the front facade of the facility, adjacent to one of the mall entrances where ramp access is provided.
- (b) The underground parking garage was not reviewed at the time of the audit. Interior entrance from elevator lobby was secured. Provision of accessible parking spaces was not identified in underground parking garage.
- (c) Building identification (e.g., address sign at one entrance is not legible from a distance), informational and directional signage is typically limited and/or dated. Library identification decals mounted on glazing of one entrance are too small. Generally, no consistent accessible design features for exterior signage was identified.
- (d) Generally, no consistent provision of accessible seating or rest areas was identified throughout exterior.
- (e) Overall, exterior pedestrian route / public sidewalk (49th Street) and surfaces were in very good to excellent condition and no major problems were identified.







					Cost per			Buc	lget Allowance	e (\$)
Ref#	Accessibility Issue	Photo Ref.	Recommendation(s)	Location(s)	Unit	# of Units	Additional Comment	P1 Short-Term	P2 Medium-Term	P3 Long-Term
General			ent, mounted on front façade of this facility. Refer to P	hotos A2 and A22	2. Overall, desi	gn of exterior	signage and applic	cation of acces	sible design pri	nciples is
Comments	inconsistent for exterior signage.									
A.2.1	Signage: Site and building identification signage provision appears to be suitable, mounted on building facade above main entrances. Text is typically white colour, which contrasts well with dark background colour.	·	Based on existing condition of facility, upgrade is not considered a high priority or immediate need unless exterior renovations are undertaken. When upgrading exterior in future, provide new building and site identification signage, that is clearly visible and prominent, viewable when approaching from east or west sides along Albert Street, and with full accessibility features integrated.	Main entrances, 49th Street.	NA	Varies	Facility Management Review			
A.2.2	Signage: Address identification signage appears small and is difficult to locate due to limited colour contrast (e.g., black text) when compared to glass mounting surface and due to reflection issues. Accessible entrances with power door operators are not clearly marked with International Symbol of Accessibility (ISA) decals.	A20	Provide additional building identification and address signage options. Consideration for overhead, projecting signage on side walls or façade of building that allows legibility when approaching building along public sidewalk. Provide new decals for Library entrance identification, including larger print, stronger use of colour contrast etc., for visibility and reading from sidewalk / approach areas. Provide ISA decals on all accessible entrances equipped with power door operators (both sides of glazing).	49th Street.	\$5,000.00	Varies 2 entrance locations (minimum)	Cash Allowance Recommended	\$5,000.00		
							Cost Summary	\$5,000.00	\$0.00	\$0.00
							Total Cost A.2.0		\$5,000.00	





		D 1 1			Cost per n(s) Unit # of Units			Budget Allowance (\$)				
Ref#	Accessibility Issue	Photo Ref.	Recommendation(s)	Location(s)		# of Units	Additional Comment	P1 Short-Term	P2 Medium-Term	P3 Long-Term		
A.3.0	Public Transportati	0N - T I	RANSIT STOPS & SHELTERS									
A.3.1	Not applicable. Not part of the scope	of this proje	ect.									
						(Cost Summary	\$0.00	\$0.00	\$0.00		
							Total Cost A.3.0		\$0.00			





		.			Cost per			Buc	dget Allowance	∋ (\$)
Ref#	Accessibility Issue	Photo Ref.	Recommendation(s)	Location(s)	Unit	# of Units	Additional Comment	P1 Short-Term	P2 Medium-Term	P3 Long-Term
A.4.0	Parking & Passenger	R LOAD	ING ZONES							
General Comments	On-street accessible parking was ide	ntified. Hov	ved at the time of the audit. Interior entrance from elevance wever, the number of spaces is not clearly identified by entrances where ramp access is provided.							ross the front
A.4.1	Provision & Design: Accessible spaces are not designed to meet current standards (e.g., pavement markings, access aisle provision and signage).		To be validated by Facility Management. A Cash Allowance is identified, assuming some upgrades are required related to designating additional spaces, providing pavement / access aisle markings and other required signage etc. Facility Management to confirm formal count of parking space provisions. Reconfigure existing accessible parking spaces to incorporate suitable access aisles and dimensions. Ensure accessible spaces are provided as close as possible to elevator lobby entrance. Link new access aisles to a clearly marked, safe, and continuous accessible route with level transitions as required leading to main entrance.	Parking Garage.	\$10,000.00 Cash Allowance	Varies	Detailed Study Required	\$10,000.00		
A.4.2	On-street Parking Provision & Design: Post mounted signage is provided to designate on-street accessible parking space(s). Curb is also painted blue, however, paint has faded, No curb ramp was identified, to provide access between street level and public sidewalk. Appears users would have to travel along roadway.	A1	Designate additional on-street accessible parking adjacent to entrance with level access provided, when recommended accessibility upgrades for this entrance are implemented as identified in this report (e.g., Coordinate with signage upgrade related to Ramp at other entrance, to direct users to alternate accessible entrance). Upgrade curb painting as part of ongoing maintenance. Refer to previous Cash Allowance.	49th Street.	Refer to A.4.1	Varies	Maintenance Required			
							Cost Summary	\$10,000.00	\$0.00	\$0.00
							Total Cost A.4.0		\$10,000.00	





					Cost per			Buc	lget Allowance	e (\$)
Ref#	Accessibility Issue	Photo Ref.	Recommendation(s)	Location(s)	Unit	# of Units	Additional Comment	P1 Short-Term	P2 Medium-Term	P3 Long-Term
	Exterior Pedestrian									
General Comments	Generally, provision of exterior acces	sible routes	s is very limited at this location. Both public entrances t	to this facility are	off of a public s	sidewalk, locat	ed on 49th Street.			
A.5.1	General: Running slope exceeds 5% and there is no level surface adjacent to entrance door and power door operator control, for suitable approach and operation by users of mobility aids.	A27	Provide suitable slope at 5% or less, leading from public sidewalk to accessible entrance. Coordinate with accessible entrance upgrades, Section B.2.0.	Library entrance (level access).	\$5,000.00 Cash Allowance	NA		\$5,000.00		
A.5.2	Surfaces: Public sidewalk surface is in very good to excellent condition and no major problems were identified.	A1, A23	No upgrades required.	Public sidewalk, 49th Street.	NA	NA				
A.5.3	Other: Post-mounted signage that is anchored to sidewalk has limited colour contrast at base and eye level, which is a potential bumping hazard for users with vision loss.		Apply reflective and colour/tonal contrasted decals / bands at base and eye level of posts and/or alternate strategy to prevent potential bumping hazards.	Public sidewalk, 49th Street.	\$750.00 Cash Allowance	Varies	Facility Management Review	\$750.00		
					•		Cost Summary	\$5,750.00	\$0.00	\$0.00
							Total Cost A.5.0		\$5,750.00	





		Division			Cost per		Additional	Buc	iget Allowance	e (\$)
Ref#	Accessibility Issue	Photo Ref.	Recommendation(s)	Location(s)	Unit	# of Units	Additional Comment	P1 Short-Term	P2 Medium-Term	P3 Long-Term
A.6.0	RAMPS									
General Comments	ramp requires a full redesign and pot Recognizing ramp use is also more of	ential expa	current standards and expectations. However, an alternsion into adjacent public sidewalk and/or a completely challenging in cold climates, directing users to the other his entrance, however, during winter months, at least in	y revised layout, over entrance, wher	combined with	reconstruction	of entrance stair.	Detailed desig	n and review is	required.
A.6.1	Clear width: Clear width of ramp is less than 1200 mm at top and bottom sections, at 1150 to 1170 mm. 1250 mm is typical clear width for main section of ramp. Note: CSA requires 1200 mm clear width (minimum). NBC requires clear width of 870 mm (minimum), however, this is considered dated criteria and does not address needs of users of larger wheeled mobility aids.	A4 to A17	With alternate accessible entrance potentially available (e.g., when upgrades addressed), provide signage at ramp entry point to direct users to alternate accessible entrance. Long Term: Existing ramp requires a full redesign and upgrade.	Entrance Ramp, 49th Street.	\$500.00 Cash Allowance (signage) \$25,000.00 Cash Allowance (full retrofit)	1 Ramp System	Major Capital Upgrade Consideration	\$500.00		\$25,000.00
A.6.2	Landings: Generally top & bottom landing dimensions are inconsistent. Top landing is 1700 mm depth by 1500 mm + width, however, door swings into landing area. Depth of landing increases to 1800 mm, at top of stair and past guardrail. Bottom landing dimensions are too small, especially for larger wheeled mobility devices. Less than 1500 mm by 1500 mm is provided, with only 1150 to 1180 mm width provided. Bottom landing depth is suitable at 1700 mm.		Refer to recommendation A.6.1. Address as part of ramp re-design. Additional Notes, Re: Landings: Bottom: Suitable running slope is provided at 3.1% and cross-slope at 1.2%. Top: Suitable running slope is provided at 2% or less and cross-slope at 1.3% or less.	Entrance Ramp, 49th Street.	NA	NA				





		- 1			Cost per			Bud	iget Allowanc	e (\$)
Ref#	Accessibility Issue	Photo Ref.	Recommendation(s)	Location(s)	Unit	# of Units	Additional Comment	P1 Short-Term	P2 Medium-Term	P3 Long-Term
A.6.3	Running & Cross Slopes: No problems identified. Maximum running slope sampled at 8% and typical running slope varied between 4 to 7%. Typical cross-slope at 2% or less.	A7 to A13	Refer to recommendation A.6.1. Address as part of ramp re-design.	Entrance Ramp, 49th Street.	NA	NA				
A.6.4	Handrails: Handrail is provided on one side only, as part of guardrail design. Grasping dimension of handrail is too large, at 60 mm and is difficult for some users.	A14	Refer to recommendation A.6.1. Providing a handrail on other side of ramp would appear to reduce required clear width. Address as part of ramp re-design.	Entrance Ramp, 49th Street.	NA	NA				
A.6.5	Other: Wall surface is rough / abrasive and could be a hazard for some users, recognizing limited clear width.	A11, A12	Refer to recommendation A.6.1.	Entrance Ramp, 49th Street.	NA	NA				
							Cost Summary Total Cost	\$500.00	\$0.00	\$25,000.00
							A.6.0		\$25,500.00	





					Cost per			Bud	get Allowance	÷ (\$)
Ref#	Accessibility Issue	Photo Ref.	Recommendation(s)	Location(s)	Unit	# of Units	Additional Comment	P1 Short-Term	P2 Medium-Term	P3 Long-Term
A.7.0	STAIRS & STEPS									
A.7.1	Treads & Risers: Tread depth is suitable at 293 mm. However, riser height is not consistent (varies between 140 to 155 mm high), resulting in potential tripping / slipping hazards	A21	Existing stair requires a full redesign and upgrade. Coordinate with ramp upgrade A.6.1. Note: Upgrade is considered a higher priority since it appears to be frequently used.	Entrance Stair, 49th Street.	\$15,000.00 Cash Allowance (full retrofit)	1 Stair System	Major Capital Upgrade Consideration	\$15,000.00		
A.7.2	Handrails: Centre handrail is provided only, at 900 mm high which is suitable. No handrails are provided on sides of stair.		Refer to recommendation A.7.1. Provide handrails with required extensions on both sides of stairs. Address as part of stair re-design.	Entrance Stair, 49th Street.	NA	NA				
A.7.3	Nosings: No colour contrast provided.	A21	Refer to recommendation A.7.1. Upgrade stair nosings to provide 50 mm depth (preferred) strips and required colour contrast. Address as part of stair re-design.	Entrance Stair, 49th Street.	NA	NA				
A.7.4	Tactile Walking Surface Indicators (TWSI):	A15	Refer to recommendation A.7.1. Provide TWSI at top landing (610 mm depth minimum, extending full length of stair tread). Address as part of stair re-design.	Entrance Stair, 49th Street.	NA	NA				
							Cost Summary	\$15,000.00	\$0.00	\$0.00
							Total Cost A.7.0		\$15,000.00	





		Dhata			Cost per		A al alisi a u a l	Bud	lget Allowance	e (\$)
Ref#	Accessibility Issue	Photo Ref.	Recommendation(s)	Location(s)	Unit	# of Units	Additional Comment	P1 Short-Term	P2 Medium-Term	P3 Long-Term
A.8.0	EXTERIOR AMENITIES &	STRE	ET FURNITURE							
A.8.1	Seating & Rest Areas: No accessible seating and rest areas were identified. There is limited to no landscaped areas at this location, beyond the existing public sidewalk provided along 49th Street. Generally, no accessible rest areas were identified, provided adjacent to benches to accommodate users of mobility aids (e.g., allow them to position themselves outside of the path of travel and transfer to adjacent bench). However, existing public sidewalk and recessed entrance area appears to have suitable space to accommodate provisions.		Provide 2 to 3 benches (with arm rests & back supports), combined with adjacent rest areas for users of mobility aids. Consideration for additional accessible seating and rest area options may be needed based on level of use of Library facility, as well as the mall / retail locations. To be reviewed by Facility Management. A preliminary Cash Allowance is identified.	Main entrance areas, 49th Street.	\$2,500.00	3	Facility Management Review		\$7,500.00	
A.8.2	Amenities & Street Furniture: None identified.		No upgrades required. Accessible waste receptacles may be required in future, coordinated with accessible seating / rest area provision(s) if implemented. Facility Management to address accessibility as part of procurement of exterior site furniture and amenities when upgrades are made on an ongoing basis. No Cash Allowance is identified.	areas, 49th Street.	NA	Varies	Facility Management Review			
							Cost Summary	\$0.00	\$7,500.00	\$0.00
							Total Cost A.8.0		\$7,500.00	











Approach to Library entrances, off of 49th Street and adjacent to stair / ramp entrance. Postmounted signage is provided to designate onstreet accessible parking. No pavement markings, access aisle or curb ramp identified for accessible parking.




Approach to ramp entry point, off of 49th street.
Typical public sidewalk is well maintained and in very good condition. Post-mounted signage has limited colour contrast.



Library entrance, via stair & ramp access, off of 49th Street. Building identification signage on façade is prominent with large text and suitable colour contrast.



Ramp entry (bottom landing): Surface is in disrepair. Clear width is too narrow and landing size is too small.



Library entrance is marked with door identification signage (e.g., decal), however, it is difficult to identify from a distance.



Ramp: Typical running slope of bottom landing is suitable at 3.1%.





Ramp: Typical running slope of bottom landing is suitable at 3.1%.



Ramp (bottom landing area): Typical running slope of ramp is suitable at 8% or less.



Ramp (View from bottom landing): Clear width is too narrow. Handrail is provided on one side only due to limited clear width.



Ramp (View from top landing): Clear width is too narrow. Handrail is provided on one side only.
Side walls or ramp has rough surface.



Ramp (bottom landing area): Typical running slope of ramp is suitable at 8% or less.



Approach to top landing of ramp is narrow.

Handrail is not provided on both sides. Wall on one side has rough surface. Side walls or ramp has rough surface.







A13

Approach to top landing of ramp is narrow. Handrail is not provided on both sides.



A16
View of top landing of stair and ramp. Landing depth is very limited. Power door swings towards top landing of ramp which is a potential bumping hazard.



Ramp handrails are oversized (e.g., large grasping dimension which may be difficult for some users).



View of top landing of stair and ramp. Landing depth is very limited. Power door swings towards top landing of ramp which is a potential bumping hazard.



View of top landing of stair and ramp. Landing is awkward configuration by door. Power door swings towards top landing of ramp which is a potential bumping hazard. No TWSI is provided at top of stair landing.




A18 Stairs: No colour contrasted nosings are provided. A centre handrail is provided only. No handrails are provided on other sides of stairs.







A19 Stairs: No colour contrasted nosings are provided. A centre handrail is provided only. No handrails are provided on other sides of stairs.



A20 Library entrance is marked with door identification signage, however, it is difficult to identify from a distance.



A21 Stairs: No colour contrasted nosings are provided. A centre handrail is provided only. No handrails are provided on other sides of stairs.



Mall Entrance: Sloped route is provided, however, running slope is non-compliant. Power door operator is provided. Accessible entrance door is not marked with International Symbol of Accessibility decal.



Mall Entrance: Sloped route is provided, however, running slope is non-compliant.



Mall Entrance: Sloped route is provided, however, running slope is non-compliant.



A22





A25 Mall Entrance: Sloped route is provided, however, running slope is non-compliant, exceeding 5%.



Mall Entrance: Sloped route is provided, however, running slope is non-compliant, exceeding 5%.



Mall Entrance: Sloped route is provided, however, running slope is non-compliant, exceeding 5%.

A27









B.1.0 GENERAL COMMENTS

Interior Environments:

Key elements reviewed in this section include: Building entrances and reception areas / lobbies; interior circulation routes / doors; and elevators and washroom facilities. This facility is unique since access to the Library is through a mall at ground level, with elevator access provided to the 2nd floor where the main entrance to the library is provided.

Refer to Section D, for a review of the Meeting Room and Staff Offices

The following summary observations were made at the time of the audit:

- (a) Two entrances (multiple-door systems) are provided from street level but are not formally or consistently marked as accessible with the International Symbol of Accessibility (ISA) decal. Exterior doors are typically not marked with the ISA.
- (b) At street level, a sloped route is provided to one entrance, however, it is not fully compliant. A combination of ramp and stair access is provided at a second entrance, however, accessible design does not meet current requirements.
- (c) Main entrance off of 2nd floor has limited clear width and is not fully compliant. No power door operator is provided, however, doors are kept propped open during regular operating hours.
- (d) Main circulation and information desks do not have lowered, accessible sections for users of mobility aids.
- (e) Men's and Women's washrooms are identified as accessible through door-mounted signage, however, features and amenities are typically non-compliant. Overall design is not compliant with current accessible design standards/guidelines and expectations.
- (f) Generally, circulation routes throughout library are well maintained and flexible furniture is provided to accommodate diverse users.







		Photo			Cost per		Additional	Buc	lget Allowance	e (\$)
Ref#	Accessibility Issue	Ref.	Recommendation(s)	Location(s)	Unit	# of Units	Comment	P1 Short-Term	P2 Medium-Term	P3 Long-Term
B.2.0	Building Entrances									
General Comments	This section addresses main entrance 2, where the main library entrance is		m street level, recognizing that interior access to the lik	orary requires trav	elling through	the mall and v	ia an elevator. Ele	vator access is	s provided from	level 1 to level
	Refer to Section B.5.0, Doors & Door	rways, for is	sues related to main library entrance, located off of the	e elevator lobby o	n the 2nd floor					
	Two entrances (multiple-door system not marked with the ISA.	ns) are prov	ided from street level but are not formally or consistent	ly marked as acc	essible with the	e International	Symbol of Access	sibility (ISA) de	cal. Exterior do	ors are typically
	A sloped route is provided to one entrequirements.	trance, how	ever, it is not fully compliant. A combination of ramp ar	nd stair access is	provided at a s	econd entrand	ce, however, acce	ssible design d	loes not meet c	urrent
B.2.1	Door Width: Exterior / interior vestibule doors Clear door width, 810 mm minimum (or 860 mm min recommended). Clear width of 850 mm is provided and is suitable for an existing condition. Exterior doors are not marked with the International Symbol of Accessibility (ISA) decal. Lower edge of glazing (exterior door) is too high for users of wheeled mobility aids for visibility. Note: 850 mm (min) clear width meets National Building Code requirement. 860 mm (min) is recommended as best practice.		Provide compliant running slope (5% max) and cross-slope (2% max). Upgrade accessible doors to provide 860 mm clear width (minimum), with lowered glazing to allow full visibility from seated position. Ensure accessible doors (interior & exterior of vestibule) are marked with ISA decals (both sides of doors). When entrances are retrofitted, consider tinted glazing to prevent and minimize glare reflected from flooring surfaces. Coordinate with recommendations for vestibule upgrade B.2.3.	Entrance (sloped route), 49th Street.	\$15,000.00 Cash Allowance	Varies	Cash Allowance Recommended	\$15,000.00		





		Photo			Cost per		Additional	Bud	get Allowance	e (\$)
Ref#	Accessibility Issue	Ref.	Recommendation(s)	Location(s)	Unit	# of Units	Comment	P1 Short-Term	P2 Medium-Term	P3 Long-Term
B.2.2	vestibule doors.	B1, B2, B3, B4, B5, B6, B7	Ensure accessible doors (interior & exterior of vestibule) are marked with ISA decals (both sides of doors). Upgrade accessible doors to provide 860 mm clear width, with lowered glazing to allow full visibility from seated position. When entrances are retrofitted in future, consider tinted glazing to prevent and minimize glare reflected from flooring surfaces. Coordinate with recommendations for leveling exterior surface adjacent to this door.	Entrance (stair & ramp), 49th Street.	\$20,000.00	2	Cash Allowance Recommended			\$20,000.00
B.2.3	Entrance Vestibules: Depth of vestibules (2185 mm in total) is non-compliant for accommodating users of mobility aids, especially larger scooters and power chairs. Only 1269 mm clear width is provided between exterior door and interior door (when open, 90 degrees).		Option 1: Expand at least one vestibule to provide 1500 mm minimum clearance between doors that open in series (e.g., when interior vestibule door is in the open position). Coordinate provision of new PDO controls and door upgrades B.2.1. Upgrade is recommended for entrance with sloped route for short term. Option 2: Alternatively, provide automatic sliding door system as part of existing vestibule (e.g., replace existing swing doors).	Entrance (sloped route), 49th Street.	\$25,000.00	1 vestibule sliding door system	Facility Management Review			\$25,000.00
B.2.4		B15	Expand vestibule to provide 1500 mm minimum clearance between doors that open in series (e.g., when interior vestibule door is in the open position). Coordinate provision of new PDO controls and door upgrades B.2.1. Coordinate with exterior stair and ramp upgrades, A. Option 2: Alternatively, provide automatic sliding door system as part of existing vestibule (e.g., replace existing swing doors).	Entrance (stair & ramp), 49th Street.	\$25,000.00	1 vestibule sliding door system	Facility Management Review			\$25,000.00





		Photo			Cost per		Additional	Bud	lget Allowanc	e (\$)
Ref#	Accessibility Issue	Ref.	Recommendation(s)	Location(s)	Unit	# of Units	Comment	P1 Short-Term	P2 Medium-Term	P3 Long-Term
B.2.5	Power door operator (PDO) controls and operation: PDO controls are not suitably mounted, since they are located on door jambs and are small size (e.g., difficult to identify). Typically, ISA symbol has also faded and therefore, controls are difficult to locate. Use of PDO control for interior and exterior doors is obstructed by door swings, when they swing towards user. Inconsistent timing Doors open and close very quickly and need adjustment.	B17, B18	Alternatively, coordinate with door & vestibule upgrades B.21, B2.2 and B.2.3, depending on option implemented. As priority & short term upgrade, provide new PDO controls (exterior and interior sides) 600 mm (min) to 1500 mm (max), clear of any inside corner or door swing. Re-adjust all door opening / closing timing as required.	Street. Entrance						
B.2.6	Signage: Alternate accessible entrance may be hard to identify and/or locate by users that are not familiar with the facility.	A5	Provide directional signage at ramp entry point to direct users to alternate accessible entrance when sloped route is upgraded. Coordinate with B.2.1.	Entrance (stair & ramp), 49th Street.	\$500.00	NA	Cash Allowance Recommended	\$500.00		
B.2.7	Book Return: Opening suitably mounted at 892 (bottom edge).	B12	No upgrade required.	Elevator lobby, Ground Floor (Mall).	NA	NA				
B.2.8	Other: Elevator lobby, parking garage. No power door operator is provided. Thumblatch door hardware is not accessible. Swipe access required. Clear door width not measured.		Provide new power door operator with large size PDC controls (exterior and interior sides of vestibule), mounted 600 mm (min) to 1500 mm (max) clear of any inside corner or door swing. Note: This assumes there is accessible parking available in underground parking garage.	Parking Garage.	\$3,500.00	1	Facility Management Review	\$3,500.00		
	1	I	1	I	<u>I</u>		Cost Summary	\$19,000.00	\$0.00	\$70,000.00
							Total Cost B.2.0		\$89,000.00	_





		Photo			Cost per		Additional	Bud	dget Allowance	e (\$)
Ref#	Accessibility Issue	Ref.	Recommendation(s)	Location(s)	Unit	# of Units	Comment	P1 Short-Term	P2 Medium-Term	P3 Long-Term
B.3.0	Main Reception Area	as & Lo	DBBIES							
B.3.1	Circulation Desk: No lowered section of transaction counter is provided, with top surface mounted at standing height only, at 1077 mm high. No knee space is provided below. Side approach only is provided for users of wheeled mobility aids. There is ample clear floor space in front for users of mobility aids (both counter areas, inside and outside of security gates). No assistive listening device identified through signage. Overhead identification signage is provided, with large print and suitable colour contrast (blue text on white background).		Provide a lowered accessible transaction counter on both sides. Install counter hearing loop system when upgrading counter.	Circulation desk, main entrance, 2nd floor.	\$2,500.00 ea.	2	Cash Allowance Recommended	\$5,000.00		
B.3.2	Floor Surfaces: No problems identified with flooring at the time of audit. Carpet is typical throughout.	B25, B26, B27	Ensure flooring conditions are routinely monitored and maintained (e.g., matting provided and inspected) in order to prevent any potential slipping and tripping hazards.	Main entrance, 2nd floor. lobby/corridor.	NA	NA	Maintenance Required			
B.3.3		B9 to B13 B19, B20, B21	Ensure flooring conditions are routinely monitored and maintained (e.g., matting provided and inspected) in order to prevent any potential slipping and tripping hazards.	Main entrance, elevator lobby / corridor, 2nd floor. Elevator lobby, ground floor (mall).	NA	NA	Maintenance Required			





		Photo			Cost per		Additional	Bud	lget Allowance	e (\$)
Ref#	Accessibility Issue	Ref.	Recommendation(s)	Location(s)	Unit	# of Units	Comment	P1 Short-Term	P2 Medium-Term	P3 Long-Term
B.3.4	Display Boards, Awareness & Alternate Formats: Some lowered sections of bulletin boards are suitable. Surface-mounted brochure holders are mounted between 641 to 886 mm high. Circulation around cart / shelving in middle of floor is limited for users of wheeled mobility aids. Some information and/or postings are mounted too high for users of mobility aids.	B24, B28	Relocate cart / shelving in middle of floor to allow suitable circulation throughout.	Community Bulletin Board Area, main entrance, 2nd floor.	NA	1 (Ongoing Training Modules)	Staff Training / Awareness			
			If required, City should consider providing information re: accessibility conditions online, to assist users with understanding conditions. Provide future accommodations as required and based on request.		Internal	Coordinate with Ongoing website upgrades.	Policy / Practice / Procedure Review			
							Cost Summary	\$5,000.00	\$0.00	\$0.00
							Total Cost B.3.0		\$5,000.00	





		Photo			Cost per		Additional	Buc	lget Allowance	e (\$)
Ref#	Accessibility Issue	Ref.	Recommendation(s)	Location(s)	Unit	# of Units	Comment	P1 Short-Term	P2 Medium-Term	P3 Long-Term
	Interior Circulation									
General Comments:			ere identified. Some areas have limited clear width for observing for additional reviews of circulation related to spe				ms are placed to o	close together.	Typically, alter	native routes
B.4.1	General Circulation: For most main circulation routes, suitable clear width is provided. Many areas are open concept floor space with flexible furniture arrangements and/or reconfiguration is possible.	B34	No upgrades required. Staff to conduct ongoing monitoring to ensure floor space is kept free of temporary barriers and obstructions.	Sight & Sound Area. Information Desk & Reference Area.	NA	NA	Policy / Practice / Procedure Review			
B.4.2	Level Access & Clear Turning Space: No level access is provided at reading area and book stack located on raised platform. No clear turning space is provided for users of mobility aids at one end of aisles adjacent to book stack and shelving. Aisles provide suitable clear width at 1200 mm width, however, users of wheeled mobility aids would have to back out and side approach to stacks/shelving is provided only,	,	Provide staff accommodations based upon request. Portable ramping system may be available and an option. No upgrade appears feasible at this time, due to the small size of the affected space. Additional areas for reading and seating are also available and are not only located on the raised platform. If detailed renovation occurs in future, remove raised area and/or provide ramped access.	Kids Section.	NA	NA	Policy / Practice / Procedure Review			
B.4.3	Clear Width: Aisle clear width is too narrow for users of mobility aids, especially larger wheeled mobility devices.	B29, B30, B33	Provide staff accommodations based upon request. Increase clear width by adjusting shelving / storage systems. Increase clear width when areas renovated or are upgraded in future where furniture or storage is fixed.	Adult Section. Circulation Desk.	NA	NA	Policy / Practice / Procedure Review			





		Photo			Cost per		Additional	Budget Allowand		
Ref#	Accessibility Issue	Ref.	Recommendation(s)	Location(s)	Unit	# of Units	Comment	P1 Short-Term	P2 Medium-Term	P3 Long-Term
B.4.4	Clear Width: Suitable clearances are typically provided, with some exceptions. Majority of main aisles between stacks and different areas of library have ample clear width and are well maintained. Some temporary obstructions observed, for users of mobility aids (e.g., portable step located in circulation route / aisle).		Remove temporary barriers (e.g., stored equipment). Ensure floor space and circulation routes are monitored at all times to prevent temporary barriers.	Throughout interior. Central Circulation, Cultures Section.			Policy / Practice / Procedure Review			
B.4.5	Clear Width: Main circulation corridor is 1510 mm clear width. Turning space (1800 by 1800 mm) is typically provided at either end for maneuverability by users of wheeled mobility aids.	B19, B21	No upgrades required.	Corridor to Meeting Room (adj. to elevator).	NA	NA				
B.4.6	Floor Surfaces: Glare & potential slipping hazards - no major problems identified at time of audit. Ceramic floors are not highly polished. In some areas where vestibule glazing is not tinted, some glare is reflected but it is not considered excessive.	B12, B13, B15, B19	When entrances are retrofitted in future, consider tinted glazing to prevent and minimize glare reflected from flooring surfaces. Ensure flooring surfaces are not highly polished in order to prevent potential slipping hazards and problems with glare. Where matting is used, ensure edges are secured (e.g., double-sided adhesive tape, use of weighted mats and/or other measures). Ensure mats are well maintained in order to prevent tripping hazards for all users.	ground floor. Elevator lobby, ground floor (mall). Main entrance, elevator lobby / corridor, 2nd	NA	NA	Maintenance Required			
,						,	Cost Summary	\$0.00	\$0.00	\$0.00
							Total Cost B.4.0			





		Photo	_		Cost per		Additional	Buc	lget Allowance	e (\$)
Ref#	Accessibility Issue	Ref.	Recommendation(s)	Location(s)	Unit	# of Units	Comment	P1 Short-Term	P2 Medium-Term	P3 Long-Term
B.5.0	Doors & Doorways									
General Comments	Additional doors related to other space	ces such as	s Meeting Rooms and Offices are addressed ir Section	D of this report.						
B.5.1	Main Entrance(s): Clear door width, 810 mm minimum (or 860 mm min recommended). 842 mm clear width is provided (at single door leaf only) and is suitable for existing condition. Clear width is reduced to 788 mm at panic hardware height. A centre mullion is provided between double doors. Thumb-latch door hardware (exterior side) is not accessible. No power door operator is provided. Doors appear to be kept propped open during regular operating hours Glazing extends top to bottom and is suitable with door and door frame colour contrasted compared to surroundings. Note: 850 mm (min) clear width meets National Building Code requirement. 860 mm (min) is recommended as best practice.	B20, B22	No upgrade is recommended at this time, since doors are kept propped open. This condition to be reviewed by Facility Management. Provide increased clear width at entrance, for at least one door leaf (minimum), with accessible door hardware, when space is upgraded in future or prioritize based on requested staff / public accommodations, including power door operator provisions and required signage. Costing includes removal of existing door and frame, widening of door opening, provision of new door frame, new power door operator/signage, remedial work to walls (drywall & painting). Option may be available for a single door leaf and/or replacement with double door leaf. Detailed design review if required (e.g., exiting / fire safety requirements). Long Term Planning: Establish a "Door Upgrade Program" based on prioritization of doorways (e.g., clear width / hardware/ vision panels / power door operator provision).	,	\$10,000.00 Cash Allowance	1 (set: door widening & power door operator / door hardware etc.)	Facility Management Review		\$10,000.00	
B.5.2	Security Gates: Clear width at narrowest point is 922 mm (gate closest to circulation desk). Adjacent gate is narrower.	B25, B26	Adjust both security gates to provide equivalent clear width on both sides (860 mm minimum preferred). Mark with International Symbol of Accessibility (ISA) decals. Note: Consider whether two gates are required for entering / exiting. If a single gate option is suitable, adapt existing with a single gate system (e.g., remove centre security gate) in order to provide enhanced clear width. If existing 2 gates are used, with one (1) gate adjusted, ensure accessible gate is marked with International Symbol of Accessibility (ISA) decal.	2nd floor.	NA	NA	Facility Management Review			





		Photo			Cost per		Additional	Buc	lget Allowance	⊋ (\$)
Ref#	Accessibility Issue	Ref.	Recommendation(s)	Location(s)	Unit	# of Units	Comment	P1 Short-Term	P2 Medium-Term	P3 Long-Term
B.5.3	Book Return: (exterior & interior sides) Opening suitably mounted at 900 to 1021 (bottom edge).	B20, B23	No upgrade required.	Main entrance, 2nd floor.						
B.5.4	Main Entrance(s): Clear door width, 810 mm minimum (or 860 mm min recommended). 834 mm clear width is provided at glass door and is suitable for existing condition. Increased clear width is recommended due to expected high level of pedestrian traffic. Door is also kept propped open during regular operating hours, therefore, need for glass partitioning is questioned. Glazing has strong colour contrasted markings horizontally, however, edges are not marked and may be a bumping hazard. Note: 850 mm (min) clear width meets National Building Code requirement. 860 mm (min) is recommended as best practice.	B80	Remove glass entry door & smaller glass side panel at entry (minimum). Provide strong colour contrast along edges of existing glazing that remains to enhance visibility when glass door / partitioning is removed. Alternatively, consider removing all glazing and/or retrofitting vestibule size & glazing. Note: If entry door & glazing is required for acoustics / privacy, reconfiguration and provision of increased clear door width is recommended. No cash allowance is recommended at this time. Upgrade can be coordinated with other washroom upgrades if implemented and as part of overall re-design.		\$750.00 Cash Allowance	Door removal / disposal.	Facility Management Review	\$750.00		
							Cost Summary	\$750.00	\$10,000.00	\$0.00
						Total Cost B.5.0 \$10,750.00				





Ref#	Accessibility Issue	Photo Recommendation(s)		Cost per	# of Units	Additional	Budget Allowance (\$)			
			Recommendation(s)	Location(s)	Unit	# of Units	Comment	P1 Short-Term	P2 Medium-Term	P3 Long-Term
B.6.0	Ramps									
General Comments	None provided at this location.									
						C	Cost Summary	\$0.00	\$0.00	\$0.00
							Total Cost B.6.0		\$0.00	





		Photo			Cost per		Additional	Buc	iget Allowance	e (\$)
Ref#	Accessibility Issue	Ref.	Recommendation(s)	Location(s)	Unit	# of Units	Comment	P1 Short-Term	P2 Medium-Term	P3 Long-Term
B.7.0	STAIRS & STEPS									
General Comments	Generally, stairs appear to be used a	s emergen	cy exit stairs only, based on signage provided. Openin	g doors activates	emergency ala	arm, therefore,	stairs were not re	viewed.		
B.7.1	General: Stairs are used for emergency exiting only. Alarm is activated when door is opened, therefore, stair conditions were not reviewed.	B76, B77, B78	Stair conditions to be reviewed and validated by Facility Management. No cash allowance identified at this time.	Exit Stair #1 & #2. Refer to Mapping.	NA	NA	Facility Management Review			
B.7.2	Handrail Provision: Over-sized wooden handrail requires tight grasping and pinching of fingers and is not accessible. No extensions are provided (top & bottom).Handrails have no colour contrast.	B40	Install accessible handrail (dual height handrails for adult & children). Potentially can adapt existing with new handrails on top (adult height) and on side (children's height). Ensure strong colour contrast is provided on handrails compared to mounting surface(s).	Kid's Area.	\$1,500.00	Varies				
B.7.3	Tread Nosings: Colour contrast (e.g., brown, rubberized strips, 50 mm typical) is limited. Nosings appear new and in good condition.	B40	Upgrade stair tread nosings, with stronger colour contrast (e.g., black or yellow carborundum tape that can be installed on existing).	Kid's Area.	NA	3	Maintenance Required			
B.7.4	Tactile Warning Surface Indicators (TWSI): None provided.	B40	Install TWSI at top landing of stairs (extending across full width of stair and top landing).	Stairs: Entrance Lobby; Exit Stairs (east & west sides).	\$500.00 Cash Allowance	1			\$500.00	
							Cost Summary	\$0.00	\$500.00	\$0.00
							Total Cost B.7.0			





		Photo	Decommendation(s)		Cost per	" 511 1	Additional	Budget Allowance (\$)				
Ref#	Accessibility Issue	Ref.	Recommendation(s)	Location(s)	Unit	# of Units	Comment	P1 Short-Term	P2 Medium-Term	P3 Long-Term		
B.8.0	ELEVATORS, LIFTS & I	Escal	ATORS									
General Comments	Elevator cab dimension is 1289 mm depth and 1717 mm wide, which is compliant. However, cab size is generally too small to accommodate larger wheeled mobility aids, such as powered scooters. Note: Elevator model is Dover, 1200 Kg capacity or 16 passengers.											
B.8.1	An elevator is provided for access to 2nd floor, however, most features are dated, including cab control panel and interior controls are generally non-compliant. No audible "beep" signals are provided for up and down movement / travel and for users with vision loss. Hall call button (2nd floor, sampled) is mounted at 1069 mm. Button illuminates when activated. Entrance door clear width is suitable at 915 mm. Door closes abruptly (timing is not suitable). Top push button on cab panel is mounted too high at 1270 mm. Entrance door and frame is colour contrasted with adjacent walls, to assist	B41, B42, B53	Modernize elevator cab equipment, controls & panel (e.g., including handrails, emergency phone/call system) and control signage. Validate all requirements for door levelling / threshold height (both floors), timing for door opening & closing, elevator hall call buttons and interior cab lighting. Additional equipment upgrade / modernization may be beneficial such as new auto safety sensor system for door protective/reopening device, when door closing is obstructed. Existing device appears to require contact for activation which is problematic.		\$25,000.00 Cash Allowance	Varies	Cash Allowance Recommended	\$25,000.00				
B.8.2	Elevator Entrance: Stainless steel surfaces reflect considerable glare, which is problematic for users with vision loss, and appear to be highly polished.	B12, B13	Ensure elevator panels and exterior surfaces are not highly polished during maintenance / cleaning.	Elevator lobby, ground floor.			Maintenance Required					





	Accessibility Issue	Photo Ref.	Recommendation(s)		Cost per	# of Units	Additional	Buc	lget Allowance	⊖ (\$)
Ref#				Location(s)	Unit	# of Units	Comment	P1 Short-Term	P2 Medium-Term	P3 Long-Term
B.8.3	Elevator Cab: Floor space is limited, especially for users of larger wheeled mobility aids who may not be able to turn around fully and require backing out. No overhead mirror is provided.	B42	Install a flat mirror, mounted between the ceiling and handrail on the wall opposite to the door. Refer to Cash Allowance for B.8.1.	Elevator.	NA	NA	Facility Management Review			
B.8.4	Handrails: Handrail design is not suitable for grasping (e.g., "flat bar" type of design requires a tight grasp). Handrail is mounted at 831 mm high on rear wall only.	B47	Provide new compliant handrails, all sides. Refer to Cash Allowance for B.8.1.	Elevator.	NA	NA	Facility Management Review			
B.8.5		B48	Provide modern equipment for emergency alarm, equipment and controls, including hands free alarm system with suitable information and instructional signage. Refer to Cash Allowance for B.8.1.	Elevator.	NA	NA	Facility Management Review			





SECTION B: INTERIOR ENVIRONMENTS

		Photo			Cost per		Additional	Bud	lget Allowance	e (\$)
Ref#	Accessibility Issue	Ref.	Recommendation(s)	Location(s)	Unit	# of Units	Comment	P1 Short-Term	P2 Medium-Term	P3 Long-Term
B.8.6	Signage: Overhead library identification signage does not have strong colour/tonal contrast.	B12	Upgrade overhead identification signage to provide strong colour/tonal contrast and with non-reflective surface.	Elevator lobby, ground floor.	\$2,500.0 Cash Allowance	Varies	Facility Management Review	\$2,500.00		
B.8.7	Other: Interior cab fan was very noisy at time of audit and did not appear to be in suitable working order.		Refer to Cash Allowance for B.8.1.	Elevator.	NA	NA	Facility Management Review			
							Cost Summary	\$27,500.00	\$0.00	\$0.00
							Total Cost B.8.0		\$27,500.00	





SECTION B: INTERIOR ENVIRONMENTS

		Photo			Cost per		Additional	Buc	dget Allowanc	e (\$)
Ref#	Accessibility Issue	Ref.	Recommendation(s)	Location(s)	Unit	# of Units	Comment	P1 Short-Term	P2 Medium-Term	P3 Long-Term
	Washroom Facilities									
General Comments	Separate Men's and Women's multi-c International Symbol of Accessibility.		washrooms are provided (1st floor, south east side). W	ashrooms are ide	entified as acce	essible through	ı door mounted si	gnage at entra	nces, which als	o includes the
	It appears additional space to provide	e a separat	e, universal washroom may be available at Janitor's clo	oset / storage roo	m which is imn	nediately adjac	ent to existing wa	shrooms.		
B.9.1	Generally, existing accessible Men's & Women's washrooms are non-	B63, B64, B65, B66, B71, B72,	Provide one universal washroom in lieu of renovating two (2) existing Men's/Women's washrooms. Detailed design & review is required to confirm fixture count based on occupancy requirements etc. A preliminary Cash Allowance is identified. Existing space appears to be available where Janitor's Room is currently located. Consideration for relocation of Janitor's room and/or identify alternate space for universal washroom provision. Coordinate with provision of recommended drinking fountain (at least one), assuming it can be tied into existing plumbing etc. Alternatively, retrofit both washrooms to universal washrooms (single occupancy) with power door operators etc. Remove entrance vestibules and/or retrofit dimensions for compliance.	Women's washrooms,	\$30,000.00	1	Major Capital Upgrade Consideration	\$30,000.00		
B.9.2	Washroom Identification Signage: This recommendation applies only if a new universal washroom is provided at an alternate location.	B57	Remove existing and replace entrance door signage with accessible signage on latch side of door (as per accessibility req'ts) with no international symbol of accessibility (e.g., washrooms are not accessible when new universal washroom implemented adjacent).	Men's & Women's washrooms, 2nd floor.	Refer to B.9.1	2				





SECTION B: INTERIOR ENVIRONMENTS

		Photo			Cost per		Additional	Buc	lget Allowance	e (\$)
Ref#	Accessibility Issue	Ref.	Recommendation(s)	Location(s)	Unit	# of Units	Comment	P1 Short-Term	P2 Medium-Term	P3 Long-Term
B.9.3	Key access only is provided and is not accessible (requires use of two-hands to open / unlock and twisting of wrist). No power door operators are provided. Less than 1500 mm is provided between doors at entrance vestibule which is noncompliant (both washrooms). Men's: Clear door width is suitable at 860 mm. However, door opening pressure is too strong (e.g., heavy pull force) & door is too difficult to open. Women's entrance vestibule (sampled): Only 1190 mm clearance between	B59, B60, B67	Refer to recommendation B.9.1.	Men's & Women's washrooms, 2nd floor.	NA	NA	Facility Management Review			
							Cost Summary	\$30,000.00	\$0.00	\$0.00
							Total Cost B.9.0		\$30,000.00	





SECTION B PHOTOS: INTERIOR ENVIRONMENTS







Entrance (stair & ramp, 49th St.): Accessible entrance is not marked with ISA decal. Top landing of ramp is awkward configuration.



Entrance (stair & ramp, 49th St.): A power door operator is provided, however, controls are too small. Door swings towards user and top landing area of ramp.



Entrance (stair & ramp, 49th St.): Exterior door glazing is mounted too high.

B3



Entrance (stair & ramp, 49th St.), interior side: A power door operator is provided, however, controls are too small. Accessible entrance is not marked with ISA decal.



Entrance (stair & ramp, 49th St.), interior side:
Suitable clear width is provided. Power door
operator control is too small and ISA symbol has
faded.



Entrance (stair & ramp, 49th St.), interior side:
Accessible entrance is not marked with ISA
decal. A power door operator is provided,
however, controls are too small and ISA symbol
has faded. Adjacent door swings toward user and
power door operator control and is potential
bumping hazard.



B4





Entrance (stair & ramp, 49th St.): Exterior door glazing is mounted too high. Power door operator control is too small.



Entrance (stair & ramp, 49th St.): View of vestibule floor space which is limited, when doors swing into space.



View of mall, ground floor, looking from elevator lobby area towards entrance (stair & ramp).

B9



Approach to elevator from mall entrance (stair & ramp).



View of mall, ground floor, looking from elevator lobby area and book drop.



Book Return, elevator lobby (ground floor, mall): Identification sign has large print and suitable colour contrast. Overhead library identification signage does not have strong colour contrast.







View of Elevator lobby, off of mall, ground floor.
Stainless steel surface, when highly polished,
reflects glare which is a potential problem for
users with vision loss.



Entrance (Sloped route), exterior vestibule door:
Lower edge of glazing is too high. Clear width is
suitable for existing. Exterior door is not marked
with ISA decal.



Entrance (Sloped route): View of interior vestibule. Limited clear floor space between doors when interior vestibule door is open at 90 degrees.

B15



Entrance (Sloped route), exterior vestibule door:
Level access is provided and threshold is
suitable. Power door operator control is too small.



Entrance (Sloped route), interior vestibule door:

Door is marked with ISA decal. Power door
operator control is small. Adjacent door swings
toward user and power door operator control and
is potential bumping hazard.



Entrance (Sloped route), interior vestibule door: Level access is provided. Clear width and threshold is suitable. Interior door only is marked with ISA. Power door operator control is small.







B19 Elevator lobby, 2nd floor. No overhead visual indicator is provided. Floor surface is well maintained.



Main entrance, Library, 2nd floor. Door clear width is not compliant. Doors appear to be kept propped open during regular operating hours.



Library entrance, 2nd floor: Book drop slot is suitably mounted with identification signage. No braille / tactile identification signage provided.

Floor surface is well maintained.



Main entrance, circulation desk: No lowered counter is provided. Book deposit slot is accessible, however, identification signage would be beneficial for all users.



Main corridor, 2nd floor: Corridor clear width is suitable. Directional signage is provided, however, text size is small. Floor surface is well maintained.



Main entrance, community information and display boards: Generally, a range of heights are provided. Circulation is limited due to placement of cart / shelving in centre of room.



B22





B25

Security Gates, Main entrance (2nd floor): Suitable clear width is provided but it is inconsistent for both gates.



B28

Community Bulletin Board Area (adj. to security gates): Generally, a range of display heights is provided.



B26

Security Gates, Main entrance (2nd floor): Suitable clear width is provided but it is inconsistent for both gates.



B29

Entry to circulation counter (staff side): Clear width is too narrow for users of mobility aids.



B27

Circulation Desk: No lowered transaction counters provided (both sides of security gates).

Overhead identification signage is provided.



B30

Circulation Counter (Staff side): Limited aisle clearance for staff using mobility aids.

Accommodations required based upon request.







Sight & Sound Area / Staff Offices: General circulation routes are suitable and well maintained for users of mobility aids.



B34 Information Desk & Computer Tables: Adjacent circulation routes are typically suitable with required clear width maintained. Overhead identification signage is provided.



B32 Sight & Sound Area: Circulation is suitable with clear floor space for users of mobility aids.

General reading area furniture is flexible, with accessible seating position adjacent for users of mobility aids.



Information Desk: No lowered, accessible section is provided. Overhead identification signage is provided.



Adult Section: Limited clear width for users of mobility aids.



Information Desk: No lowered, accessible section is provided on staff side. Floor space appears to be available for accessibility. No accessibility features provided.







Central circulation route (between Adult & Kid Sections): Temporary obstruction for users of mobility aids due to portable step located in aisle.



Kids Area: Circulation for users of mobility aids is limited, with no turning space provided at one end.



Central circulation route (Cultures Section):
Circulation routes are typically suitable with required clear width maintained.



Elevator (central corridor and adj. to main entrance to Library): Entrance and door framing has strong colour contrast. Hall call buttons are illuminated when activated.



Kids Area: Colour contrast of stair nosings is limited. Handrails are not accessible. No TWSI is provided at top landing. Raised platform is not accessible for users of wheeled mobility aids.



B42

Elevator: Generally, interior floor space is compliant, however, features require modernization.







Elevator: Suitable clear width is provided at entry, however, door closes too quickly.



Elevator cab control panel: No braille / tactile signage provided. Some buttons are mounted too high for users of wheeled mobility aids.



B44
Elevator: Overhead LED panel is provided inside cab to indicate floor level.



Elevator: Handrail is not provided on all sides.



Elevator cab control panel: No braille / tactile signage provided. No emergency phone appears to be provided with no handle on cabinet door.

No emergency phone is identified through signage.



Elevator cab control panel: No braille / tactile signage provided. Some buttons are mounted too high for users of wheeled mobility aids.







Elevator lobby, parking garage. Door was secured at time of audit. No power door operator is provided.



Elevator lobby, parking garage: Door was secured at time of audit.



Elevator lobby, parking garage. No power door operator is provided. Thumb-latch door hardware is not accessible.



Elevator lobby, parking garage: Hall call buttons are illuminated when activated.



Elevator lobby, parking garage. No overhead or side panel visual indicator is provided.

B51

g



Entry vestibule (washroom area): Edges of glazing are not clearing marked for users with vision loss, resulting in potential bumping hazards.







Entry vestibule (washroom area): Clear door width is too narrow and non-compliant. Edges of glazing are not clearing marked for users with vision loss, resulting in potential bumping hazards.



Entry vestibule (washroom area): Edges of glazing are not clearing marked for users with vision loss, resulting in potential bumping hazards.



Men's Accessible Washroom: Identification signage is not accessible, mounted on face of door. No braille / tactile features provided.

B57



Men's Accessible Washroom: Entrance door is difficult to open, requiring key access. Door is difficult to open.



Men's Accessible Washroom: Suitable clear door width is provided, however, door is difficult to open.



Men's Accessible Washroom: Vestibule floor space is too small between two doors.







Men's Accessible Washroom: Limited interior clear floor space, especially for users of larger wheeled mobility aids.



Men's Accessible Washroom: Urinal is not accessible. Hand dryer is not accessible.



Men's Accessible Washroom: No accessible lavatory with required knee space below is provided.

B63



Men's Accessible Washroom: Stall has limited clear floor space. Door clear width is too narrow.



Men's Accessible Washroom: Stall has limited clear floor space



Men's Accessible Washroom: Stall door hardware is not accessible.







Men's washroom: Door must be unlocked when entering and exiting, requiring two hands to operate and twisting of wrist which is non-compliant.




Women's Accessible Washroom: View of approach to entrance, off of enclosed area.



Women's Accessible Washroom: Door must be unlocked when entering and exiting, requiring two hands to operate and twisting of wrist which is non-compliant.

B69



Women's Accessible Washroom: Vestibule floor space is too small between two doors.



Women's Accessible Washroom: Limited interior clear floor space, especially for users of larger wheeled mobility aids.



Women's Accessible Washroom: Limited interior clear floor space, especially for users of larger wheeled mobility aids.







Women's Accessible Washroom: No accessible lavatory with required knee space below is provided.



Exit Stair (adj. to Community Lounge): Alarm is activated when door is opened. Stair was not reviewed.



Women's Accessible Washroom: Stall has limited clear floor space. Stall door is not self closing and coat hook is too high. Door clear width is too narrow.



Exit Stair (adj. to Meeting Room): Assumed alarm is activated when door is opened as signage indicates "emergency exit only". Stair was not reviewed.



Women's Accessible Washroom: Stall has limited clear floor space. Door clear width is too narrow.



Exit Stair (adj. to Meeting Room): Fire alarm pull is mounted too high. Appeared to be typical condition throughout.





SECTION C: Building Systems, Controls & Communications





C.1.0 GENERAL COMMENTS

Building Systems, Controls and Communications:

Key elements reviewed in this section include: Exterior and Interior Lighting, Interior Signage & Wayfinding, Emergency Systems and Public Amenities.

The following summary observations were made at the time of the audit:

- (a) It appears interior lighting is centrally controlled and operated by Staff only.
- (b) Generally, interior signage and wayfinding system is suitable related to overhead identification signage, however, no detailed accessible design features appear to be consistently integrated or provided, including braille / tactile features and use of large print and colour / tonal contrast. This includes use of small print and text for book stack signage.
- (c) No visual alarms for users with hearing loss were identified.
- (d) No accessible public amenities are typically provided at this location, including drinking fountains.
- (e) Fire and Life Safety Plans and related signage is posted at key locations, however, no accessibility information was identified.







		Accessibility Issue Recommendation(s) Location(s) Unit # of Units	Additional	Bud	lget Allowance	· (\$)				
Ref#	Accessibility Issue	Ref.	Recommendation(s)	Location(s)	Unit	# of Units	Comment	P1 Short-Term	P2 Medium-Term	P3 Long-Term
C.2.0	EXTERIOR LIGHTING									
C.2.1	Lighting Levels: Night time light levels were not reviewed as part of the scope of this project. To be validated by Facility Manager.		A formal review of exterior lighting conditions to be conducted by Facility Manager during night-time conditions.	Throughout exterior.	\$350.00 Cash Allowance (External Study)	1	Facility Management Review	\$350.00		
							Cost Summary	\$350.00	\$0.00	\$0.00
							Total Cost C.2.0		\$350.00	





		Photo			Cost per		Additional	Bud	lget Allowance	: (\$)
Ref#	Accessibility Issue	Ref.	Recommendation(s)	Location(s)	Unit	# of Units	Comment	P1 Short-Term	P2 Medium-Term	P3 Long-Term
C.3.0	INTERIOR LIGHTING									
C.3.1	General: Lighting levels appeared to be suitable where they were observable at time of audit. Some areas were not illuminated at time of audit but suitable fixtures and task lighting options appeared to be in place.		No upgrades identified. Interior lighting conditions to be validated by Facility Manager (if required).	Various locations, throughout interior.	NA	NA	Facility Management Review			
C.3.2	Lighting controls: Typically, appear to be centrally controlled by staff for public areas of library (e.g., no switches). One switch was identified and is mounted too high at 1349 mm (Meeting Room). Switch also requires twisting of wrist to activate.	C15	based on staff requests for accommodation (e.g., office areas), lower light switches between 900 - 1000 mm and upgrade to "rocker" style switches during future interior upgrades (and not to exceed 1200 mm high from floor). Provide occupancy sensor controls where suitable.		\$2,500.00	Varies	Facility Management Review		\$2,500.00	
l.				1			Cost Summary	\$0.00	\$2,500.00	\$0.00
							Total Cost C.3.0		\$2,500.00	





		Photo			Cost per		Additional	Buc	iget Allowance	e (\$)
Ref#	Accessibility Issue	Ref.	Recommendation(s)	Location(s)	Unit	# of Units	Comment	P1 Short-Term	P2 Medium-Term	P3 Long-Term
C.4.0	Interior Signage & W	/ AYFIN	DING							
C.4.1	Signage system: Overhead space identification signage is typically suitable with large print and colour / tonal contrast (e.g., animal "theme" is used to differentiate areas). Generally limited and/or inconsistent accessibility features. Typical book stack identification signage is too small. Some posted information signs are temporary and may cause visual clutter. International Symbol of Accessibility identifies washrooms as accessible. Black text on white background provides strong colour contrast, however no tactile/braille features are provided. Refer to B.8.6 re: elevator identification signage at elevator lobby, ground floor.		Conduct a detailed and coordinated signage & wayfinding study for all facilities, City-wide, based on accessibility audit findings for the portfolio as a whole Specialized review for precedents related to library-specific signage (e.g., book stacks). Implement interior signage upgrades according to requirements of current Accessibility Design Guidelines/standards & best practices. City should develop formalized Guidelines and strategies (e.g., use of pictograms, colour contrast, print size etc.). Detailed Study and Review is required prior to implementation to ensure consistency. Upgrades should be prioritized for higher use public areas and amenities (e.g., washrooms, offices, meeting rooms etc.). Existing signage system can be upgraded over the long term as areas of the facility are renovated. A preliminary Cash Allowance of \$5,000.00 is recommended for a study and key upgrades for accessible room identification (e.g., Offices) and book stack signage.		NA	NA	Facility Management Review		\$5,000.00	
C.4.2	Information Desk: Overhead identification signage is provided, with large print and suitable colour contrast (red text on beige background).	B27, B34, B35	No upgrade required. Refer to C.4.1.	Information Desk; Circulation Desk.	NA	NA				
							Cost Summary	\$0.00	\$5,000.00	\$0.00
							Total Cost C.4.0		\$5,000.00	





		Photo			Cost per		Additional	Bud	dget Allowance	e (\$)
Ref#	Accessibility Issue	Ref.	Recommendation(s)	Location(s)	Unit	# of Units	Comment	P1 Short-Term	P2 Medium-Term	P3 Long-Term
C.5.0	EMERGENCY SYSTEMS	- FIRE	& LIFE SAFETY ISSUES							
General Comments	,		r, with fire pull stations provided at key locations, includ colour / tonal contrasted blue and clear plastic protecti	,			s well with lighter wa	all colours.		
C.5.1	Fire alarm pull stations: Typically mounted too high for reach by users of mobility aids, above 1200 mm. (Sampled at exit door, main corridor, 2nd floor)	C18	Lower fire alarm pull station controls that are provided along accessible routes, as interior upgrades are implemented over time. Patch and repair previous mounting locations. No Cash Allowance is identified at this time.	Various locations, throughout interior.	\$1,500.00 ea.		Facility Management Review			
C.5.2	Visual alarms: None provided for users who are Deaf.		Integrate and coordinate installation of visual alarm strobes to accommodate users who are deaf (assumed existing system can be adapted). Placement of visual alarms to be determined based on detailed review of current alarm system. To be validated by Facility Manager if existing system can be upgraded. Consider upgrade if interior is renovated in the future. Prioritize for high use locations such as public meeting room and washrooms (2nd floor).	Throughout interior.	NA		Detailed Study Required			





		Photo			Cost per		Additional	Bud	get Allowance	e (\$)
Ref#	Accessibility Issue	Ref.	Recommendation(s)	Location(s)	Unit	# of Units	Comment	P1 Short-Term	P2 Medium-Term	P3 Long-Term
C.5.3	Evacuation procedures: None formally identified during audit for users with disabilities. However, typical evacuation signage is posted. Fire & Life Safety: No posted plan was identified, specifically referencing accessibility. Plans appear to be strategically posted.		City and Facility Manager to validate formal emergency evacuation policies, procedures and practices at this location, including means of egress for users of mobility aids and people with varying disabilities. This includes addressing evacuation from areas where there is no direct exit to grade and posting of information for Visitor's to the building and Staff, as required. Review feasibility of providing Areas of Refuge and / or provision of evacuation chairs on each floor. Provide Staff Training and Awareness as required, over both the short and long terms. Note: Coordinate training with development of internal policies and related procedures. Coordinate and Consult with City Fire Department / personnel.	Throughout interior.	NA	NA	Policy / Practice / Procedure Review			
C.5.4	General: Stair access only is provided for emergency evacuation routes. Primary and alternate exit routes are identified in evacuation signage that is posted. No braille / tactile features are provided. Elevator is not identified as a Fire Fighter's elevator through signage.	C22, C23	Refer to C.5.3. Evacuation strategies for users with various types of disabilities to be developed and/or confirmed (e.g., Buddy System; Use of evac-chairs at exit stairwells).	Throughout interior.	NA	NA	Policy / Practice / Procedure Review			
							Cost Summary	\$0.00	\$0.00	\$0.00
							Total Cost C.5.0		\$0.00	





	Accessibility Issue	Accessibility Issue Photo Ref.	Accessibility Issue Location(s)	Cost per	r # of Units	Additional	Budget Allowance (\$)			
Ref#	Accessibility Issue		Recommendation(s)	Location(s)	Unit	# of Units	Comment	P1 Short-Term	P2 Medium-Term	P3 Long-Term
C.6.0	Public Amenities - Pu	JBLIC T	ELEPHONES, DRINKING FOUNTA	AINS, ETC.						
General Comments	No interior public amenities were idea	ntified throu	ghout interior.							
	Drinking Fountain: No accessible drinking fountain is provided.		Provide at least one accessible fountain in facility (e.g., washroom vestibule area / main entrance lobby).	Washroom vestibule area (adj. main entrance), 2nd floor.	\$3,500.00 Cash Allowance	NA	Cash Allowance Recommended	\$5,000.00		
							Cost Summary	\$5,000.00	\$0.00	\$0.00
							Total Cost C.6.0		\$5,000.00	





	Accessibility Issue	Photo			Cost per		Additional	Buc	lget Allowance	: (\$)
Ref#	Accessibility Issue	Ref.	Recommendation(s)	Location(s)	Unit	# of Units	Comment	P1 Short-Term	P2 Medium-Term	P3 Long-Term
C.7.0	CARD ACCESS SYSTEM	//S AND	BUILDING SECURITY SYSTEMS							
General Comments	Not applicable - None provided at thi	s location.								
									1	
							Cost Summary	\$0.00	\$0.00	\$0.00
							Total Cost C.7.0		\$0.00	











Typical overhead collection / space identification signage.



Typical overhead collection / space identification signage.



Typical stack signage, (Adult-non-fiction 973-998): Colour contrast is suitable, however, mounting is too high and print size is small for legibility. No braille / tactile features or alternate accessible signage provided.



Typical stack signage: Colour contrast is suitable. Print size is typically small, with no braille / tactile features or alternate accessible signage provided.



Catalogue Computer Desk: Identification signage text is too small with limited colour contrast.




Catalogue Computer Desk: Identification signage text is too small with limited colour contrast.







Interior lighting, Staff Office (example): Generally, additional task lighting is available and used based on staff preferences.



C10 Meeting Room: Directional signage text is too small.



Office identification Signage (Typical): Colour contrast is suitable. Print size is typically small, with no braille / tactile features or alternate accessible signage provided.



Meeting Room: Directional signage text is too small.



Overhead identification signage for community information displays. Text is large size with suitable colour contrast. Some signage design is inconsistent.



Meeting Room: Directional signage text is too small.







Meeting Room: Identification signage text is too small. No accessibility features identified (e.g., tactile / braille).



Meeting Room: View of interior floor space and flexible furniture (tables/chairs).



Meeting Room: Identification signage text is too small. No accessibility features identified (e.g., tactile / braille).



Exit Stair (adj. to Meeting Room): Assumed alarm is activated when door is opened as signage indicates "emergency exit only". Stair was not reviewed.



C15
Light switch is mounted too high and requires twisting of wrist to activate. Posted signage is cluttered.



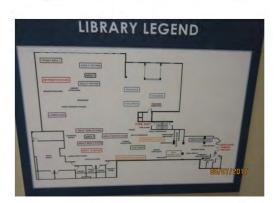
C18 Exit Stair (adj. to Meeting Room): Fire alarm pull is mounted too high. Appeared to be typical condition throughout.







Book Return and Information Signage: Suitable colour contrast is provided. Print size is typically small, with no braille / tactile features or alternate accessible signage provided.



Directory: No accessibility features identified.

Print is typically small.



Fire Evacuation Procedures / Directory: Typically posted at strategic locations. No accessibility features identified. Print is typically small.



Fire Evacuation Procedures: Typically posted at strategic locations. No information specific to accessibility was identified.



Fire Evacuation Procedures / Directory: Typically posted at strategic locations. No information specific to accessibility was identified.



Book Return, elevator lobby (ground floor, mall): ldentification sign has large print and suitable colour contrast. Overhead library identification signage does not have strong colour contrast.





SECTION D: Special Facilities, Spaces & Environments





D.1.0 GENERAL COMMENTS

Special Facilities, Spaces and Environments:

This section reviews accessibility features related to:

- 1. Meeting Rooms & Assembly Areas;
- 2. Library Areas; and
- 3. Offices.

The following summary observations were made at the time of the audit:

- (a) Generally, circulation throughout Library is suitable for all users, with some exceptions as identified in this report. Floor space and aisles are well maintained.
- (b) Meeting Rooms and Study Areas are typically suitable for accommodations to be made. Some upgrades related to entrances are required for accessibility.
- (c) Staff assistance / customer service may be required for using some specialized equipment, such as computer stations used for catalogues, research or check out services. No adaptive equipment was identified for users with diverse disabilities through signage.
- (d) Generally, staff accommodations would need to be made with existing furniture for private offices. Furniture appears to be flexible and could be re-arranged for staff with disabilities as required.







SECTION D: SPECIAL FACILITIES, SPACES & ENVIRONMENTS

					Cost per			Buc	lget Allowance	e (\$)
Ref#	Accessibility Issue	Photo Ref.	Recommendation(s)	Location(s)	Unit	# of Units	Additional Comment	P1 Short-Term	P2 Medium-Term	P3 Long-Term
D.2.0	ASSEMBLY AREAS, ACT	TIVITY	ROOMS & MEETING ROOMS							
General Comments	separation if needed.	• /	dentified through door mounted signage. Two (2) double central corridor, adjacent to main elevator lobby. Entrar			·				
D.2.1	Main Entrance(s): Clear door width, 810 mm minimum (or 860 mm min recommended). 760 mm clear width is provided at single door leaf and is not compliant. Lever door hardware is accessible. Double doors are provided. No power door operator is provided. Door is secured. No door glazing is provided. Note: 850 mm (min) clear width meets National Building Code requirement. 860 mm (min) is recommended as best practice.	D1, D2	Equip one entrance with power door operator and suitable controls that allows both doors to open simultaneously when activated. Provide International Symbol of Accessibility decal to identify accessible entrance doors. Long Term Planning: Establish a "Door Upgrade Program" based on prioritization of doorways (e.g., clear width / hardware/ vision panels / power door operator provision). Note: First set of doors appears to be main entrance and most frequently used since it is closest to elevator lobby.	Meeting Room, 2nd floor.	\$3,500.00	NA		\$3,500.00		
			Upgrade double doors to provide 860 mm clear width, accessible door hardware and vision panels. Coordinate with previous if doors require replacement as a high priority and based on level of use.	Meeting Room, 2nd floor.	\$10,000.00		Cash Allowance Recommended		\$10,000.00	





SECTION D: SPECIAL FACILITIES, SPACES & ENVIRONMENTS

					Cost per			Bud	get Allowance	e (\$)
Ref#	Accessibility Issue	Photo Ref.	Recommendation(s)	Location(s)	Unit	# of Units	Additional Comment	P1 Short-Term	P2 Medium-Term	P3 Long-Term
D.2.2			Provide staff / public accommodations based upon request. City Staff to address customer service issues (ongoing basis) and provide requested accommodations in advance for all users of all ages and abilities. Ensure all priority information is posted at accessible height range, lower portion of display board. This may include adjusting furniture and aisle clearances and maintaining consistent accessibility requirements at all times, recognizing furniture is flexible and clear widths may be reduced at times. Consider providing an adjustable height work/seating table and accessibility options for seating (e.g., adjustable with arm rests) when upgrading furniture in future.	Meeting Room, 2nd floor.	NA	NA	Policy / Practice / Procedure Review			





SECTION D: SPECIAL FACILITIES, SPACES & ENVIRONMENTS

Ref#	Accessibility Issue	Photo Ref.	Recommendation(s)	Location(s)	Cost per Unit	# of Units	Additional Comment	Budget Allowance (\$)		
								P1 Short-Term	P2 Medium-Term	P3 Long-Term
D.2.3	Assistive Listening Device (ALD): None identified for the facility, through signage. No International Symbol for Hearing Loss pictograph was identified, to indicate the availability of an ALD or related equipment.		Provision of ALD system to be validated by City. A cash allowance is recommended, assuming no ALD is available. At minimum, provide a portable assistive listening device (e.g., with suitable # of receivers) and/or hearing loop system, for users with hearing loss, that is made available upon request. If portable, device may be suitable for use throughout facility (e.g., other meeting/boardrooms or customer service counter). Install For options, refer to the Better Hearing Solutions website: http://www.betterhearingsolutions.ca		\$5,000.00		Facility Management Review	\$5,000.00		
							Cost Summary	\$8,500.00	\$10,000.00	\$0.00
							Total Cost D.2.0	\$18,500.00		





					Cost per			Buc	lget Allowance	e (\$)
Ref#	Accessibility Issue	Photo Ref.	Recommendation(s)	Location(s)	Unit	# of Units	Additional Comment	P1 Short-Term	P2 Medium-Term	P3 Long-Term
D. 3.0	LIBRARY									
General Comments										
D.3.1	Information Desk: No lowered section of transaction counter is provided, with top surface mounted at standing height only, at 1010 mm high. No knee space is provided below. Side approach only is provided for users of wheeled mobility aids. There is ample clear floor space in front for users of mobility aids. No assistive listening device identified through signage. Overhead identification signage is provided, with large print and suitable colour contrast (red text on beige background).	ŕ	Provide a lowered accessible transaction counter on both sides. Install counter hearing loop system when upgrading counter. Note: In short term, provision of a flip-down shelf / writing surface on public side may be a suitable accommodation.	Information desk, 2nd floor.	\$2,500.00 ea.	1	Cash Allowance Recommended	\$2,500.00		
D.3.2	,	D22, D23	Provide 2 locations (1 for each group of computer tables) with adaptive / accessible computer equipment, for library reference services / internet access etc. Provide height adjustable chairs (with back & arm supports) at accessible locations. Provide accommodations based upon request. Staff assistance / customer service may be required for this specialized equipment. Ensure all staff are trained to provide Customer Service for People with Disabilities in a library environment.	Library Catalogue / Reference Area.	\$5,000.00 ea. (set of specialized equip.)	2	Staff Training / Awareness	\$5,000.00	\$5,000.00	





					Cost per			Bud	get Allowance	÷ (\$)
Ref#	Accessibility Issue	Photo Ref.	Recommendation(s)	Location(s)	Unit	# of Units	Additional Comment	P1 Short-Term	P2 Medium-Term	P3 Long-Term
D.3.3	Catalogue Workstations: Designed for standing height and use only. Identification signage is too small (mounted on wall). Refer to Section C.4.0. for recommendations re: signage.	D38	Provide information and directional signage (accessible format - large print, colour contrast etc.) to guide users to location of accessible catalogue workstation that is available. Ensure staff have training for customer service for people with disabilities.	Catalogue Computer Desk (adj. to Community Lounge).	NA	NA	Staff Training / Awareness			
D.3.4	Workstations: Top of work surface at 814 mm, with 770 mm knee space below, with ample clear width (750 mm) and depth is suitable for users of wheeled mobility aids. Height adjustable chairs (with back & arm supports) are provided. Circulation around tables is suitable and floor space is well maintained. Some aisle clear width is limited at 940 mm wide (between desk and DVD		Provide at least one height-adjustable work station (e.g., top surface), in highest-use area. Provision of height-adjustable workstations to be monitored over time, as additional tables to be provided based upon request(s) for accommodation. Staff to monitor circulation routes and reconfigure where possible to provide 1100 mm clear width (minimum).	Sight & Sound. (sampled)	\$2,500.00 Cash Allowance	1	Facility Management Review		\$2,500.00	
	Collection). Alternate routes are typically available.									
D.3.5	D-pull hardware and range of heights (300 to 1100 mm) provided for drawers are generally accessible. However, lowest drawers are not at an accessible height for reaching by some users. Additionally, obtaining DVD's from drawers may also be difficult	D10	Provide accommodations based upon request. Staff assistance may be required based upon request including use of upper & lower drawers.	DVD Collection, Sight & Sound. (sampled)	NA	NA	Policy / Practice / Procedure Review			





					Cost per			Bud	lget Allowanc	e (\$)
Ref#	Accessibility Issue	Photo Ref.	Recommendation(s)	Location(s)	Unit	# of Units	Additional Comment	P1 Short-Term	P2 Medium-Term	P3 Long-Term
D.3.6	Reading / Work Table: Top surface at 736 mm, with 708 mm knee space below, with ample clear width (open) and depth is suitable for users of wheeled mobility aids. Cushion chairs: Top of seat is generally too high at 490 mm. Armrests are provided.	D47	Provide accommodations based upon request. This includes assisting with provision of alternate seating options (e.g., adjustable chairs may be available from other areas).	Cultures, Northern Collection.	NA	NA	Policy / Practice / Procedure Review			
D.3.7	Reading / Work Table: Top surface mounted for standing height only with high stool seating options.	D39	Provide accommodations based upon request. When upgrading furniture, provide a lowered and accessible surface and seating option that is integrated with the higher tables.	Community Lounge / Cultures.	\$2,500.00 Cash Allowance	NA	Policy / Practice / Procedure Review		\$2,500.00	
D.3.8	Reading / Work Table: Typical seating and tables are flexible to accommodate diverse users.	D16, D40, D44	includes assisting with provision of alternate seating	Adult Non- Fiction Area; Community Lounge. (sampled)	NA	NA	Policy / Practice / Procedure Review			
D.3.9	Self-Checkout Equipment: Screen is mounted too high, and is intended for standing height. Partial knee space is provided below.		Provide information and directional signage (accessible format - large print, colour contrast etc.) to guide users to main circulation desk for assistance. Ensure staff have training for customer service for people with disabilities. When upgrading, provide a lowered and accessible work surface, equipment and controls for self-check- out.	Self-Checkout.	\$150.00 (signage) \$10,000.00 Cash Allowance (Self- checkout equip.)	NA	Policy / Practice / Procedure Review	\$150.00		\$10,000.00





					Cost per			Bud	lget Allowance	e (\$)
Ref#	Accessibility Issue	Photo Ref.	Recommendation(s)	Location(s)	Unit	# of Units	Additional Comment	P1 Short-Term	P2 Medium-Term	P3 Long-Term
D.3.10	Work / Reading Tables: (Typical) Top surface 770 mm high and knee space below at 739 mm high, which is suitable. Ample clear width and suitable depth is provided below. Top surface of chair is 487 mm (+/-) which is suitable.		Provide accommodations based upon request. This includes assisting with provision of alternate seating options (e.g., adjustable chairs may be available from other areas).	Work Area (between Adult Fiction & Kids Area).	NA		Facility Management Review			
D.3.11	1100 mm (min). Clear width is typically suitable at 1100 mm or more for majority of book stack aisles.	D14, D15, D24,	Re-position stacks during future interior upgrades.	Sight & Sound Area; Adult Non- Fiction; Youth. (sampled) Refer to Mapping	NA		Facility Management Review			
D.3.12		D15	Provide accommodations as required in short term, based upon request. No upgrade recommended at this time. Reconfigure shelving if renovated in future.	Reading Area, Cultures Section; Adult Non-Fiction. (sampled)	NA	NA	Policy / Practice / Procedure Review			





					Cost per			Bud	get Allowanc	e (\$)
Ref#	Accessibility Issue	Photo Ref.	Recommendation(s)			# of Units	Additional Comment	P1 Short-Term	P2 Medium-Term	P3 Long-Term
D.3.13	Magazine Racks: Shelving Heights A range of shelving heights is typically provided. Top shelf mounted at 1565 mm high which is too high for users of mobility aids.	D42	Provide accommodations as required in short term, based upon request. Place priority information or most requested documents at accessible height if possible. No upgrade recommended at this time. Reconfigure shelving if renovated in future.	Community Lounge.	NA	NA	Policy / Practice / Procedure Review			
D.3.14	General Circulation: Typically suitable (1500 mm clear width or more) and well maintained throughout. Clear width is reduced in some areas where furniture, magazine racks and storage cabinets are placed too close together. Generally, alternative accessible routes are available.	D25	Provide accommodations as required in short term, based upon request. Reposition furniture / racks / tables & chairs to ensure maximum available floor space and clear width for aisles is provided for circulation by users of mobility aids.	Sight & Sound Area; Kids Area; Adult Non- Fiction Area. (sampled) Refer to Mapping	NA	NA	Maintenance Required			
D.3.15	General Circulation: Typically suitable (1500 mm clear width or more) and well maintained throughout.	D29, D31,	Staff to monitor conditions and ensure circulation routes and areas are maintained recognizing users can move tables and furniture, resulting in temporary barriers.	Adult Non- Fiction Area; Kids Area. (sampled)	NA	NA	Maintenance Required			
							Cost Summary	\$7,650.00	\$10,000.00	\$10,000.00
							Total Cost D.3.0		\$27,650.00	





					Cost per			Bud	dget Allowanc	e (\$)
Ref#	Accessibility Issue	Photo Ref.	Recommendation(s)	Location(s)	Unit	# of Units	Additional Comment	P1 Short-Term	P2 Medium-Term	P3 Long-Term
D.4.0	D.4.0 OFFICE ENVIRONMENTS									
General Comments	Services, Magazine Archives and Sta Three (3) private offices are provided the audit. This space appears to be fl made. Generally, staff accommodations would full redesign of work area layouts a upon final design and options consider the state of the	If Room we (Library Managery) (L	nave same design features for entrances. One space vere not reviewed. anager / Public Service Librarian / Librarian Technician ture accommodations if required. Typically, floor space be made with existing furniture, which appears to be flue required, including functional programming and review of the City's procurement requirements that addressed the control of the City's procurement requirements that addressed the control of the City's procurement requirements that addressed the control of the City's procurement requirements that addressed the control of the City's procurement requirements that addressed the control of the City's procurement requirements that addressed the control of the City's procurement requirements that addressed the control of the City's procurement requirements that addressed the control of the City's procurement requirements that addressed the control of the City's procurement requirements that addressed the control of the City's procurement requirements that addressed the control of the City's procurement requirements that addressed the control of the City's procurement requirements that addressed the control of the City's procurement requirements that addressed the control of the City's procurement requirements that addressed the control of the City's procurement requirements that addressed the control of the City's procurement requirements that addressed the control of the City's procurement requirements that addressed the control of the City's procurement requirements that addressed the control of the city's procurement requirements that addressed the control of the city's procurement requirements the control of the city's procurement requirements the control of the city's procurement requirements the control of the city o	n). A private Write e and furniture in exible and could be of occupancy restricted for the future purchase.	r's Room is proffice areas the re-arrange needs etc., to see for furniture	rovided adjacen nroughout the f d for staff with a address acces	nt to Library Manag acility appears to b disabilities as requi sibility requirement	er's Office and e flexible for so red. s. Budget can	I was occupied ome accommod	at the time of dations to be





					Cost per			Budget Allowance (\$)			
Ref#	Accessibility Issue	Photo Ref.	Recommendation(s)	Location(s)	Unit	# of Units	Additional Comment	P1 Short-Term	P2 Medium-Term	P3 Long-Term	
D.4.1	Offices and Work Related Areas: General use, design & circulation. Lever door hardware is accessible, for entrance. Entrance door clear width is suitable. Typically, limited clear floor space due to furniture and equipment placement. No specific accessible features were identified. No accessible or adjustable desks identified. Typical furniture is not accessible, including work surfaces. Maneuverability is typically limited with the need to reconfigure furniture/layout to provide any future accommodations for users of mobility aids.		(minimum) based on any requested accommodation (to be located as required and coordinated with other		\$5,000.00 Cash Allowance	NA	Policy / Practice / Procedure Review		\$5,000.00		
							Cost Summary	\$0.00	\$5,000.00	\$0.00	
							Total Cost D.4.0		\$5,000.00		











Approach to entrances to Meeting Room.
Entrance doors have strong colour contrast for users with vision loss. Lever door hardware is suitable.



Meeting Room: Generally, furniture is portable and flexible, with ample floor space for accommodations.



Entrance to Meeting Room: Identification signage text is too small with limited colour contrast. Lever door hardware is accessible. Clear door width is suitable if double doors activated at same time.



Meeting Room: Generally, furniture is portable and flexible, with ample floor space for accommodations.



Entrance to Meeting Room: No power door operator is provided. Clear door width is suitable due to double doors, however, clearance for single leaf is non-compliant. No power door operator is provided.



Meeting Room: Typical work surfaces are accessible. Chairs do not have arm supports.







Typical aisle between book stacks / shelving (Sight & Sound Area): Circulation clear width is suitable but also is reduced for some areas.



Sight & Sound Area: Some aisle clearances between study tables are too narrow for users of mobility aids, however, alternate circulation routes are available.



Typical aisle between book stacks / shelving (Sight & Sound Area): Circulation clear width is suitable.



Reading Area, Cultures Section: Typical aisle clear width is suitable and well maintained. A range of shelving heights are provided.



Sight & Sound Area: Some aisle clearances between study tables are too narrow for users of mobility aids, however, alternate circulation routes are available.



Adult Section: Typical aisle clear space between stacks and fixed walls are suitable.



D10





Adult Section: Some aisles between stacks have limited clear width.



Seating Area, centre of library: Typical seating and tables are flexible to accommodate diverse users.



Adult Section: Some aisles between stacks have limited clear width.



Youth Section: Clear width for circulation is limited in some areas.



Adult Section: View of typical clear width which is suitable for most book stack aisles.



Youth Section: Clear width for circulation is limited in some areas.







D19 Sight & Sound Area, Typical seating / work tables for study / reading: Typical seating and tables are flexible to accommodate diverse users.



Information Desk: No lowered, accessible section is provided.



Information Desk: No lowered, accessible section is provided on staff side.



View of work / study tables (typical, adjacent to Information Desk): Typical seating and tables are flexible to accommodate diverse users.



View of computer tables (typical): No adaptive computer equipment for accessibility was identified through signage. Appears accommodations can be made with desk & chair furniture.



Youth Section: Clear width for circulation is suitable in most areas.

D24







D25

Youth Section: Clear width for circulation is suitable in most areas.



D28

Kids Section: Clear width for circulation is suitable in most areas.



D26

Youth Section: Clear width for circulation is suitable in most areas. View of typical book stacks and aisle clear width.



D29

Kids Section: Clear width for circulation is suitable in most areas.



D27

Youth Section: Clear width for circulation is suitable in most areas.



D30 F

Reading Tables (adjacent to Youth Area): Typical seating and tables are flexible to accommodate diverse users.







D31

Kids Section: Clear width for circulation is suitable in most areas.



D32

Kids Section: Circulation for users of mobility aids is limited, with no turning space provided at one end.



D33

Kids Section: Clear width is limited between fixed column and book shelving.



D34

Clear width for circulation is limited in some areas. Generally, alternate accessible routes are also available.



D35

Adult Section, central aisle: Clear width for circulation is suitable in most areas.



D36

Community Lounge: Clear width for circulation is suitable in most areas.







Adult, Non-fiction Area: Generally, circulation is suitable. Some aisles are limited due to placement of book / magazine racks.



Catalogue Computer Desk: Standing height and use only. No lowered, accessible option.
Identification signage is too small.



Cultures / Community Lounge: High tables provided only, with no lowered, accessible options integrated.

D39



Community Lounge: Seating is flexible, however, placement may obstruct approach to some areas for users of mobility aids.



Cultures: High tables provided only, with no lowered, accessible options integrated.



Community Lounge: A range of shelving heights is typically provided.







Community Lounge: View towards self check-out counter.



Adult, Non-fiction Area: Some aisles are limited due to placement of book / magazine racks.



Community Lounge: Seating is flexible, however, placement may obstruct approach to some areas for users of mobility aids.



Pading Tables (adj. to Cultures / Community
Lounge): Typical tables are flexible to
accommodate diverse users. Cushion seats are
generally too high for accessibility.



Adult, Non-fiction Area: Some aisles are limited due to placement of book / magazine racks.



D48 Self-checkout (adj. to circulation desk at front):
Potential knee space below, obstructed by
furniture). Computer screen height is too high
and is for standing users only.







Office Entrance, Public Service Librarian: Lever door hardware is accessible and suitable clear width is provided.



Office, Public Service Librarian: Generally, accommodations can be made for accessibility.

Additional task lighting is provided.





Wildcat Cafe

FOR STAFF REVIEW D1 - March 2018

Prepared for:



Prepared by:



SPH Planning & Consulting Ltd 113 Miranda Avenue Toronto, ON M6B 3W8



Table of Contents

	Introduction	2	
	Facility Audit Summary	4	
	Site Mapping & Floor Plans	5	
	Barrier Removal Action Plan	6	
	Section A: Exterior Environments	A1	Section C: Building Systems, Controls and Communications
A.1.0	General Comments	A2	This Section Does Not Apply to this Facility (Based on type, size & use).
A.2.0	Site & Building Signage	A3	
A.3.0	Public Transportation – Transit Stops and Shelters	A4	
A.4.0	Parking and Passenger Loading Zones	A5	
A.5.0	Exterior Pedestrian Routes	A6	
A.6.0	Ramps	A7	
A.7.0	Stairs and Steps	A8	
A.8.0	Exterior Amenities and Street Furniture	A9	
	Section A Photos	A10	
	Section B: Interior Environments	B1	Section D: Special Facilities, Spaces and Environments
B.1.0	General Comments	B2	This Section Does Not Apply to this Facility (Based on type, size & use).
B.2.0	Building Entrances	В3	
B.3.0	Dining & Kitchen Areas	B5	
B.4.0	Interior Circulation Routes and Corridors	В6	
B.5.0	Doors and Doorways	В7	
B.6.0	Ramps	В7	
B.7.0	Stairs and Steps	В7	
B.8.0	Elevators, Lifts and Escalators	В8	
B.9.0	Washroom Facilities	В9	
	Section B Photos	B10	





1.0 INTRODUCTION

This Barrier Removal Action Plan identifies all work and upgrades required to make the Wildcat Cafe accessible, meeting the needs of all building users from a 'cross-disability' perspective. The overall goal of this project is to improve the level of accessibility experienced at this location by users with a broad range of disabilities. Accessibility compliance for this building was evaluated based on criteria established within the Ontario Building Code (OBC 2012, Section 3.8, including amendments for 2015), the Canadian Standards Association's "Accessible Design for the Built Environment" (B651-12, revised 2015) design standard, the AODA's Integrated Accessibility Standards Regulations (IASR) "Design of Public Spaces Standards" (Part IV.1, Accessibility Standards for the Built Environment), recognized "best practices" including the City of Calgary Accessibility Design Standards (2016) / BF Design Guide (2017), and the consultant's audit experience.

1.1 Report Organization

The Barrier Removal Action Plan is organized as a spreadsheet, following the headings used to describe a typical "journey sequence" a user might take, which is also used during the auditing process. This allows easy cross-referencing by municipal Staff and Facility Managers responsible for this location. The Action Plan consists of four (4) Sections:

- A: Exterior Environments
- **B: Interior Environments**
- C: Building Systems, Controls and Communications
- D: Special Facilities, Spaces and Environments

For each Section, detailed recommendations are provided to remove barriers and address any accessibility issues identified during the audit process. Priorities for removing barriers related to specific building elements and the location of barriers are also identified. Finally, estimates for removing barriers, based on the number of units involved or 'quantity', are identified to establish a detailed barrier removal budget for each section. Costing estimates reflect 2017 dollars and the Consultant's experience with similar building types and knowledge of existing pricing in today's construction market. Additionally, cost data for the Canadian construction industry was referenced as required to provide accurate estimates, based on Hanscomb's "Yardsticks for Costing" (current edition).

2.0 ESTABLISHING PRIORITIES

Priorities for barrier removal and prevention are identified based on the Consultant's professional opinion and experience. Generally, priorities reflect a variety of criteria to ensure a cross-disability approach is applied to each barrier removal activity. This approach recognizes that there were different types of barriers identified at this location that affect different types of disabilities. Priorities are important to provide a baseline for strategically removing barriers in the most cost effective ways. Overall, recommendations for barrier removal at this location are based on the following "high, medium and low" priority rating scale:

actions that have minor cost implications (e.g., temporary obstructions, maintenance issues).	0 to 2 Years
Priority 2 (Medium-Term): Essential items required to provide an acceptable level of access for persons with disabilities, and to be completed within the short term (e.g., highly used items). Generally relates to actions that need to be implemented as soon as it is practical.	Time period for implementation: 3 to 6 Years

Priority 3 (Long-Term): Items of best practice (e.g., Guidelines & CSA) and/or to be implemented when relevant area/element of the building is renovated, maintained, or upgraded. Often refers to actions that require significant structural alterations and construction costs, which would only be possible to implement over a long-term works schedule.

Priority 1 (Short-Term): Items giving immediate concern for safety or a significant barrier that requires prompt attention. Generally relates to a building code issue as well as

Time period for

Time period for implementation: 7 to 10 Years

This priority rating scale is designed as a framework only, for assisting with the implementation decision-making process. Overall, this scale should not be viewed as a 'rigid' evaluation tool, recognizing many priorities are very subjective in nature - what may be a considered a high priority for removing barriers related to one type of disability may not be seen as a high priority for another type.





3.0 BUDGET SUMMARY

Preliminary budget estimates for this location, itemized for each Accessibility Audit Report Section, are summarized as follows:

Section	Cost
A. Exterior Environments	\$27,750.00
B. Interior Environments	\$26,500.00
C. Building Systems, Controls & Communications	n/a
D. Special Facilities, Spaces & Environments	n/a
Total Cost	\$54,250.00

Preliminary budget estimates for this location, according to priority levels for each Accessibility Audit Section, are summarized as follows:

Section	Priority 1	Priority 2	Priority 3
A. Exterior Environments	\$7,750.00	\$20,000.00	\$0.00
B. Interior Environments	\$6,500.00	\$0.00	\$20,000.00
C. Building Systems, Controls & Communications	n/a	n/a	n/a
D. Special Facilities, Spaces & Environments	n/a	n/a	n/a
Total Cost	\$14,250.00	\$20,000.00	\$20,000.00

4.0 ADDITIONAL COMMENTS

The following Barrier Removal Action Plan provides a detailed overview of accessibility issues to be addressed at this location, individual priorities and preliminary cost estimates for each building or site element reviewed during the audit.





96/07/2017

FACILITY AUDIT SUMMARY



Date of Audit:

July 2017

Name of Auditor(s):

Shane Holten

Wildcat Café

Facility Information

Name:	Wildcat Café
Туре:	Restaurant / Café
Contact Person:	David Hurley
Address:	3507 Wiley Road
Date of Construction:	1937
Number of Floor(s):	1
Gross Floor Area (GFA) or Square Footage:	1,292 SF (120 sq. m)
General Layout & Configuration:	Dining Area, Public Washrooms, Kitchen, Exterior Deck



Accessibility Information

Estimated # of Total Parking Spaces:	0 (Note: On-street parking (5 spaces +/-) is available off of Raccine Road / Doornbos Lane)
Number of Accessible Parking Spaces:	0
Total # of Entrance(s):	2
Total # of Accessible Entrance(s):	0
Number of Public Entrance(s):	1
Number of Staff Entrance(s):	1






SITE MAPPING + FLOOR PLANS

1. Exterior Mapping: Wildcat Cafe











Building Exit



Pedestrian Route
















Accessible Seating Spaces































City of Yellowknife

Title:

Legend

Prepared by:



Project Name:

Accessibility Audit

Project #:

CoYK-010517


Date:

Sheet:

L-1

Secondary entrance/exit: stepped access only to exterior deck Stair access only to exterior deck

Main entrance: High threshold & transition



Wildcat Cafe

Address:

3904 Wiley Rd, Yellowknife, NT X1A 2L5

Title:

Site Plan

On-street parking area: No accessible spaces







Prepared by:



Project Name:

Accessibility Audit

Project #:

CoYK-010517

Date:

Sheet:

A-101









BARRIER REMOVAL ACTION PLAN

Section A: Exterior Environments

Section B: Interior Environments









A.1.0 GENERAL COMMENTS

Exterior Environments:

Key elements reviewed in this section include: site and building identification and information signage; parking; exterior pedestrian circulation routes; and street furniture / public amenities.

The following summary observations were made at the time of the audit:

- (a) No designated accessible parking spaces were identified.
- (b) Closest on-street parking area appeared to be off of Raccine Road / Doornbos Lane, with approximately five (5) spaces available. Additional on-street parking may be available off of Wiley Road and/or adjacent premises.
- (c) Informational and directional signage is typically limited and/or dated.
- (d) No public sidewalks were identified on streetscapes adjacent to the Wildcat Cafe.
- (e) Generally, no consistent provision of accessible seating or rest areas was identified throughout exterior.
- (f) Exterior deck is not accessible for users of wheeled mobility aids. Stair access only is provided.









		Photo	Recommendation(s)	Location(s)	Cost per Unit		Additional	Budget Allowance (\$)			
Ref#	Accessibility Issue	Ref.				# of Units	Comment	P1 Short-Term	P2 Medium-Term	P3 Long-Term	
	A.2.0 SITE & BUILDING SIGNAGE Building identification signage is mounted on front facade of this facility. Refer to Photos A10 and A11. However, it is intended to have faded, rustic look and typically no accessible design features were identification.										
General Comments	Building identification signage is mount The facility itself is prominent as a he			However, it is int	ended to have	faded, rustic lo	ook and typically n	o accessible d	esign features	were identified	
A.2.1	Signage: Site and building identification signage provision appears to be limited and difficult to identify facility when approaching. Text is typically dark black colour , which contrasts well with white background. However, it has intended rustic and faded "look" to convey historical background related to this location. Address identification signage was not identified.	A10, A11	Refer to A.2.2. Based on existing condition of facility and heritage context, upgrade is not considered a high priority or immediate need unless exterior renovations are undertaken. When upgrading exterior in future, provide new building and site identification signage, that is clearly visible and prominent, viewable when approaching from all sides and with full accessibility features integrated. This may be additional signage that is provided in addition to existing and preferred "rustic" signage and related displays.	Main entrance.	NA	Varies	Facility Management Review				
A.2.2	Informational / Directional Signage: Heritage information display is prominent on façade. No accessibility features were identified. Display / Bulletin Board is mounted too high.	A8	Install accessible display / signage with tactile and braille features. This can describe the facility and historical background for diverse users, including users with varying types of disabilities. Bulletin Board: Provide a lowered section and/or new board for posting key / priority information at accessible height.	Main entrance.	\$2,500.00	1	Maintenance Required	\$2,500.00			
A.2.3	Lighting: Daytime lighting conditions were reviewed only. Generally, lighting fixtures appear to be provided as part of exterior façade and / or canopy, including at exterior deck.		Validate illumination of exterior signage during night- time conditions. To be conducted by Facility Manager. Coordinate with Action C.2.1.	Throughout exterior.	Allow \$250.00 for external review	See Action C.2.1.	Facility Management Review	\$250.00			
							Cost Summary	\$2,750.00	\$0.00	\$0.00	
							Total Cost A.2.0		\$2,750.00		





		Photo		Cost per		Additional	Budget Allowance (\$)					
Ref#	Accessibility Issue	Ref.	Recommendation(s)	Location(s)	Unit	# of Units	Comment	P1 Short-Term	P2 Medium-Term	P3 Long-Term		
A.3.0	A.3.0 Public Transportation - Transit Stops & Shelters											
A.3.1	Not applicable. Not part of the scope	of this proje	ect.									
							Cost Summary	\$0.00	\$0.00	\$0.00		
							Total Cost A.3.0	\$0.00				





		Photo			Cost per		Additional	Bud	iget Allowance	e (\$)
Ref#	Accessibility Issue	Ref.	Recommendation(s)	Location(s)	Unit	# of Units	Comment	P1 Short-Term	P2 Medium-Term	P3 Long-Term
A.4.0	Parking & Passenger	R LOAE	ING ZONES							
General Comments	One parking area was identified, off of the No on-street parking spaces were identified.									
A.4.1		A1, A2, A11		Parking Area, off of Doornbos Lane.	\$2,500.00 Cash Allowance	Varies	Detailed Study Required		\$2,500.00	
							Cost Summary	\$0.00	\$2,500.00	\$0.00
							Total Cost A.4.0		\$2,500.00	





	Accessibility Issue	Photo Recommen			Cost per Unit	# of Units	Additional Comment	Buc	iget Allowance	(\$)
Ref#			Recommendation(s)	Location(s)				P1 Short-Term	P2 Medium-Term	P3 Long-Term
A.5.0	A.5.0 EXTERIOR PEDESTRIAN ROUTES									
General Comments			es and/or provision is very limited at this location, recog cine Roads. (Refer to Photos A1 to A7, A11)	gnizing that it appe	ears that the m	ajority of users	s would arrive at th	nis location by	vehicle. No sep	arated exterio
	General Provision: No clearly separated public sidewalk / route is provided, linked to accessible parking and main entrance. Note: Raccine roadway is significantly sloped.		Coordinate re-design and provision of clearly separated/marked public accessible route from site perimeter with other accessible parking lot upgrades (if implemented). Detailed review and design is required to identify provision of a new public sidewalks (e.g., concrete). Curb ramps and tactile walking surface indicators etc., may also be required. No cash allowance is identified at this time.	Wiley & Raccine Roads.	To be determined	Varies	Detailed Study Required			
							Cost Summary	\$0.00	\$0.00	\$0.00
							Total Cost A.5.0		\$0.00	





		Photo _			Cost per		Additional	Budget Allowance (\$)		
Ref#	Accessibility Issue	Ref.	Recommendation(s)	Location(s)	Unit	# of Units	Comment	P1 Short-Term	P2 Medium-Term	P3 Long-Term
A.6.0	RAMPS									
A.6.1	Not applicable. No exterior ramps are	e provided a	t this location.							
							Cost Summary	\$0.00	\$0.00	\$0.00
							Total Cost A.6.0		\$0.00	





		Photo			Cost per		Additional	Buc	dget Allowance	e (\$)
Ref#	Accessibility Issue	Ref.	Recommendation(s)	Location(s)	Unit	# of Units	Comment	P1 Short-Term	P2 Medium-Term	P3 Long-Term
A.7.0	STAIRS & STEPS									
A.7.1	General Provisions: Stair access only is provided to exterior deck. Open risers are potential tripping hazard. Handrails are oversized and difficult to grasp. Tread nosings are not high contrast.	A14, A15	Install closed risers. Install colour contrasted, non-slip carburundum strips on stair tread nosings. Provide TWSI on top landing as best practice. Provide accessible handrail on at least one side of main stair (entry to deck).	Exterior deck (front stairs)	\$3,500.00 Cash Allowance (handrail, TWSI & tread nosings)	2 sets		\$3,500.00		
A.7.2	Stepped access is provided to secondary entrance (e.g., for staff use and access to washrooms by visitor's).	A21	Provide handrail on at least one side of steps. Install colour contrasted, non-slip carburundum strips on step tread nosings.	Staff Entrance (steps).	\$1,500.00 Cash Allowance	Varies		\$1,500.00		
A.7.3	Stair access is provided to rear garden area (e.g., appears to be for Staff use only). Open risers are potential tripping hazard. Handrails are oversized and difficult to grasp. Tread nosings are not high contrast.		Install closed risers. Install colour contrasted, non-slip carburundum strips on stair tread nosings. Provide TWSI on top landing as best practice. Provide accessible handrail on at least one side of main stair (entry to deck). Note: Stair is for staff use only and appears to be lower level of use and priority.	Exterior deck (front stairs)	\$2,500.00 Cash Allowance (handrail, TWSI & tread nosings)	1 set	Facility Management Review		\$2,500.00	
							Cost Summary	\$5,000.00	\$2,500.00	\$0.00
							Total Cost A.7.0		\$7,500.00	





	A	Photo	2		Cost per		Additional	Bud	dget Allowance	e (\$)
Ref#	Accessibility Issue	Ref.	Recommendation(s)	Location(s)	Unit	# of Units	Comment	P1 Short-Term	P2 Medium-Term	P3 Long-Term
A.8.0	EXTERIOR AMENITIES &	STRE	ET FURNITURE							
A.8.1	Seating & Rest Areas: No accessible seating and rest areas were identified. A wooden bench is provided at main entrance but is generally not accessible.		assumption users typical arrive at this location by vehicle. Consideration for accessible seating and rest area options may be needed if renovations are considered in future. Providing a bench/rest area off of Wiley Street should be considered as part of any future streetscape improvements. To be reviewed by City and Facility Management.	Wiley and Raccine Roads.	\$5,000.00	TBD	Facility Management Review		\$5,000.00	
A.8.2	Exterior Deck: Stair access only is provided. Picnic Tables are not accessible.	A19	Refer to A.7.0 Provide a lower, accessible section of deck, with at least one (1) accessible picnic table and/or other accessible seating options. Note: Based on overall size of deck and the extent of the level change, ramp access does not appear to be feasible, unless integrated as part of a new deck in future.		\$7,500.00 Cash Allowance \$2,500.00 (Accessible picnic table)	Varies	Facility Management Review		\$10,000.00	
A.8.3	Amenities & Street Furniture: None identified.	A1 to A6, A10, A11	No upgrades required. Coordinate provisions with A.8.1.	Throughout exterior.	NA	Varies	Facility Management Review			
							Cost Summary	\$0.00	\$15,000.00	\$0.00
						Total Cost A.8.0 \$15,000.00				











On-street parking area, off of Raccine Road / Doornbos Lane.



No separated pedestrian route / public sidewalk is provided.



On-street parking area, off of Raccine Road / Doornbos Lane.



No separated pedestrian route / public sidewalk is provided.



No separated pedestrian route / public sidewalk is provided.



Approach to main entrance: No separated pedestrian route / public sidewalk is provided.







Raccine Road: Roadway is significantly sloped.
No separated, pedestrian sidewalk is provided.



Overhead building identification signage is mounted on façade but is generally not highly visible.



A8 Main entrance is not accessible due to elevation change and high threshold. A heritage display plaque is provided adjacent to main entrance.



Adjacent roadway and approach to main entrance and deck has significant slope.

Overhead building identification signage is mounted on façade but is generally not highly visible.



Main entrance is not accessible due to elevation change and high threshold.



Stair access only is provided to exterior deck.

Open risers are potential tripping hazard.

Handrails are oversized and difficult to grasp.

Tread nosings are not high contrast.

A12







A13 Stepped access only is provided to exterior deck.

No colour contrasted nosings are provided.

Handrail is oversized.



A16
View of exterior deck.



View of exterior deck (top landing of stair).



Secondary entrance (side): Stepped access only.



A15 Stepped access only is provided to exterior deck.
No colour contrasted nosings are provided.
Handrail is oversized. Open risers are not accessible.



View of exterior deck and picnic tables.

A18







Secondary entrance (side): Stepped access only.



A22 View of exterior staff area: Stepped access only, off of exterior deck.



Secondary entrance (side): Stepped access only.



View of exterior staff area: Stepped access only, off of exterior deck.



Secondary entrance (side): Stepped access only.









B.1.0 GENERAL COMMENTS

Interior Environments:

Due to overall conditions of this facility, with limited or no accessibility features provided, the recommended short term focus for upgrades is to provide accessibility to the main dining area as a priority, including upgrades related to main entrance.

The following summary observations were made at the time of the audit:

- (a) Generally, features and amenities are typically non-compliant, including main entrance (e.g., high transition/threshold, door hardware, & limited clear width for adjacent path of travel etc.). Overall design is not compliant with current accessible design standards/guidelines and expectations, however, it is also recognized that this facility is unique due to heritage considerations.
- (b) Washrooms and staff work areas are not accessible, including Kitchen.
- (c) Stepped access only is provided at side enrance to exterior deck.
- (d) Overall, additional strategies to accommodate users with varying types of disabilities will need to be considered by the City / Owner, including consideration for addressing customer service issues for users with disabilities in a restaurant context and/or providing staff accommodations (based upon request).







		Photo			Cost per		Additional	Bud	lget Allowance	: (\$)
Ref#	Accessibility Issue	Ref.	Recommendation(s)	Location(s)	Unit	# of Units	Comment	P1 Short-Term	P2 Medium-Term	P3 Long-Term
B.2.0	Building Entrances									
General Comments			sible, due to high transition / threshold. A side entrance/ oorway (steps). This entrance appears to be used prima					lue to elevatior	of deck (stairs	off of Raccine
B.2.1		B5	, ,	Main entrance (front).	\$5,000.00 Cash Allowance.	Varies	Facility Management Review	\$5,000.00		





	A coossibility leave	Photo	O Becommendation(s)	Photo	Location(s)	Cost per Location(s) Unit # of L		Additional	Buc	dget Allowance	e (\$)
Ref#	Accessibility Issue	Ref.	Recommendation(s)	Location(s)	Unit	# of Units	Comment	P1 Short-Term	P2 Medium-Term	P3 Long-Term	
	General Comments: Multiple steps off of exterior deck results in doorway being inaccessible at this time. Clear width appears to be available and/or potential modifications can be made. It appears doorway may also be kept propped open during regular operating hours (to be validated by facility manager).	A19, A20, A21	No upgrade is recommended at this time. Refer to recommendation A.8.2. Exterior decking is required to be level with doorway for accessibility and/or alternate ramping (which does not appear to be feasible based on overall size of deck).	Secondary entrance (side).	NA	NA	Major Capital Upgrade Consideration				
						Cost Summary		\$5,000.00	\$0.00	\$0.00	
						Total Cost B.2.0		\$5,000,00			





		Photo			Cost per		Additional	Buc	lget Allowance	e (\$)
Ref#	Accessibility Issue	Ref.	Recommendation(s)	Location(s)	Unit	# of Units	Comment	P1 Short-Term	P2 Medium-Term	P3 Long-Term
B.3.0	DINING & KITCHEN AR	EAS								
B.3.1	Circulation & Seating: Generally, circulation is suitable between tables. A side approach only is available for tables (e.g., knee space below, at one end of table, is obstructed by table supports/legs). Table top surface is mounted at 460 mm high which is suitable. Bench seat height is suitable at 465 mm high but does not have back or arm supports. Note: Lighting appears to be centrally controlled and/or operated by staff only. No operating controls for public were identified.	B6, B7, B9	Provide at least two accessible seating positions at tables (e.g., front and back options). Adapt existing and/or provide new table or alternate accessible seating option(s). Ensure staff at this location are provided with disability awareness / sensitivity training as part of City's / Owner's broader and ongoing staff training initiatives. No Cash Allowance for training of key Staff at this location is provided at this time. Note: Owner to review broader accessibility issues related to customer services in a restaurant context and addressing the needs of users with varying types of disabilities, including whether other options are available (e.g., online ordering / take-out etc.). If required, City should consider providing information re: accessibility conditions online, to assist users with understanding conditions, including areas where full access may not be available. Provide future accommodations as required and based on request.		\$1,500.00 Cash Allowance	NA	Cash Allowance Recommended	\$1,500.00		
B.3.2	Kitchen: Floor space and circulation is very limited and generally non-compliant. No accessibility features were identified. Only part of the area is accessed by public in order to use washrooms.		Provide staff and customer accommodations based upon request. Consider options for re-locating equipment where possible. No detailed upgrades recommended at this time. Overall, floor space is limited and not available for any expansion and/or to relocate large equipment.	Kitchen & Staff Areas.	NA	NA	Policy / Practice / Procedure Review			
							Cost Summary	\$1,500.00	\$0.00	\$0.00
							Total Cost B.3.0		\$1,500.00	





		Photo			Cost per		Additional	Bud	lget Allowance	: (\$)
Ref#	Accessibility Issue	Ref.	Recommendation(s)	Location(s)	Unit	# of Units	Comment	P1 Short-Term	P2 Medium-Term	P3 Long-Term
B.4.0	INTERIOR CIRCULATION	Rout	es & Corridors							
General Comments:	Generally, due to original design and	floor space	e constraints, interior circulation is typically limited, spec	cifically in back-of	-house areas (e.g., Kitchen).				
B.4.1		B6, B7, B9, B10	No upgrades recommended at this time.	Dining Area (front).	NA	NA	Facility Management Review			
B.4.2	Elevation Change: Servery Stepped access is provided only for staff work area / servery.	B8	No upgrades recommended at this time. Consider level access if interior renovations / upgrades are considered in future.	Servery (front).	NA	NA	Facility Management Review			
B.4.3		B5, B11, B14	Ensure flooring surfaces are not highly polished in order to prevent potential slipping hazards and problems with glare. Where matting is used, ensure edges are secured (e.g., double-sided adhesive tape, use of weighted mats and/or other measures). Ensure mats are well maintained in order to prevent tripping hazards for all users.	Throughout interior and Dining Area (front).	NA	NA	Maintenance Required			
							Cost Summary	\$0.00	\$0.00	\$0.00
							Total Cost B.4.0		\$0.00	





Dof#		Photo	Cost per		Additional	Budget Allowance (\$)				
Ref#	Accessibility Issue	Ref.	Recommendation(s)	Location(s)	Unit	# of Units	Comment	P1 Short-Term	P2 Medium-Term	P3 Long-Term
B.5.0 Doors & Doorways										
General Comments										An open
'							Cost Summary	\$0.00	\$0.00	\$0.00
							Total Cost B.5.0		\$0.00	

B.6.0	Ramps				
General	None provided at this location.				
Comments					
		Cost Summary	\$0.00	\$0.00	\$0.00
		Total Cost B.6.0		\$0.00	

B.7.0	Stairs & Steps				
General Comments	Stairs and steps that are applicable are addressed in other sections of this report.				
Comments					
		Cost Summary	\$0.00	\$0.00	\$0.00
		Total Cost B.7.0		\$0.00	





	Accessibility Issue	Photo	Location(s)	Cost per Unit	# of Units	Additional	Budget Allowance (\$)			
Ref#		Ref.	Recommendation(s)	Location(s)	Onit	# Of Office	Comment	P1 Short-Term	P2 Medium-Term	P3 Long-Term
B.8.0	ELEVATORS, LIFTS & I	Escal	ATORS							
General Comments	None provided at this location.									

Cost Summary	\$0.00	\$0.00	\$0.00
Total Cost B.8.0		\$0.00	





		Photo			Cost per		Additional	Bud	dget Allowanc	e (\$)
Ref#	Accessibility Issue	Ref.	Recommendation(s)	Location(s)	Unit	# of Units	Comment	P1 Short-Term	P2 Medium-Term	P3 Long-Term
B.9.0	Washroom Facilities	S								
General Comments			e located in between Dining Area (front) and Kitchen Ar	, ,	shrooms are pr	ovided.				
B.9.1	Provision: No accessible washroom is provided. Interior clear floor space of both washrooms is limited. Entrance door clear width is too narrow at 750 mm. Washroom #1: Interior floor space measured at 1570 wide by 1700 mm depth (+/-).	B11. B12, B13	Combine both existing washrooms to provide a universal washroom. Detailed design and review is required. Renovation may not be considered feasible for this facility. Note: An addition or expansion to the structure appears to be required to accommodate a new washroom. Alternatively, a portable accessible washroom could be a consideration if required and addressed with other accessibility upgrades recommended. This is not a preferred option, however, it is intended to reflect issue that extensive renovation may not be possible and/or there are heritage implications.	Unisex washrooms.	\$20,000.00 Cash Allowance	NA	Major Capital Upgrade Consideration			\$20,000.00
							Cost Summary	\$0.00	\$0.00	\$20,000.00
							Total Cost B.9.0		\$20,000.00	_











B1

View of entrance at side, off of exterior deck.



View of entrance at side, off of exterior deck, with stepped entry only.



Approach to main entrance, off of Raccine Road, with gently sloped transition.



B4

Main entrance: High threshold and openings for grating are not accessible.



Main entrance: Suitable clear width is provided.



Dining Area: Circulation is suitable for users of mobility aids. No accessible seating position was identified for tables.







Suitable clear width is provided at open doorway between washrooms and dining area.



Suitable clear width is provided at open doorway between washrooms and dining area.



Servery (front): Stepped access only.

B8



Washroom #1 entrance. Washroom is not accessible. Limited interior clear floor space.



Dining Area: Typical bench seating and tables.

No accessible seating positions available at tables (e.g., due to current design).



Washroom #2: Washroom is not accessible.
Limited interior clear floor space. Entrance doors are too narrow.







Washroom #2 entrance. Washroom is not accessible. Generally, entrance doors are too



Staff work area behind dining area. Corridor to kitchen and exterior patio.



Staff work area. Corridor to kitchen and exterior patio.



Staff work area. Corridor to kitchen and exterior patio. Clear width is not accessible for users of mobility aids.



View of Storage Area for equipment / supplies.



Staff work area. Corridor to kitchen and exterior patio. Clear width is non-compliant and space is very constrained overall.





Fire Hall

FOR STAFF REVIEW D1 - March 2018

Prepared for:



Prepared by:



SPH Planning & Consulting Ltd 113 Miranda Avenue Toronto, ON M6B 3W8



Table of Contents

	Introduction	2	
	Facility Audit Summary	4	
	Site Mapping & Floor Plans	5	
	Barrier Removal Action Plan	6	
;	Section A: Exterior Environments	A1	Section C: Building Systems, Controls and Communications
A.1.0	General Comments	A2	C.1.0 General Comments
4.2.0	Site & Building Signage	A3	C.2.0 Exterior Lighting
4.3.0	Public Transportation – Transit Stops and Shelters	A5	C.3.0 Interior Lighting
٩.4.0	Parking and Passenger Loading Zones	A6	C.4.0 Interior Signage and Wayfinding
A.5.0	Exterior Pedestrian Routes	A7	C.5.0 Emergency Systems - Fire and Life Safety Issues
A.6.0	Ramps	A9	C.6.0 Public Amenities - Public Telephones, Drinking Fountains
.7.0	Stairs and Steps	A10	Section C Photos
.8.0	Exterior Amenities and Street Furniture	A11	
	Section A Photos	A12	
;	Section B: Interior Environments	B1	Section D: Special Facilities, Spaces and Environments
3.1.0	General Comments	B2	D.1.0 General Comments
3.2.0	Building Entrances	В3	D.2.0 Assembly Areas, Activity Rooms and Meeting Rooms
3.3.0	Main Reception Areas and Lobbies	B5	D.3.0 Kitchens, Cafeterias and Dining Areas
3.4.0	Interior Circulation Routes and Corridors	В7	D.4.0 Office Environments
3.5.0	Doors and Doorways	В9	Section D Photos
3.6.0	Ramps	B11	
3.7.0	Stairs and Steps	B12	
3.8.0	Elevators, Lifts and Escalators	B14	
3.9.0	Washroom Facilities	B15	
	Section B Photos	B18	





1.0 Introduction

This Barrier Removal Action Plan identifies all work and upgrades required to make the **Fire Hall** accessible, meeting the needs of all building users from a 'cross-disability' perspective. The overall goal of this project is to improve the level of accessibility experienced at this location by users with a broad range of disabilities. Accessibility compliance for this building was evaluated based on criteria established within the Ontario Building Code (OBC 2012, Section 3.8, including amendments for 2015), the Canadian Standards Association's "Accessible Design for the Built Environment" (B651-12, revised 2015) design standard, the AODA's Integrated Accessibility Standards Regulations (IASR) "Design of Public Spaces Standards" (Part IV.1, Accessibility Standards for the Built Environment), recognized "best practices" including the **City of Calgary Accessibility Design Standards (2016) / BF Design Guide (2017)**, and the consultant's audit experience.

1.1 Report Organization

The Barrier Removal Action Plan is organized as a spreadsheet, following the headings used to describe a typical "journey sequence" a user might take, which is also used during the auditing process. This allows easy cross-referencing by municipal Staff and Facility Managers responsible for this location. The Action Plan consists of **four (4) Sections**:

- A: Exterior Environments
- **B: Interior Environments**
- C: Building Systems, Controls and Communications
- D: Special Facilities, Spaces and Environments

For each Section, detailed recommendations are provided to remove barriers and address any accessibility issues identified during the audit process. Priorities for removing barriers related to specific building elements and the location of barriers are also identified. Finally, estimates for removing barriers, based on the number of units involved or 'quantity', are identified to establish a detailed barrier removal budget for each section. Costing estimates reflect 2017 dollars and the Consultant's experience with similar building types and knowledge of existing pricing in today's construction market. Additionally, cost data for the Canadian construction industry was referenced as required to provide accurate estimates, based on Hanscomb's "Yardsticks for Costing" (current edition).

2.0 ESTABLISHING PRIORITIES

Priorities for barrier removal and prevention are identified based on the Consultant's professional opinion and experience. Generally, priorities reflect a variety of criteria to ensure a cross-disability approach is applied to each barrier removal activity. This approach recognizes that there were different types of barriers identified at this location that affect different types of disabilities. Priorities are important to provide a baseline for strategically removing barriers in the most cost effective ways. Overall, recommendations for barrier removal at this location are based on the following "high, medium and low" priority rating scale:

Priority 1 (Short-Term): Items giving immediate concern for safety or a significant barrier that requires prompt attention. Generally relates to a building code issue as well as actions that have minor cost implications (e.g., temporary obstructions, maintenance issues).	Time period for implementation: 0 to 2 Years
Priority 2 (Medium-Term): Essential items required to provide an acceptable level of access for persons with disabilities, and to be completed within the short term (e.g., highly used items). Generally relates to actions that need to be implemented as soon as it is practical.	Time period for implementation: 3 to 6 Years
Priority 3 (Long-Term): Items of best practice (e.g., Guidelines & CSA) and/or to be implemented when relevant area/element of the building is renovated, maintained, or upgraded. Often refers to actions that require significant structural alterations and construction costs, which would only be possible to implement over a long-term works.	Time period for implementation:

This priority rating scale is designed as a framework only, for assisting with the implementation decision-making process. Overall, this scale should not be viewed as a 'rigid' evaluation tool, recognizing many priorities are very subjective in nature – what may be a considered a high priority for removing barriers related to one type of disability may not be seen as a high priority for another type.



schedule.

7 to 10 Years



3.0 BUDGET SUMMARY

Preliminary budget estimates for this location, itemized for each Accessibility Audit Report Section, are summarized as follows:

Section	Cost
A. Exterior Environments	\$65,250.00
B. Interior Environments	\$274,000.00
C. Building Systems, Controls & Communications	\$350.00
D. Special Facilities, Spaces & Environments	\$22,500.00
Total Cost (All Sections):	\$362,100.00

Preliminary budget estimates for this location, according to priority levels for each Accessibility Audit Section, are summarized as follows:

Section	Priority 1	Priority 2	Priority 3
A. Exterior Environments	\$15,250.00	\$50,000.00	\$0.00
B. Interior Environments	\$18,500.00	\$45,500.00	\$210,000.00
C. Building Systems, Controls & Communications	\$350.00	\$0.00	\$0.00
D. Special Facilities, Spaces & Environments	\$2,500.00	\$20,000.00	\$0.00
Total Cost (By Priority):	\$36,600.00	\$115,500.00	\$210,000.00

4.0 Additional Comments

The following Barrier Removal Action Plan provides a detailed overview of accessibility issues to be addressed at this location, individual priorities and preliminary cost estimates for each building or site element reviewed during the audit.





FACILITY AUDIT SUMMARY



Date of Audit: July 2017

Name of Auditor(s):

Shane Holten

Fire Hall

Facility Information

Name:	Fire Hall
Туре:	Emergency Services
Contact Person:	Dave Hurley
Address:	100 Taylor Road
Date of Construction:	Unknown
Number of Floor(s):	2
Gross Floor Area (GFA) or Square Footage:	12,605 SF (1,171 sq. m.)
General Layout & Configuration:	Offices, Meeting/Assembly Rooms, Kitchen and Public Washrooms (Dormitories occupied at time of audit. Truck Bays Not reviewed)



Accessibility Information

Estimated # of Total Parking Spaces:	10 (Staff / Public) / 3 (City / Departmental vehicles)
Number of Accessible Parking Spaces:	0 - None identified through signage or pavement markings
Total # of Entrance(s):	3: 1 Public, 2 Staff (Note: Additional staff entrances/exits are part of Truck Bays)
Total # of Accessible Entrance(s):	0
Number of Public Entrance(s):	1
Number of Staff Entrance(s):	2 (Note: Additional staff entrances/exits are part of Truck Bays)





SITE MAPPING + FLOOR PLANS

1. Exterior Mapping: YK Fire Hall

2. Floor Plans: YK Fire Hall





Building Outline

Building Entrance

Building Exit

Stair or Step(s)

Pedestrian Route

Parking Lot

Accessible Entrance or Exit with Power Door Operator (PDO)

Non-Accessible Entrance or Exit

Accessible Parking Spaces

R Reception

Elevator / Elevating Devices

Ramı

Accessible Seating Spaces

Emergency Fire Alarm Pull Station

First Aid Station

Oefibrillator Station

Fire Extinguisher



Men's Accessible Washroom

Men's Accessible Change Room

Women's Washroom

Women's Accessible Washroom

Women's Accessible Change Room

Unisex Washroom

Unisex Accessible Washroom

Unisex Accessible Change Room

Change Room / Team Change Room



City of Yellowknife

Title:

Legend

Prepared by:



Project Name:

Accessibility Audit

Project #:

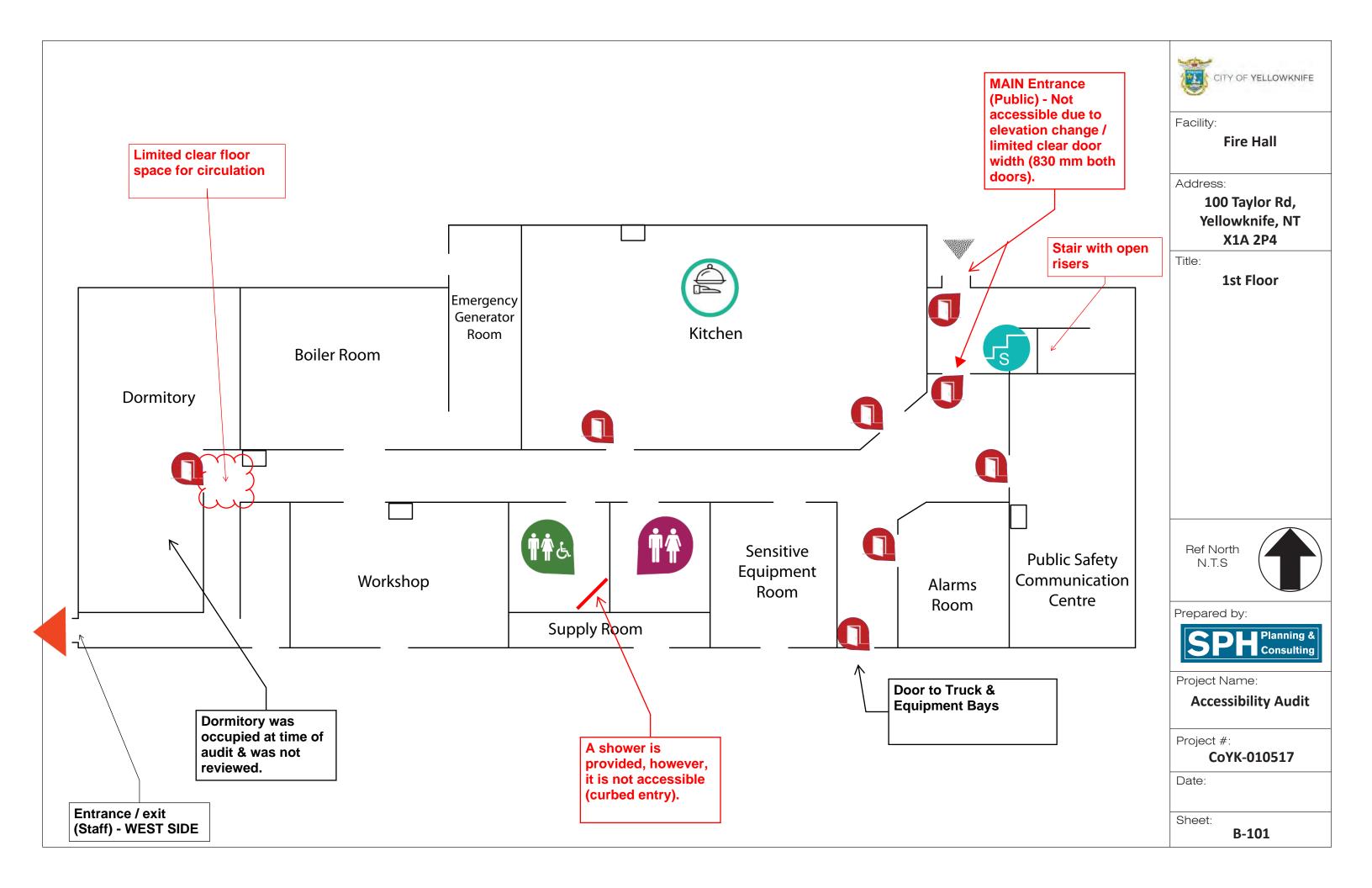
CoYK-010517

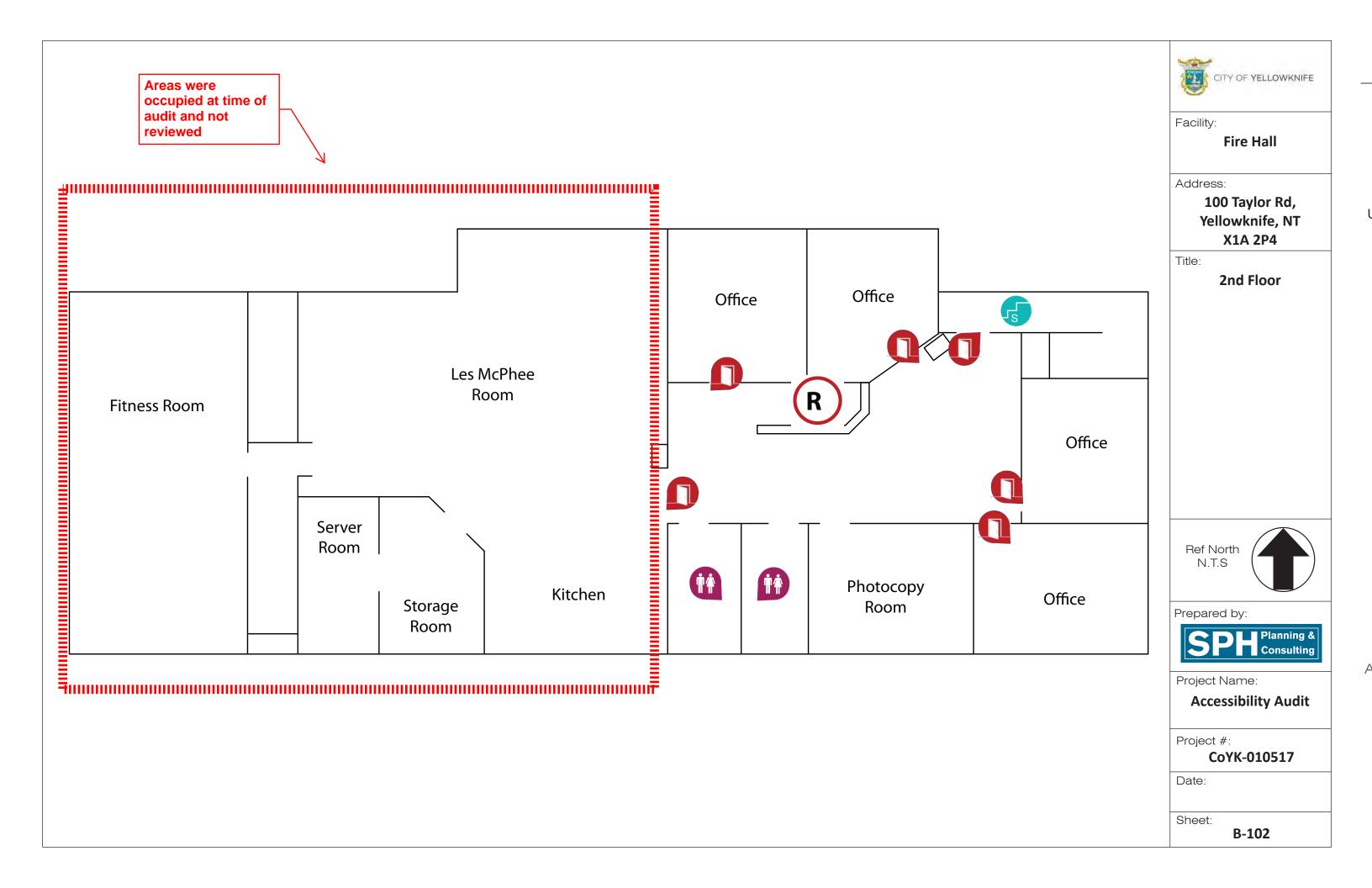
Date:

Sheet:

L-1









BARRIER REMOVAL ACTION PLAN

Section A: Exterior Environments

Section B: Interior Environments

Section C: Building Systems, Controls & Communications

Section D: Special Facilities, Spaces & Environments









A.1.0 GENERAL COMMENTS

Exterior Environments:

Key elements reviewed in this section include: site and building identification and information signage; parking; exterior pedestrian circulation routes; and street furniture / public amenities.

The following summary observations were made at the time of the audit:

- (a) There are no connected accessible pedestrian routes between site boundaries and existing public sidewalks (e.g., off of Franklin Avenue and Taylor Road). Main entrance is not accessible at this time.
- (b) No accessible parking spaces were identified through signage and/or pavement markings.
- (c) No overhead or Identification signage is provided at main entrance and it may be difficult to locate for some users that are unfamiliar with this facility (e.g., doorway is also recessed). Main entrance is not accessible due to high transition at threshold and elevation change at doorway.
- (d) Generally, no consistent provision of accessible seating or rest areas was identified throughout exterior. However, due to the type of facility and small site, exterior amenities are not expected to be extensive.







		Photo	Photo		Cost per		Additional	Budget Allowance (\$)		
Ref#	Accessibility Issue	Ref.	Recommendation(s)	Location(s)	Unit	# of Units	Comment	P1 Short-Term	P2 Medium-Term	P3 Long-Term
A.2.0	SITE & BUILDING SIGNA	GE								
General Comments	Site and building identification signag Colour scheme of exterior façade also	•	ent, located on corner of site, off of Franklin. (Refer to cility stand out (blue and red).	Photo A2).						
A.2.1	Signage: Site and building identification signage provision appears to be suitable (e.g., post mounted LED display, with City logo), but facility may difficult to identify when approaching from different sides (e.g., parking lot entrance, off of Taylor Road where there is limited to no site signage. However, facility is generally highly visible due to exterior colour scheme, prominence of emergency vehicles often outside etc. (Refer to Photo A5). Address identification signage was not identified.		Upgrade is not considered a high priority or immediate need unless exterior renovations are undertaken. Type of signage and provisions can vary significantly, including post-mounted versus facade mounted signage. No cash allowance identified. When upgrading exterior in future, provide new building and site identification signage, that is clearly visible and prominent, viewable when approaching different sides and with full accessibility features integrated. This is beneficial for users who may not be familiar with facility, including tourists.	Various locations, off of Franklin Ave. & Taylor Road.	Varies	Varies	Facility Management Review			
A.2.2		A10, A12	Consider installing identification/directional signage to guide users to location of entrance from public sidewalks, site perimetre and vehicle entry point(s) to parking areas. A preliminary cash allowance is identified, to provide new signage for main entrance. To be coordinated with upgrades recommended in Section B.2.0.	Parking Lot entrance (Taylor Road). Main entrance (north side).	Varies	Varies	Maintenance Required			





Ref#	Accessibility Issue	Photo Ref.	Recommendation(s)	Location(s)	Cost per Unit	# of Units	Additional Comment	Budget Allowance (\$)		
								P1 Short-Term	P2 Medium-Term	P3 Long-Term
A.2.3	Lighting: Daytime lighting conditions were reviewed only. Generally, lighting fixtures appear to be provided as part of exterior façade and / or canopy.		Validate illumination of exterior signage during night- time conditions. To be conducted by Facility Manager. Coordinate with Action C.2.1.	Throughout exterior.	Allow \$250.00 for external review	See Action C.2.1.	Facility Management Review	\$250.00		
							Cost Summary	\$250.00	\$0.00	\$0.00
						Total Cost A.2.0 \$250.00				





D. (#	Ref.	Photo				Additional	Budget Allowance (\$)			
Ref#		Unit	# of Units	Comment	P1 Short-Term	P2 Medium-Term	P3 Long-Term			
A.3.0	Public Transportati	on - T f	RANSIT STOPS & SHELTERS							
A.3.1	Not applicable. Not part of the scope	of this proje	ect.							
						(Cost Summary	\$0.00	\$0.00	\$0.00
							Total Cost A.3.0		\$0.00	





		Photo			Cost per		Additional	Bud	dget Allowance	e (\$)
Ref#	Accessibility Issue	Ref.	Recommendation(s)	Location(s)	Unit	# of Units	Comment	P1 Short-Term	P2 Medium-Term	P3 Long-Term
A.4.0	Parking & Passenger	R LOAD	ING ZONES							
General Comments	(2) parking for staff (e.g., private vehi	ehicles (easicles) and povided.	t side, front of building). Estimated total number of spa ublic (north side of building). Estimated total number o	f spaces is ten (1	0). No signage	is provided to	differentiate betw	een staff and p		
A.4.1	Provision & Design: No accessible spaces are provided (e.g., through post-mounted signage, pavement markings, access aisle provision and other signage). Note: At time of audit, main entrance was also not accessible. Existing asphalt appeared to show some disrepair and uneven surfaces.	A4, A5, A6, A10, A22, A27	Provide at least one, designated accessible parking space. Two accessible parking spaces preferred, with shared access aisle. To be coordinated with entrance upgrades (Refer to Section B.2.0). With some areas of parking lot significantly sloped (e.g., adjacent to main entrance, Refer to Photo A6), providing accessible spaces further away from main entrance on a level area may be required (Refer to Photo A9). Refer to Site Plan Mapping for additional comments and options. Additional Comments: 1. Link any new access aisles of accessible parking spaces to a clearly marked, safe, and continuous accessible route with level transitions as required leading to main entrance. 2. An access aisle and pedestrian route located at the front of accessible spaces should be provided to allow users to travel in front of parking spaces and not behind them.	Refer to Site Plan Mapping	\$5,000.00 Cash Allowance	Varies	Detailed Study Required	\$5,000.00		
							Cost Summary	\$5,000.00	\$0.00	\$0.00
							Total Cost A.4.0		\$5,000.00	





		Photo	Photo		Cost per	# 511 11	Additional	Budget Allowance (\$)				
Ref#	Accessibility Issue	Ref.	Recommendation(s)	Location(s)	Unit	# of Units	Comment	P1 Short-Term	P2 Medium-Term	P3 Long-Term		
A.5.0	A.5.0 EXTERIOR PEDESTRIAN ROUTES Exterior pedestrians routes are provided at site boundaries, along Franklin Avenue (Refer to Photos A1, A2, A3) and Taylor Road (Refer to Photos A7 & A8). No accessible pedestrian routes are provided that are											
General Comments			ooundaries, along Franklin Avenue (Refer to Photos A ry, as pedestrians would have to travel along drive aisl		aylor Road (Re	fer to Photos	47 & A8). No acce	essible pedestri	an routes are p	rovided that are		
A.5.1		A1, A2, A3, A6, A27	Coordinate re-design and provision of clearly separated/marked public accessible route from site perimeter with future renovations (e.g., other parking lot / entrance upgrades, if implemented). Detailed review and design is required to identify provision of a new public sidewalk (e.g., concrete). Curb ramps and tactile walking surface indicators etc., may also be required, where there are level changes. No cash allowance is identified at this time for full pedestrian route upgrades to address accessibility. An optional cash allowance for preliminary design is provided. Cash allowance for two (2) formal curb ramps (e.g., modification of existing), including suitable transitions, with TWSI and marking of drive aisle.	Approach, off of Franklin Ave.	\$10,000.00 To be determined (full upgrade) \$10,000.00 Cash Allowance (curb ramps)	Varies	Detailed Study Required	\$10,000.00	\$10,000.00			
A.5.2	General Provision: No clearly separated public sidewalk / route is provided linked to main entrance, off of Taylor Road. Existing transition is not designed as a formal accessible curb ramp. No tactile warning surface indicator is provided. Drive aisles are not marked.	A7, A8, A10	Coordinate with Study, A.5.1. Cash allowance for two (2) formal curb ramps (e.g., modification of existing), including suitable transitions, with TWSI and marking of drive aisle.	Approach, off of Taylor Road.	To be determined (full upgrade) \$10,000.00 Cash Allowance (curb ramps)	Varies	Detailed Study Required		\$10,000.00			





		Photo			Cost per		Additional	Buc	lget Allowance	e (\$)
Ref#	# Accessibility Issue	Ref.	Recommendation(s)	Location(s)	Unit	# of Units	Comment	P1 Short-Term	P2 Medium-Term	P3 Long-Term
A.5.3			Coordinate with Study, A.5.1. A cash allowance is identified, intended to cover partial costs related to upgrading the concrete surfaces and providing an accessible route to/from main entrance to proposed accessible parking options, as well as a level transition at main entrance. Widening of existing concrete surface is required. Upgrade is dependent upon location of proposed accessible parking and overall re-design of exterior area adjacent to main entrance. This also needs coordination with upgrades recommended for main entrance which is currently not accessible. Refer to B.2.0. Note: Existing pedestrian route to staff entrance/exit is generally suitable and is not a high priority for upgrading since this entrance is not accessible and/or designated for public use.	Approach, main entrance.	\$25,000.00 Cash Allowance	Varies	Major Capital Upgrade Consideration		\$25,000.00	
							Cost Summary	\$10,000.00	\$45,000.00	\$0.00
						Total Cost A.5.0 \$55,000.00				





	Accessibility Issue	Photo Ref Recommendation(s) Loca		Cost per		Additional	Bud	lget Allowance	e (\$)	
Ref#	Accessibility Issue	Ref.	Recommendation(s)	Location(s)	Unit	# of Units	Comment	P1 Short-Term	P2 Medium-Term	P3 Long-Term
A.6.0	Ramps									
A.6.1	Not applicable. No exterior ramps are	e provided a	at this location.							
						Cost Summary		\$0.00	\$0.00	\$0.00
						Total Cost A.6.0			\$0.00	





	Accessibility Issue	Photo Recommendation(s) Locati		Cost per		Additional	Buc	lget Allowance	(\$)	
Ref#	Accessibility Issue	Ref.	Recommendation(s)	Location(s)	Unit	# of Units	Comment	P1 Short-Term	P2 Medium-Term	P3 Long-Term
A.7.0	STAIRS & STEPS					_				
A.7.1	Not applicable at this location. No sta	airs or steps	identified throughout exterior.							
							Cost Summary	\$0.00	\$0.00	\$0.00
							\$0.00			





		Photo			Cost per		Additional	Bud	lget Allowance	e (\$)
Ref#	Accessibility Issue	Ref.	Recommendation(s)	Location(s)	Unit	# of Units	Comment	P1 Short-Term	P2 Medium-Term	P3 Long-Term
A.8.0	EXTERIOR AMENITIES &	STRE	ET FURNITURE							
A.8.1	Seating & Rest Areas: No accessible seating and rest areas were identified.		Coordinate with A.5.1 and related upgrades to pedestrian routes for main entrance, parking lot and site perimetre linkages. Providing a bench/rest area adjacent to proposed accessible parking spaces could be considered and/or adjacent to main entrance area, if coordinated with other exterior upgrades. A preliminary cash allowance is recommended. To be reviewed by City and Facility Management. Notes: There is limited to no landscaped areas at this location. Travel distance for users of mobility aids is very short from site perimetre (front and rear). Consideration for additional accessible seating and rest area options may be needed, depending upon expected level of public use related to site.	Main entrance area.	\$2,500.00	2	Cash Allowance Recommended		\$5,000.00	
A.8.2	Amenities & Street Furniture: None identified.		No upgrades required.	Throughout exterior.	NA	Varies	Facility Management Review			
							Cost Summary	\$0.00	\$5,000.00	\$0.00
							Total Cost A.8.0		\$5,000.00	





SECTION A PHOTOS: EXTERIOR ENVIRONMENTS







Franklin Avenue: Intersection of public sidewalk and entrance driveway. No Tactile walking surface indicators provided. Curb ramp transition is non-compliant. Drive aisle is not marked.



View of drive aisle and parking area for staff and service vehicles (north east side of site).



Franklin Avenue: Facility Identification Signage.



Public and staff parking lot, north side of site. No accessible parking spaces identified.



Franklin Avenue: Pubic sidewalk (north east side of site).



A6 Site is significantly sloped at north east side of site.







A7 Taylor Road, public sidewalk, west side of site.
No compliant curb ramp and no linked,
accessible route to main entrance. No tactile
warning surface indicator is provided. No site
signage and / or parking lot identification
signage.



View from Taylor Road: Approach to main entrance. No separated or marked accessible pedestrian route is provided.



Taylor Road, intersection of public sidewalk and driveway to parking lot: Drive aisle is not marked. no linked, accessible route to main entrance.



Emergency Generator Room: Stepped exit / entry.



View of staff entrance / exit, west side of site.

Appears to be used primarily as an exit. This area may be consideration for provision of new accessible parking space(s).



Main entrance: No accessibility features identified.







Approach to main entrance, from parking areas.



Main entrance area: Considerable slope at transition between sidewalk and drive aisle.



A14 Main entrance area: Running slope is suitable at 2.4%.



Considerable slope of 18.7%, at transition between drive aisle and sidewalk at main entrance, when approaching for parking lot.



Main Entrance: Stepped access only. Ramped threshold is in disrepair.



Main entrance area: Cross slope is steep and non-compliant for an accessible route at 3.9%,







Main entrance area: Running slope of sidewalk is suitable at 2.8%.



A20 Main entrance area: Eavestrough obstructs clear width and is a potential tripping hazard.



Main entrance area: Considerable slope at transition between sidewalk and drive aisle at 10.4%.

A21



View of approach to garages / truck bays & staff entrance/exit (east side) from parking areas.



Approach to staff entrance / exit (east side):
Cross-slope too steep at 4.2%.



Approach to staff entrance / exit (east side):
Running slope is suitable at 1.2%.







Approach to Garage entrance, from north side of site.



Garage Entrance (south east corner); Stepped access only. No accessibility features identified.



View of facility from public sidewalk and approach (north east side).

A27









B.1.0 GENERAL COMMENTS

Interior Environments:

Due to overall conditions of this facility, with limited or no accessibility features provided, as well as limited public use, the recommended short term focus for upgrades is to provide accessibility for the public on the main floor, including public washrooms. Detailed review and design is required to address accessibility in terms of upgrades related to the 2nd floor.

The following summary observations were made at the time of the audit:

- (a) Operations Services are currently provided on 1st floor. Administrative Services are provided on 2nd floor, including main reception desk. Existing call assist system in main entrance is not accessible, recognizing main entrance is not accessible. No elevator or lift is provided for access to the 2nd floor. Generally, detailed design and review is required to validate options for the provision of upgrades related to elevator.
- (b) Based on the size of this facility, there are generally a limited number of circulation routes and corridors. Interior Truck Bays and Equipment Areas were not reviewed and were not identified on floor plans. Key public and Staff areas were the focus of the audit.
- (c) Staff & public washrooms, including interior design, features and amenities are intended to be accessible, however, design does not meet current accessibility requirements and expectations. At least one accessible washroom should be upgraded on 1st floor, as identified in this report, for both public and staff use.
- (d) Overall, additional strategies to accommodate users with varying types of disabilities will need to be considered by the City, including consideration for addressing the needs of staff for unique spaces (e.g., based on any requests for accommodations in future), which may include dormitory and kitchen, for example.







Ref # Accessibility Issue Photo Ref. B.2.0 BUILDING ENTRANCES	Recommendation(s) evation change and limited clear door width (exterior/int	· ·	Unit	Recommendation(s) Location(s) Cost per Unit # of Units Con	Comment	P1 Short-Term	P2 Medium-Term	P3 Long-Term
	evation change and limited clear door width (exterior/int							
Consess Main public entrance is not appreciate due to als	evation change and limited clear door width (exterior/int							
General Main public entrance is not accessible due to ele non-compliant.		terior vestibule do	oors). Running	and cross-slop	oe of adjacent ped	estrian routes l	eading to main	entrance are
Based on size of facility and overall limited level	of public use, accessibility upgrades would need coord	lination and are t	ypically focused	d on 1st floor s	since no elevator a	ccess is provid	led to 2nd floor	at this time.
width, 810 mm minimum (or 860 mm min recommended). Entrance is not identified as accessible through signage. 80 mm high transition at threshold is non-compliant. Matting is in significant disrepair. Exterior & Interior Vestibule Doors: 830 mm clear door width is suitable for an existing condition, but is limited, especially for users of wheeled mobility aids. Exterior door vision panel too high, with none provided on interior door. Exterior call assist push button too high at 1282 mm. Interior vestibule door bell too high at 1500 mm. Note: 850 mm (min) clear width meets National Building Code requirement. 860 mm (min) is recommended as best practice.	Full upgrade to entrance (exterior & interior vestibule doors) recommended for accessibility, including following summary of key upgrades: 1. Provision of level transition / threshold. 2. Clear door width of 860 mm minimum, with power door operator (exterior and interior vestibule doors). Mark with International Symbol of Accessibility and provide large push-plate power door operator hardware. 3. New accessible exterior / interior call assist systems and/or door bell (e.g., hands-free, with visual & audible notification for users with hearing/vision loss). Provide accessible security card reader (as required, 1100 mm high max). 4. Exterior identification signage, with required accessibility features. Detailed review and design is recommended to address full accessible design compliance for all required elements. Coordinate with required upgrades for exterior pedestrian routes adjacent to main public entrance.	Main entrance (public).	\$30,000.00 Cash Allowance	2 Doorways (Vestibule)	Facility Management Review		\$30,000.00	





		Photo			Cost per		Additional	Bud	get Allowance	e (\$)
Ref#	Accessibility Issue	Ref.	Recommendation(s)	Location(s)	Unit	# of Units	Comment	P1 Short-Term	P2 Medium-Term	P3 Long-Term
B.2.2	Door clear width at 830 mm is suitable for an existing condition, but limited for accessibility. East side: No level access is provided. One step and a high elevation change at door threshold. Knob door hardware and high vision panel are not accessible. West side: Concrete pad on exterior	A26	No upgrades are recommended at this time. A preliminary cash allowance is identified, but not carried as part of final budget. Detailed design and review is required. Full door system and transition/elevation change upgrades would be required and need coordination (e.g., between interior and exterior elevations). Assumed that entrance/exit (east side) has limited public use. Extensive reconfiguration would be required due to elevation change between exterior/interior levels. Priority should be made for entrance/exit (west side) which leads to dormitories and may have a higher level of staff use.	Staff Entrance/Exit: (1) West side; (2) East side. Refer to Site Plan Others may be avail.	\$30 to \$50,000.00 Cash Allowance	2 (identified)	Major Capital Upgrade Consideration			
B.2.3	Accessible entrance may be hard to identify and/or locate by users that are not familiar with the facility and when arriving at parking lot (e.g., door is not clearly marked as public entrance).		Refer to Section B.2.1 and Section A.2.0 for exterior signage upgrades.	Main entrance.	Na	NA	Facility Management Review			
							Cost Summary Total Cost B.2.0	\$0.00	\$30,000.00 \$30,000.00	\$0.00





		Photo			Cost per		Additional	Buc	lget Allowance	· (\$)
Ref#	Accessibility Issue	Ref.	Recommendation(s)	Location(s)	Unit	# of Units	Comment	P1 Short-Term	P2 Medium-Term	P3 Long-Term
B.3.0 General Comments	MAIN RECEPTION AREA No elevator is currently provided for		OBBIES and floor, where Administrative Offices and the main rec	ception desk is cu	rrently located.	Generally, no	accessible design	n features were	e identified on 2	nd floor.
B.3.1	Reception: No lowered section of transaction counter is provided, with top surface mounted at 1100 mm +/-). No assistive listening device (ALD) identified through signage, for users with hearing loss.	B11, B12	Refer to B.2.1 re: upgrades related to call assist system which should be connected to main reception when activated. Future upgrade recommendations, to be coordinated with elevator access and/or provision: 1. Provide lowered accessible reception counter (public & staff sides). 2. Install counter loop when upgrading counter and provide lower speaker port. Note: Alternatively, if main entrance upgrades implemented, coordinate provision of accessible reception desk and related amenities on 1st floor.	Reception, 2nd floor.	\$10,000.00 Cash Allowance (e.g., Lower counter, ALD System etc.)	NA	Cash Allowance Recommended			\$10,000.00
B.3.2	Floor Surfaces: No problems identified with vinyl / polished concrete flooring surfaces at the time of audit. Floor reflects some glare but it is not considered excessive.	B21 to B25 B28 to B32	Ensure flooring conditions are routinely monitored and maintained (e.g., matting provided and inspected) in order to prevent any potential slipping and tripping hazards. Ensure flooring surface is not highly polished and that a matte finish is maintained.	Main entrance (public); Entrance vestibule; Central corridor, 1st floor.	NA	NA	Maintenance Required			





		Photo			Cost per		Additional	Bud	lget Allowance	e (\$)
Ref#	Accessibility Issue	Ref.	Recommendation(s)	Location(s)	Unit	# of Units	Comment	P1 Short-Term	P2 Medium-Term	P3 Long-Term
B.3.3	Display Boards, Awareness & Alternate Formats: Some information and/or postings are mounted too high, above 1100 mm and most information is not legible for users of wheeled mobility aids due to mounting height.	B8, B9	As part of future upgrades, lower postings and/or provide key information at accessible height. Ensure posted information addresses accessibility issues for communications / print documentation etc. Provide all priority information and/or brochures to be displayed at accessible height and lower eye / reach level. Ensure staff at this location are provided with disability awareness / sensitivity training as part of City's broader and ongoing staff training initiatives. No Cash Allowance for training of key Staff at this location is provided at this time. If required, City should consider providing information re: accessibility conditions online, to assist users with understanding conditions, including areas where full	Website.	NA	with Ongoing website	Staff Training / Awareness Policy / Practice / Procedure Review			
			access may not be available (e.g., 2nd floor). Provide future accommodations as required and based on request.			upgrades.				
							Cost Summary	\$0.00	\$0.00	\$10,000.00
							Total Cost B.3.0		\$10,000.00	





		Photo			Cost per		Additional	Buc	dget Allowance	e (\$)
Ref#	Accessibility Issue	Ref.	Recommendation(s)	Location(s)	Unit	# of Units	Comment	P1 Short-Term	P2 Medium-Term	P3 Long-Term
B.4.0	INTERIOR CIRCULATION	Rоит	es & Corridors							
General Comments:		•	rally a limited number of circulation routes and corridor: trative offices and the Les McPhee Room / Fitness Roo			•		•		
B.4.1		B31, B32	No upgrades required. Note: Major interior structural retrofits would be required, including changing interior room and space layouts in order to address provision of clear turning areas at various locations.	Central corridor, 1st floor.	NA	NA				
B.4.2	Clear Width: Clear width is reduced to only 951 mm at one location at end of corridor, which is problematic for users of mobility aids.	B28, B29, B30	Refer to B.4.1.	Central corridor, 1st floor.	NA	NA				





		Photo			Cost per		Additional	Budget Allowance (\$)			
Ref#	Accessibility Issue	Ref.	Recommendation(s)	Location(s)	Unit	# of Units	Comment	P1 Short-Term	P2 Medium-Term	P3 Long-Term	
B.4.3	Floor Surfaces: Glare & potential slipping hazards - no major problems identified at time of audit. Floors have painted, matte surface finish in some areas (e.g., entrance vestibule) and are not highly polished. In some areas where vinyl flooring / painted concrete is used, some glare is reflected but it is not considered excessive.	B21 to B25 B28 to B32	Ensure flooring surfaces are not highly polished in order to prevent potential slipping hazards and problems with glare. Where paint has faded/chipped, assumed it is repaired on an ongoing basis as part of maintenance. Where matting is used, ensure edges are secured (e.g., double-sided adhesive tape, use of weighted mats and/or other measures). Ensure mats are well maintained in order to prevent tripping hazards for all users.		NA	NA	Maintenance Required				
							Cost Summary	\$0.00	\$0.00	\$0.00	
							Total Cost B.4.0		\$0.00		





		Photo			Cost per		Additional	Buc	lget Allowance	e (\$)
Ref#	Accessibility Issue	Ref.	Recommendation(s)	Location(s)	Unit	# of Units	Comment	P1 Short-Term	P2 Medium-Term	P3 Long-Term
B.5.0	Doors & Doorways									
General Comments	Entrance door to Reception, from ce future upgrades and/or extensive rer		n 2nd floor, has limited / non-compliant clear door width applicable).	n at 831 mm. Hov	vever, access i	s not required	at this time with n	o elevator prov	rision. To be rev	viewed as part
	Additional doors related to other spa	ces such as	Offices are addressed in Section D of this report.							
			or no accessibility features provided, the recommended on request (e.g., other locations may need to be used fo			is to provide a	accessibility for vis	sitors on the 1s	t floor and to pr	ovide
B.5.1	Circulation Door: Clear door width,	B26	No upgrades required.	Entrance to	\$10,000.00	1	Major Capital			
	810 mm minimum (or 860 mm min recommended).			Apparatus / Truck Bays, 1st floor.	ea. (full door		Upgrade Consideration			
	Knob door hardware is not accessible. Clear door width was not measured,		Bays.		upgrade, incl. option for					
	however, it appears limited and non- compliant at less than 810 mm.		A preliminary cash allowance is identified, but not carried as part of final budget.		power door operator)					
	Note: 850 mm (min) clear width meets National Building Code requirement. 860 mm (min) is recommended as best practice.		Carried as part of final budget.		operator)					





		Photo			Cost per		Additional	Buc	lget Allowance	e (\$)
Ref#	Accessibility Issue	Ref.	Recommendation(s)	Location(s)	Unit	# of Units	Comment	P1 Short-Term	P2 Medium-Term	P3 Long-Term
D.5.2	Entrance Door: Clear door width, 810 mm minimum (or 860 mm min recommended). Lever door hardware is accessible. Clear door width was not measured (Room was occupied at time of audit), however, it appears limited and noncompliant at less than 840 mm. Corridor clear width adjacent is also very limited and problematic. Note: 850 mm (min) clear width meets National Building Code requirement. 860 mm (min) is recommended as best practice.	B30	No upgrades required. A preliminary cash allowance is identified, but not carried as part of final budget. Provide increased clear width at entrance, when space is upgraded in future or prioritize based on requested staff / public accommodations, including power door operator provisions. Costing includes removal of existing door and frame, widening of door opening, provision of new door frame, new power door operator/signage, remedial work to walls (drywall & painting). Additional design review is required for addressing limited clear floor space in adjacent corridor and whether expansion is required that may impact other spaces and configuration. Long Term Planning: Establish a "Door Upgrade Program" based on prioritization of doorways (e.g., clear width / hardware/ vision panels / power door operator provision).	Main Entrance, Dormitory, 1st floor.	\$10,000.00 ea. (full door upgrade, incl. option for power door operator)	1	Major Capital Upgrade Consideration			
							Cost Summary	\$0.00	\$0.00	\$0.00
							Total Cost B.5.0		\$0.00	





	Accessibility Issue	Photo Recommendation(s) Location		Cost per		Additional	Bud	lget Allowance	÷ (\$)	
Ref#	Accessibility Issue	Ref.	Recommendation(s)	Location(s)	Unit	# of Units	Comment	P1 Short-Term	P2 Medium-Term	P3 Long-Term
B.6.0	Ramps									
General Comments This section does not apply. No interior ramps are provided at this location.										
							Cost Summary	\$0.00	\$0.00	\$0.00
							Total Cost B.6.0		\$0.00	





	Accessibility Issue	Photo Ref.	Recommendation(s)	Location(s)	Cost per Unit	# of Units	Additional Comment	Budget Allowance (\$)			
Ref#								P1 Short-Term	P2 Medium-Term	P3 Long-Term	
B.7.0	STAIRS & STEPS										
General Comments	Handrail height of 880 mm, with tread	d depth of 2	285 mm and riser height of 190 mm is typical and suital	ole (Central stair,	adjacent to ma	ain public entra	nce).				
B.7.1			Install tread riser kick/toe plates and/or upgrade with fully closed tread risers. Review all stair requirements at time of implementation including handrail extensions. Note: Based on limited public use, provision does not appear to be a high priority.	Lobby.	\$7,500.00 Cash Allowance	30 +/- Risers	Facility Management Review		\$7,500.00		
B.7.2		B17, B18, B19, B20	No upgrade recommended. Based on limited public use and existing design constraint, provision of handrail extensions (both sides) does not appear to be feasible. Review and coordinate with B.7.1. Note: A re-design and replacement of central stair appears to be required to address requirements for full handrail extensions (top & bottom), recognizing there is no existing wall space for mounting without handrails projecting into adjacent pedestrian routes.	Stairs: Entrance Lobby.	NA	NA	Facility Management Review				
B.7.3		B19	No upgrade required. Monitor conditions as part of ongoing maintenance.	Stairs: Entrance Lobby.	NA	3	Maintenance Required				





Ref#		Photo		Cost per Location(s) Unit									Cost per															Additional	Budget Allowance (\$)			
	Accessibility Issue	Ref.	Recommendation(s)		Unit	# of Units	Comment	P1 Short-Term	P2 Medium-Term	P3 Long-Term																						
B.7.4	Tactile Warning Surface Indicators (TWSI): None provided.	B16	Install TWSI at top landing. Note: Based on limited public use, provision does not appear to be a high priority.	Stairs: Entrance Lobby.	\$1,500.00 ea.	1			\$1,500.00																							
							Cost Summary	\$0.00	\$9,000.00	\$0.00																						
							Total Cost B.7.0		\$9,000.00																							





		Photo			Cost per		Additional	Budget Allowance (\$)			
Ref#	Accessibility Issue	Ref.	Recommendation(s)	Location(s)	Unit	# of Units	Comment	P1 Short-Term	P2 Medium-Term	P3 Long-Term	
B.8.0	B.8.0 ELEVATORS, LIFTS & ESCALATORS										
B.8.1	Elevator Provision: Currently, no elevator access is provided between both floor levels.		Conduct feasibility study / analysis to determine feasibility of ugrades to all areas of this facility, including elevator provision. This would then determine options for other required accessibility upgrades (e.g., washrooms, dormitory, offices etc.).	Throughout interior.	\$10,000.00 Cash Allowance (study)	NA	Detailed Study Required	\$10,000.00			
B8.2	Elevator Provision: No elevator is provided at this location to access 2nd floor.		Consider installation of a full size elevator or alternatively, an accessible lift (if required due to structural or space constraints), to provide access to the upper floor and amenities. This can be coordinated if major capital renovations are being considered to make the Fire Hall fully accessible (e.g., through future expansion or additions etc.). Suitable space will have to be located for elevator. Space appears to be available off of main entrance area for an addition/extension. Detailed design and review is required to determine additional upgrades and costing that may be required (e.g., addition to main entrance or further renovation/expansion). Note: Based on size, level of public use and type of facility, this upgrade may not be considered feasible or a high priority. Upgrades to amenities provided on the main level are considered a higher priority, to be coordinated with exterior and entrance upgrades.	Interior.	\$200,000.00 Cash Allowance (minimum) Detailed study and design required.	1	Major Capital Upgrade Consideration			\$200,000.00	
							Cost Summary	\$10,000.00	\$0.00	\$200,000.00	
						Total Cost B.8.0 \$210,000.00			ı		





		Photo			Cost per	# of Units	Additional	Budget Allowance (\$)			
Ref#	Accessibility Issue	Ref.	Recommendation(s)	Location(s)	Unit		Comment	P1 Short-Term	P2 Medium-Term	P3 Long-Term	
B.9.0	Washroom Facilities										
General Comments	Two, unisex washrooms are provided	d (1st floor)	I floor. No elevator access is provided to 2nd floor. (Rei . One unisex washroom is identified as accessible thro The additional unisex washroom is not accessible, as	ugh door mounte	d signage at er	itrance, which	also includes the	International S	ymbol of Acces	ssibility. Unisex	
B.9.1	Entrance: Clear door width, 810 mm minimum (or 860 mm min recommended). Entrance door clear width is suitable at 840 mm for an existing condition. Lever door hardware is accessible. Note: 850 mm (min) clear width meets National Building Code requirement. 860 mm (min) is recommended as best practice.	B37	Provide a power door operator with suitable controls. Provide accessible (e.g., braille/tactile) wall mounted identification signage at latch side of door, with ISA symbol. Long Term: Remove entrance door to provide increased clear door width to 860 mm (min). Note: Accessible washroom upgrades to be coordinated with other required exterior & entrance upgrades for facility as a whole.	Unisex accessible, 1st floor.	\$10,000.00 Cash Allowance (full retrofit) \$3,500.00 (PDO)	NA	Facility Management Review	\$3,500.00	\$6,500.00		
B.9.2	Interior Circulation: Clear turning circle (open space) of 1500 mm is provided. Shower stall encroaches into additional clear turning space that is potentially available (e.g., 1700 mm + is recommended).	B40	No immediate upgrades required. Refer to B.9.3 for additional considerations.	Unisex accessible, 1st floor.	NA	NA					





		Photo			Cost per	# of Units	Additional Comment	Budget Allowance (\$)			
Ref#	Accessibility Issue	Ref.	Recommendation(s)	Location(s)	Unit			P1 Short-Term	P2 Medium-Term	P3 Long-Term	
B.9.3	Shower Stall: Curbed entry is not accessible and shower stall floor space is too small. No accessibility features identified.	B39, B40	Optional: Remove shower stall to provide enhanced floor space (e.g., 1700 mm clear turning circle) for circulation by users of mobility aids. A preliminary cash allowance is identified, but not carried as part of final budget. Alternatively, conduct detailed design and review to determine feasibility of converting space into a wetroom with provision of an accessible roll in, curbless shower stall as part of existing washroom.	Unisex accessible, 1st floor.	\$10,000.00 (minimum) Cash Allowance	Varies	Detailed Study Required				
B.9.4	Interior Amenities: Water Closet & Lavatory: Paper towel dispenser is mounted too high at 1216 mm and control is not accessible. Toilet: Flush control not on transfer	B40, B41	Provide pipe protection below lavatory. Lower soap dispenser and ensure within 610 mm from edge of lavatory for reach. Provide secured matting with beveled edge (13 mm max height). Provide automatic hand dryer (preferred) or	Unisex accessible, 1st floor.	\$5,000.00 Cash Allowance	Varies		\$5,000.00			
	side. No seat cover/lid is provided for support. Seat height at 480 mm, with 1062 mm clear transfer space at side, which is suitable. Rear grab bar suitable at 908 mm high, centred, 600 mm length. Side grab bar is not L-shaped. Lavatory: Soap dispenser too high at 1300 mm +. No pipe protection below. Matting below is an obstruction. Auto sensor faucet provided, with suitable		accessible paper towel dispenser. At toilet, provide auto flush sensor and/or lever flush handle on transfer side of toilet. Provide seat cover/lid. Provide L-shaped grab bar at side of toilet and coordinate with new toilet paper dispenser (if required). Provide at least one lowered clothes hook, 1100 mm high preferred.								
	knee space clearance below. Top surface at 836 mm high, with knee space 680 mm high by 900 mm width etc., is suitable. Lower edge of mirror at 932 mm is suitable.										





		Photo			Cost per		Additional	Buc	lget Allowance	nce (\$)	
Ref#	Accessibility Issue	Ref.	Recommendation(s)	Location(s)	Unit	# of Units	Comment	P1 Short-Term	P2 Medium-Term	P3 Long-Term	
B.9.5	Entrance: Clear door width, 810 mm minimum (or 860 mm min recommended). Clear width is only 833 mm, but suitable for an existing condition. Knob door hardware is not accessible. Note: 850 mm (min) clear width meets National Building Code requirement. 860 mm (min) is recommended as best practice.		No upgrades required since an accessible washroom is provided adjacent. Refer to recommendations for unisex accessible washroom. Refer to Section C, for signage recommendations.	Unisex, 1st floor.	NA	NA	Facility Management Review				
B.9.6		B33 to B36	No upgrades required. No elevator access is provided to 2nd floor. A preliminary cash allowance is identified but not carried as part of final budget. Detailed design and review is required to determine additional upgrades and costing that may be required (e.g., addition to main entrance or further renovation/expansion). Future upgrade recommendations, to be coordinated with elevator access and/or provision: 1. Provision of at least one universal washroom on 2nd floor. 2. Entrance to provide clear door width of 860 mm (minimum). Note: Existing washroom dimensions are 1836 mm wide by 3030 mm depth.	2nd floor.	\$30,000.00 ea. Cash Allowance	1 (minimum)	Major Capital Upgrade Consideration				
							Cost Summary	\$8,500.00	\$6,500.00	\$0.00	
							Total Cost B.9.0	315 000 00			











Main entrance (north side): Not accessible due to step, door clear width, glazing and hardware design.



Main entrance (north side): Stepped entry only, due to high threshold. Entrance is not accessible.



Main entrance (north side): Transition is too high and entrance is not accessible. Clear door width is too narrow but suitable for an existing condition. Threshold ramp is in significant disrepair.



Main entrance: View of interior vestibule and stair to 2nd floor.



Main entrance vestibule: Typical information / directional signage and operating controls are not accessible.



Main entrance vestibule: Signage and controls are typically mounted too high.







Main entrance vestibule: Information and instructional signage is mounted too high with no accessibility features.



Entrance to 2nd floor: Knob door hardware is not accessible. Typical door clear width is too narrow, However, no elevator access is provided to 2nd floor.



Main entrance vestibule: View of door to 1st floor Offices (Operations), Kitchen and Dormitory.

Door bell, operating controls and signage are mounted too high.



2nd floor, Reception: No lowered counter / surface is provided. However, no elevator access is provided to 2nd floor.



Main entrance vestibule: Signage is typically dated, with limited accessibility features.



2nd floor, typical corridor: Circulation is suitable.
No elevator access is provided to 2nd floor.







B13

2nd floor, entrance lobby & reception area: Circulation is suitable. No elevator access is provided to 2nd floor.



B16

Central staircase: No handrail extensions provided (typical). No tactile walking surface indicator provided at top landing of stairs.



B14

2nd floor, entrance lobby & reception area: Circulation is suitable. No elevator access is provided to 2nd floor.



B17

Central staircase: Open risers are not accessible. Colour contrasted & slip-resistant stair nosings are provided.



B15

Central staircase: No handrail extensions provided (typical). Colour contrasted & slipresistant stair nosings are provided.



B18

Central staircase: No handrail extensions provided (typical). Limited clear floor space at bottom landing and adjacent to entrance door to 1st floor.







Central staircase: Limited clear floor space at bottom landing and adjacent to entrance door to 1st floor.



Central staircase: Limited clear floor space adjacent to main entrance door.



1st floor, entrance vestibule (interior door): Clear width is too narrow but suitable for existing condition. Main entrance is not accessible for users of mobility aids.



1st floor, entrance vestibule (interior door): Clear width is too narrow but suitable for existing condition. Main entrance is not accessible for users of mobility aids.



1st floor, entrance vestibule: Circulation is suitable.



1st floor, view of central corridor and staff locker area; No accessible lockers provided / identified.







B25 1st Entra

1st floor, corridor to Duty Officer Office and Entrance to Apparatus / Truck Bays: Corridor clear width is suitable at key areas on 1st floor.



B28

1st floor, corridor to Dormitory (north west side):
Where support columns project, some floor
space is limited with no clear turning space for
users of mobility aids (e.g., adj. to entrance to
dormitory).



B26

1st floor, entrance to Apparatus / Truck Bays: Clear door width and hardware is non-compliant.



1st floor, approach to Dispatch Office: Circulation for users of mobility aids is potentially available for some areas of 1st floor.



B29

1st floor, central corridor: Limited or no clear turning space for users of mobility aids is provided.



B30

1st floor, typical corridor, adjacent to Dormitory Entrance: Some floor space is limited with no clear turning space for users of mobility aids.







1st floor, typical corridor, adjacent to Dormitory:
Generally suitable clear width is provided for circulation, and low level of use based on size and occupancy of this facility.



2nd floor, interior view of Washroom #1: No accessibility features identified. However, 2nd floor is not accessible.



1st floor, View of corridor to exit door(south west side): Level access is provided on exterior side.



2nd floor, entrance to Washroom #2: Clear width is suitable. No accessibility features identified. However, 2nd floor is not accessible.



2nd floor, entrance to Washroom #1: Clear width is suitable. No accessibility features identified. However, 2nd floor is not accessible.



2nd floor, interior view of Washroom #2: No accessibility features identified. However, 2nd floor is not accessible.







B37

1st floor, Unisex accessible washroom: No accessible identification signage is provided. Lever door hardware is accessible. No power door operator is provided.



B40

1st floor, Unisex accessible washroom: Entrance clear width is suitable for existing condition. Interior floor space is suitable, including transfer space at side of toilet.



1st floor, Unisex accessible washroom: Entrance clear width is suitable for existing condition.

Lever door hardware is accessible.



1st floor, Unisex accessible washroom:
Occupancy sensor provided. Lavatory & mirror
are accessible. No pipe protection below. Soap
dispenser is mounted too high. Paper towel
dispenser is too high & operating control is not
accessible.



1st floor, Unisex accessible washroom: Shower is not accessible due to stepped / curbed entry.



B42

1st floor, Unisex washroom: Not identified as accessible through door signage. Knob door hardware is not accessible.





SECTION C: Building Systems, Controls & Communications





C.1.0 GENERAL COMMENTS

Building Systems, Controls and Communications:

Key elements reviewed in this section include: Exterior and Interior Lighting, Interior Signage & Wayfinding, Emergency Systems and Public Amenities.

The following summary observations were made at the time of the audit:

- (a) It appears interior lighting is centrally controlled for some areas (main corridors). Typically, light switches and any operating controls are mounted too high recognizing accessibility at this location is limited.
- (b) Generally, interior signage and wayfinding system is dated, with limited and/or no accessible design features integrated.
- (c) No visual alarms for users with hearing loss were identified. No fire alarm or sprinkler system was identified. Fire extinguishers are mounted on walls at strategic locations.
- (d) No accessible public amenities are provided at this location.







		essibility Issue Photo Recommendation(s)		Cost per		Additional	Bud	get Allowance	(\$)	
Ref#	Accessibility Issue	Ref.	Recommendation(s)	Location(s)	Unit	# of Units	Comment	P1 Short-Term	P2 Medium-Term	P3 Long-Term
C.2.0	EXTERIOR LIGHTING									
	Lighting Levels: Night time light levels were not reviewed as part of the scope of this project. To be validated by Facility Manager.		A formal review of exterior lighting conditions to be conducted by Facility Manager during night-time conditions.	Throughout exterior.	\$350.00 Cash Allowance (External Study)	1	Facility Management Review	\$350.00		
							Cost Summary	\$350.00	\$0.00	\$0.00
							Total Cost C.2.0		\$350.00	





		Photo			Cost per		Additional	Bud	get Allowance	(\$)
Ref#	Accessibility Issue	Ref.	Recommendation(s)	Location(s)	Unit	# of Units	Comment	P1 Short-Term	P2 Medium-Term	P3 Long-Term
C.3.0	INTERIOR LIGHTING									
C.3.1	General: Lighting levels appeared to be suitable where they were observable at time of audit. Suitable fixtures and task lighting options appeared to be in place.		No upgrades identified. Interior lighting conditions to be validated by Facility Manager (if required).	Various locations, throughout interior.	NA	NA	Facility Management Review			
C.3.2	Lighting controls: Typically, appear to be centrally controlled for some public areas (e.g., no switches). Where light switches are provided, they are typically too high (e.g., adjacent to entrance & exit doors). Occupancy sensors identified for washrooms (1st floor).		When interior areas are retrofitted in future and/or based on staff requests for accommodation (e.g., office areas), lower light switches between 900 - 1000 mm and upgrade to "rocker" style switches during future interior upgrades (and not to exceed 1200 mm high from floor). Provide occupancy sensor controls where suitable. Prioritize lowering where switches are independently controlled by public or staff and where they are located along accessible routes (1st floor). Patch and repair surfaces as required. No cash allowance is identified at this time.	Various locations, throughout interior.	\$1,500.00	Varies	Facility Management Review			
							Cost Summary	\$0.00	\$0.00	\$0.00
							Total Cost C.3.0		\$0.00	





		Photo			Cost per		Additional	Bud	get Allowance	: (\$)
Ref#	Accessibility Issue	Ref.	Recommendation(s)	Location(s)	Unit	# of Units	Comment	P1 Short-Term	P2 Medium-Term	P3 Long-Term
C.4.0	Interior Signage & W	AYFIN	DING							
C.4.1		C1, C2, C3, C5, C6	accessibility audit findings for the portfolio as a whole. Implement interior signage upgrades according to	Throughout interior. 1st floor washrooms, offices, & Kitchen (priority upgrades).	NA	NA	Facility Management Review			
			,	<u>'</u>			Cost Summary	\$0.00	\$0.00	\$0.00
							Total Cost C.4.0		\$0.00	





		Photo			Cost per		Additional	Bud	get Allowance	: (\$)
Ref#	Accessibility Issue	Ref.	Recommendation(s)	Location(s)	Unit	# of Units	Comment	P1 Short-Term	P2 Medium-Term	P3 Long-Term
C.5.0	EMERGENCY SYSTEMS	- Fire	& Life Safety Issues							
General Comments	No fire alarm or sprinkler system was idea	ntified for t	his facility. Fire extinguishers are mounted at strategic	locations.						
C.5.1	Fire alarm pull stations: None identified at time of audit.		No upgrades recommended at this time.	Throughout interior.	NA	NA				
C.5.2	Visual alarms: None provided for users who are Deaf.		Integrate and coordinate installation of visual alarm strobes to accommodate users who are deaf (assumed existing system can be adapted). Placement of visual alarms to be determined based on detailed review of current alarm system. To be validated by Facility Manager if existing system can be upgraded.	Throughout interior.	NA	NA	Detailed Study Required			
C.5.3	Evacuation procedures: None formally identified during audit. Fire & Life Safety: No posted plan was identified, specifically referencing accessibility. Recognizing this is a Fire Hall, assumption is that personnel to conduct ongoing awareness training etc.		City and Facility Manager to validate formal emergency evacuation policies, procedures and practices at this location, including means of egress for users of mobility aids and people with varying disabilities. This includes addressing evacuation from areas where there is no direct exit to grade and posting of information for Visitor's to the building and Staff, as required. Provide Staff Training and Awareness as required, over both the short and long terms.	Throughout interior.	NA	NA	Policy / Practice / Procedure Review			





		Photo			Cost per		Additional	Bud	get Allowance	· (\$)
Ref#	Accessibility Issue	Ref.	Recommendation(s)	Location(s)	Unit	# of Units	Comment	P1 Short-Term	P2 Medium-Term	P3 Long-Term
C.5.4	Fire Extinguishers: (wall-mounted) Fire extinguisher projects 100 mm or less.	C4	No upgrades recommended at this time.	Throughout interior.	NA	NA				
C.5.5	General: The main public entrance (north side) and staff entrance/exit (west side) provide "partial" level transitions in the context that elevation changes do not exceed 100 mm. Duty Staff would be able to assist with any required evacuations for users with limited mobility and/or users of mobility aids who are able to enter/exit despite technical non-compliance.		Over the longer term, coordinate upgrades related to providing ramped or sloped access at exit door locations with broader evacuation plan / strategies proposed for this location. At least one exit on each side should be upgraded. To be validated by Facility Manager. No Cash Allowance is identified at this time.	Various Emergency Exit locations (TBD).	NA	NA	Detailed Study Required			
							Cost Summary	\$0.00	\$0.00	\$0.00
							Total Cost C.5.0		\$0.00	





		Photo			Cost per		Additional	Budget Allowance (\$)			
Ref#	Accessibility Issue	Ref.	Recommendation(s)	Location(s)	Unit	# of Units	Comment	P1 Short-Term	P2 Medium-Term	P3 Long-Term	
C.6.0	Public Amenities - Pu	JBLIC T	ELEPHONES, DRINKING FOUNTA	INS, ETC.							
	No interior public amenities are currently	provided a	t this location.								
Comments	Considerations for provisions should be	made if inte	rior upgrades are implemented over time.								
						•	Cost Summary	\$0.00	\$0.00	\$0.00	
							Total Cost C.6.0		\$0.00		











Main entrance lobby, informational signage and signin clip-board: No accessibility features identified.



1st floor: Typical wall-mounted fire extinguisher.



1st floor, typical door mounted signage, Entrance to Apparatus / Truck Bays: Interior signage is limited, with no accessibility features.



1st floor, typical door mounted signage, Entrance to Kitchen: Interior signage is typically dated and very limited provision. No accessibility features identified.



Main entrance lobby, directional signage and security pad: Generally, no accessibility features identified.



Main entrance vestibule: Information and instructional signage is mounted too high with no accessibility features.





SECTION D: Special Facilities, Spaces & Environments





D.1.0 GENERAL COMMENTS

Special Facilities, Spaces and Environments:

This section reviews accessibility features related to:

- 1. Meeting Rooms & Assembly Areas;
- 2. Staff Offices; and
- 3. Kitchens & Dining Areas.

Due to limited accessibility features and amenities provided at this location as part of its original design, extensive renovations are required to address current accessible design requirements and expectations. As a result, for many upgrades, detailed review and design is required and costing would require additional feasibility studies and/or analysis. No Cash Allowance is identified for some recommended upgrades as identified in this report. Truck Bays and equipment rooms were not reviewed at time of audit. Training was being conducted and generally, no accessibility features are provided in these areas.



The following summary observations were made at the time of the audit:

- (a) Intent of recommended upgrades is to coordinate accessibility improvements for areas of 1st floor with any upgrades implemented for exterior and entrance to provide accessibility for public and staff.
- (b) The Dormitory (1st floor) and Multi-purpose/Meeting Room (Les McPhee Room, 2nd floor) were occupied at the time of the audit and were not reviewed, as requested by Staff. This included the Fitness Room (2nd floor).
- (c) No elevator is provided to 2nd floor and therefore, all spaces and features were not originally designed for accessibility, including clear door widths for Offices / meeting rooms, as well as floor space and design features for the existing washrooms.
- (d) Detailed review and design is required related to potential upgrades for typical office areas, and interior amenities, including Kitchen and Dormitory, as well as the provision of an elevator (Refer to Section B.8.0).
- (e) Many rooms and areas are very specialized for Fire Services, including dispatch office, truck bays, equipment and storage rooms. Potential accommodations can be made on a case by case basis.





					Cost per			Bud	dget Allowance	e (\$)
Ref#	Accessibility Issue	Photo Ref.	Recommendation(s)	Location(s)	Unit	# of Units	Additional Comment	P1 Short-Term	P2 Medium-Term	P3 Long-Term
D.2.0	ASSEMBLY AREAS, ACT	IVITY F	ROOMS & MEETING ROOMS							
General Comments	Fitness Room, 2nd floor, was also no No elevator access to 2nd floor is pro	t available a), 2nd floor, was occupied at time of audit and not rev at time of audit (e.g., main doors off of Reception Are herefore, assumption is that spaces are not currently future renovations if elevator access to 2nd floor is in	a were closed). S	ed on a review	of floor plans,			to accommodat	e accessibility
D.2.1	Assistive Listening Device: None identified for the facility, through signage. No International Symbol for Hearing Loss pictograph was identified, to indicate the availability of an ALD or related equipment. Note: Based on limited accessible design features, level of use and size of this facility, there does not appear to be the need for a permanent Assistive Listening System at this location. Assumption is that an alternative location is available to address enhanced accessibility as needed (e.g., meetings held at other accessible locations).		Consider providing a portable assistive listening device (e.g., with suitable # of receivers) and/or hearing loop system, for users with hearing loss, that is made available upon request. Ensure device is suitable for building type and multipurpose uses, and that it can be used throughout facility. For options, refer to the Better Hearing Solutions website: http://www.betterhearingsolutions.ca/ Note: A "UbiDuo" machine to facilitate communication with people who are Deaf or hard of hearing has also been used at other municipalities. Refer to: https://www.scomm.com/product/ubiduo-2-wireless/		\$2,500.00 Cash Allowance (1 portable system for Admin. occupancy)	NA	Facility Management Review	\$2,500.00		
							Cost Summary	\$2,500.00	\$0.00	\$0.00
							Total Cost D.2.0		\$2,500.00	





					Cost per			Buc	lget Allowance	e (\$)
Ref#	Accessibility Issue	Photo Ref.	Recommendation(s)	Location(s)	Unit	# of Units	Additional Comment	P1 Short-Term	P2 Medium-Term	P3 Long-Term
D.3.0	KITCHENS, CAFETERIAS	& DIN	ING AREAS							
General Comments	Design and layout of Staff Kitchen, lo	cated on 1s	st floor, does not include any accessibility features. (F	Refer to Photo D1	2)					
D.3.1	Entrances: Clear door width, 810 mm minimum (or 860 mm min recommended). Entrance door clear width is limited at 827 to 835 mm, but suitable for an existing condition. Typical knob door hardware is not accessible. Vision panels are too high (lower edge). Note: 850 mm (min) clear width meets National Building Code requirement. 860 mm (min) is recommended as best practice.	D10	Consider upgrading at least one entrance, to allow space to be used. Coordinate with other exterior and main public entrance upgrades that are required. A preliminary cash allowance is identified, for one doorway/entrance. Provide increased clear width at entrance, with accessible door hardware, when space is upgraded in future or prioritize based on requested staff / public accommodations, including power door operator provisions. Costing includes removal of existing door and frame, widening of door opening, provision of new door frame, new power door operator/signage, remedial work to walls (drywall & painting). Long Term Planning: Establish a "Door Upgrade Program" based on prioritization of doorways (e.g., clear width / hardware/ vision panels / power door operator provision).		\$10,000.00 ea. (full entrance upgrade, incl. option for power door operator)	1 door (minimum)	Facility Management Review		\$10,000.00	





					Cost per			Buc	lget Allowance	∋ (\$)
Ref#	Accessibility Issue	Photo Ref.	Recommendation(s)	Location(s)	Unit	# of Units	Additional Comment	P1 Short-Term	P2 Medium-Term	P3 Long-Term
D.3.2		D12	Provide staff accommodations based upon request. Coordinate with other exterior and main public entrance upgrades that are required and recommendation D.3.1. Detailed design and review is required. Reconfiguration of space is required, including food preparation areas and cabinetry. No costing provided as detailed study recommended. Provide lowered counter section and sink. Upgrade cabinetry to provide some shelving within accessible height range. When upgrading appliances in future, procurement to address accessible design requirements (e.g., fridge, stove, microwave, coffee machine etc.).	Kitchen, 1st floor.	NA	NA	Detailed Study Required			
D.3.3	accommodations) for use by staff and vis considered more practical than a retrofit	itors. Provi of cabinet a	sssible counter unit (or alternate arrangements / sion to be validated by Facility Manager. This is und storage space over the short term, based on leveonmodations that can be made as required to							
	,						Cost Summary Total Cost D.3.0	\$0.00	\$10,000.00 \$10,000.00	\$0.00





					Cost per			Buc	dget Allowance	e (\$)
Ref#	Accessibility Issue	Photo Ref.	Recommendation(s)	Location(s)	Unit	# of Units	Additional Comment	P1 Short-Term	P2 Medium-Term	P3 Long-Term
D.4.0	Office Environments	,								
General Comments	Generally, administrative offices (2nd appears to be flexible and could be refour (4) Administrative Offices are located (2) Operations Offices / Work Are A sensitive equipment room is also located on A Workshop Room is also located on Entrances: Clear door width, 810 mm minimum (or 860 mm min recommended). Entrance door clear width is suitable at 840 mm. Typical knob door hardware is not accessible.	floor) have e-arranged cated on the eas are loc- cated on 1s first floor. E	is identified, but is not carried as part of final budget. Future upgrade recommendations, to be coordinated with elevator access and/or provision: 1. Provision of at least one accessible staff office on 2nd floor. 2. Entrance to provide clear door width of 860 mm	ime, no elevator n. (Refer to Photo Safety Commun ob door hardware hardware which i Administrative Offices, 2nd floor.	access is provided to D1) ication Centre (e which is not a	PSCC).	I floor.	be made with	existing furniture	e, which
	Note: 850 mm (min) clear width meets National Building Code requirement. 860 mm (min) is recommended as best practice.		(minimum). Coordinate upgrade of staff equipment room as required with other renovations.							





					Cost per			Buc	dget Allowance	· (\$)
Ref#	Accessibility Issue	Photo Ref.	Recommendation(s)	Location(s)	Unit	# of Units	Additional Comment	P1 Short-Term	P2 Medium-Term	P3 Long-Term
D.4.2	Entrances: Clear door width, 810 mm minimum (or 860 mm min recommended). Entrance door clear width is suitable at 840 to 847 mm. Knob door hardware is not accessible. Vision panels typically too high where provided. Note: 850 mm (min) clear width meets National Building Code requirement. 860 mm (min) is recommended as best practice.	D6	· · · · · · · · · · · · · · · · · · ·	Operations Offices, 1st floor. (1) Alarms Room; (2) PSCC.	\$10,000.00 ea. (full entrance upgrade, incl. option for power door operator)	1	Facility Management Review		\$10,000.00	





					Cost per			Buc	lget Allowance	÷ (\$)
Ref#	Accessibility Issue	Photo Ref.	Recommendation(s)	Location(s)	Unit	# of Units	Additional Comment	P1 Short-Term	P2 Medium-Term	P3 Long-Term
D.4.3		D3, D4, D5, D6	If required, develop a City-wide Policy that allows Staff accommodations to be made where no existing accessibility provisions are included (e.g., narrow approach aisles to work surfaces / areas tha limit wheelchair & scooter maneuverability) or there are temporary barriers. Based on interior layout, a full interior reconfiguration of furniture & equipment is required for accessibility. Budget can vary significantly dependent upon final design and options considered. Coordinate upgrades to provide accommodations as required for staff / public, including users of mobility aids. Typical office furniture and equipment is flexible for adjustments to be made. Policy can also address how future upgrades of staff amenities or furniture procurement (e.g., systems furniture, tables, whiteboards, phones, storage areas and seating etc.) can take accessibility issues into consideration.	(1) Alarms Room; (2) PSCC.	NA	NA	Facility Management Review			
			,				Cost Summary	\$0.00	\$10,000.00	\$0.00
							Total Cost D.4.0		\$10,000.00	











2nd floor, Office (south east corner): Typical entrance has suitable clear width for an existing condition. No accessibility features identified. 2nd floor is not accessible.



2nd floor, Staff equipment / stationary room: No accessibility features identified. 2nd floor is not accessible.



1st floor, Equipment Room (off of central corridor: Clear door width is suitable for an existing condition. Knob door hardware is not accessible.



1st floor, Duty Officer Office / Alarms Room: No accessibility features identified.



1st floor, Duty Officer Office / Alarms Room: Clear door width is suitable for an existing condition. Knob door hardware is not accessible. Lower edge of vision panel is too high. No accessibility features identified.



1st floor, Dispatch / PSCC: Clear door width is suitable for an existing condition. Knob door hardware is not accessible. No accessibility features identified.







1st floor, mailboxes (adj., to main entrance: A range of mounting heights are available. Generally designed for standing height users.



1st floor, Kitchen, view from entrance #1: No accessibility features identified. However, interior floor space is open concept and potential accommodations can be made.



1st floor, Kitchen entrance #1: Clear door width is suitable for an existing condition. Knob door hardware is not accessible. Lower edge of vision panel is too high.



D11
1st floor, Kitchen; No accessibility features identified.



1st floor, Kitchen entrance #2: Clear door width is suitable for an existing condition. Knob door hardware is not accessible.



1st floor, Kitchen: No accessibility features identified.







D13

View of Sensitive Equipment Room, 1st floor.



D14

View of Sensitive Equipment Room, 1st floor. Clear door width is suitable for an existing condition. Knob door hardware is not accessible.





Ruth Inch Pool

FOR STAFF REVIEW D1 - March 2018

Prepared for:



Prepared by:



SPH Planning & Consulting Ltd 113 Miranda Avenue Toronto, ON M6B 3W8



Table of Contents

Introduction	2		
Facility Audit Summary	4		
Site Mapping & Floor Plans	5		
Barrier Removal Action Plan	6		
Section A: Exterior Environments	A1		Section C: Building Systems, Controls and Co
.0 General Comments	A2	C.1.0	General Comments
.0 Site & Building Signage	A3	C.2.0	Exterior Lighting
0 Public Transportation – Transit Stops and Shelters	A4	C.3.0	Interior Lighting
.0 Parking and Passenger Loading Zones	A5	C.4.0	Interior Signage and Wayfinding
5.0 Exterior Pedestrian Routes	A6	C.5.0	Emergency Systems - Fire and Life Safety Issues
3.0 Ramps	A8	C.6.0	Public Amenities - Public Telephones, Drinking Fountain
0 Stairs and Steps	A9		Section C Photos
Exterior Amenities and Street Furniture	A10		
Section A Photos	A11		
Section B: Interior Environments	В1	;	Section D: Special Facilities, Spaces and Env
,0 General Comments	B2	D.1.0	General Comments
0 Building Entrances	В3	D.2.0	Assembly Areas, Activity Rooms and Meeting Rooms
0 Main Reception Areas and Lobbies	B5	D.3.0	Office Environments
.0 Interior Circulation Routes and Corridors	В7	D.4.0	Pools, Spas & Splash Pads
0 Doors and Doorways	В8	D.5.0	Dressing & Change Rooms
0 Ramps	В9		Section D Photos
o Stairs and Steps	B10		
Elevators, Lifts and Escalators	B11		
0 Washroom Facilities	B12		
Section B Photos	B15		





1.0 Introduction

This Barrier Removal Action Plan identifies all work and upgrades required to make the **Ruth Inch Pool** accessible, meeting the needs of all building users from a 'cross-disability' perspective. The overall goal of this project is to improve the level of accessibility experienced at this location by users with a broad range of disabilities. Accessibility compliance for this building was evaluated based on criteria established within the Ontario Building Code (OBC 2012, Section 3.8, including amendments for 2015), the Canadian Standards Association's "Accessible Design for the Built Environment" (B651-12, revised 2015) design standard, the AODA's Integrated Accessibility Standards Regulations (IASR) "Design of Public Spaces Standards" (Part IV.1, Accessibility Standards for the Built Environment), recognized "best practices" including the **City of Calgary Accessibility Design Standards (2016) / BF Design Guide (2017),** and the consultant's audit experience.

1.1 Report Organization

The Barrier Removal Action Plan is organized as a spreadsheet, following the headings used to describe a typical "journey sequence" a user might take, which is also used during the auditing process. This allows easy cross-referencing by municipal Staff and Facility Managers responsible for this location. The Action Plan consists of **four (4) Sections**:

- A: Exterior Environments
- **B: Interior Environments**
- C: Building Systems, Controls and Communications
- D: Special Facilities, Spaces and Environments

For each Section, detailed recommendations are provided to remove barriers and address any accessibility issues identified during the audit process. Priorities for removing barriers related to specific building elements and the location of barriers are also identified. Finally, estimates for removing barriers, based on the number of units involved or 'quantity', are identified to establish a detailed barrier removal budget for each section. Costing estimates reflect 2017 dollars and the Consultant's experience with similar building types and knowledge of existing pricing in today's construction market. Additionally, cost data for the Canadian construction industry was referenced as required to provide accurate estimates, based on Hanscomb's "Yardsticks for Costing" (current edition).

2.0 ESTABLISHING PRIORITIES

Priorities for barrier removal and prevention are identified based on the Consultant's professional opinion and experience. Generally, priorities reflect a variety of criteria to ensure a cross-disability approach is applied to each barrier removal activity. This approach recognizes that there were different types of barriers identified at this location that affect different types of disabilities. Priorities are important to provide a baseline for strategically removing barriers in the most cost effective ways. Overall, recommendations for barrier removal at this location are based on the following "high, medium and low" priority rating scale:

Priority 1 (Short-Term): Items giving immediate concern for safety or a significant barrier that requires prompt attention. Generally relates to a building code issue as well as actions that have minor cost implications (e.g., temporary obstructions, maintenance issues).	implementation: 0 to 2 Years
Priority 2 (Medium-Term): Essential items required to provide an acceptable level of access for persons with disabilities, and to be completed within the short term (e.g., highly used items). Generally relates to actions that need to be implemented as soon as it is practical.	Time period for implementation: 3 to 6 Years
Priority 3 (Long-Term): Items of best practice (e.g., Guidelines & CSA) and/or to be implemented when relevant area/element of the building is renovated, maintained, or upgraded. Often refers to actions that require significant structural alterations and construction costs, which would only be possible to implement over a long-term works	Time period for implementation:

This priority rating scale is designed as a framework only, for assisting with the implementation decision-making process. Overall, this scale should not be viewed as a 'rigid' evaluation tool, recognizing many priorities are very subjective in nature – what may be a considered a high priority for removing barriers related to one type of disability may not be seen as a high priority for another type.



schedule.

7 to 10 Years



3.0 BUDGET SUMMARY

Preliminary budget estimates for this location, itemized for each Accessibility Audit Report Section, are summarized as follows:

Section	Cost
A. Exterior Environments	\$36,500.00
B. Interior Environments	\$11,700.00
C. Building Systems, Controls & Communications	\$3,350.00
D. Special Facilities, Spaces & Environments	\$15,000.00
Total Cost (All Sections):	\$66,550.00

This facility is scheduled for replacement, based on information provided by the Facility Manager. Therefore, preliminary costing and the total budget was focused on potential upgrades to be implemented over the short term, while the facility continues to operate. A budget for any significant renovations was not identified. However, some preliminary cost estimates may be identified in this report in the relevant sections (for general information only).

Preliminary budget estimates for this location, according to priority levels for each Accessibility Audit Section, are summarized as follows:

Section	Priority 1	Priority 2	Priority 3
A. Exterior Environments	\$31,500.00	\$5,000.00	\$0.00
B. Interior Environments	\$11,700.00	\$0.00	\$0.00
C. Building Systems, Controls & Communications	\$3,350.00	\$0.00	\$0.00
D. Special Facilities, Spaces & Environments	\$15,000.00	\$0.00	\$0.00
Total Cost (By Priority):	\$61,550.00	\$5,000.00	\$0.00

4.0 ADDITIONAL COMMENTS

The following Barrier Removal Action Plan provides a detailed overview of accessibility issues to be addressed at this location, individual priorities and preliminary cost estimates for each building or site element reviewed during the audit.





FACILITY AUDIT SUMMARY



Date of Audit:

July 2017

Name of Auditor(s):

Shane Holten

Ruth Inch Memorial Pool

Facility Information

Name:	Ruth Inch Memorial Pool
Туре:	Aquatics
Contact Person:	Dave Hurley
Address:	6002 50th Avenue
Date of Construction:	Unknown
Number of Floor(s):	1 (basement level not reviewed - storage and equipment areas only)
Gross Floor Area (GFA) or Square Footage:	15,414 SF (1,432 square metres)
General Layout & Configuration:	Pool, Enclosed Viewing Area, Change Rooms and Public Washrooms



Accessibility Information

Estimated # of Total Parking Spaces:	30 (Note: Additional spaces may be available in adjacent parking lot)
Number of Accessible Parking Spaces:	2
Total # of Entrance(s):	1
Total # of Accessible Entrance(s):	1
Number of Public Entrance(s):	1
Number of Staff Entrance(s):	1







SITE MAPPING + FLOOR PLANS

1. Exterior Mapping: Ruth Inch Memorial Pool

2. Floor Plans: Ruth Inch Memorial Pool





Building Outline

Building Entrance

Building Exit

Stair or Step(s)

Pedestrian Route

Parking Lot

Accessible Entrance or Exit with Power Door Operator (PDO)

Non-Accessible Entrance or Exit

Accessible Parking Spaces

R Reception

Elevator / Elevating Devices

Ramı

Accessible Seating Spaces

Emergency Fire Alarm Pull Station

First Aid Station

Oefibrillator Station

Fire Extinguisher



Men's Accessible Washroom

Men's Accessible Change Room

Women's Washroom

Women's Accessible Washroom

Women's Accessible Change Room

Unisex Washroom

Unisex Accessible Washroom

Unisex Accessible Change Room

Change Room / Team Change Room



City of Yellowknife

Title:

Legend

Prepared by:



Project Name:

Accessibility Audit

Project #:

CoYK-010517

Date:

Sheet:

L-1





Facility:

Ruth Inch Memorial Pool

Address:

6002 Franklin Ave, Yellowknife, NT X1A 2G4

Title:

Site Plan

Ref North N.T.S



Prepared by:



Project Name:

Accessibility Audit

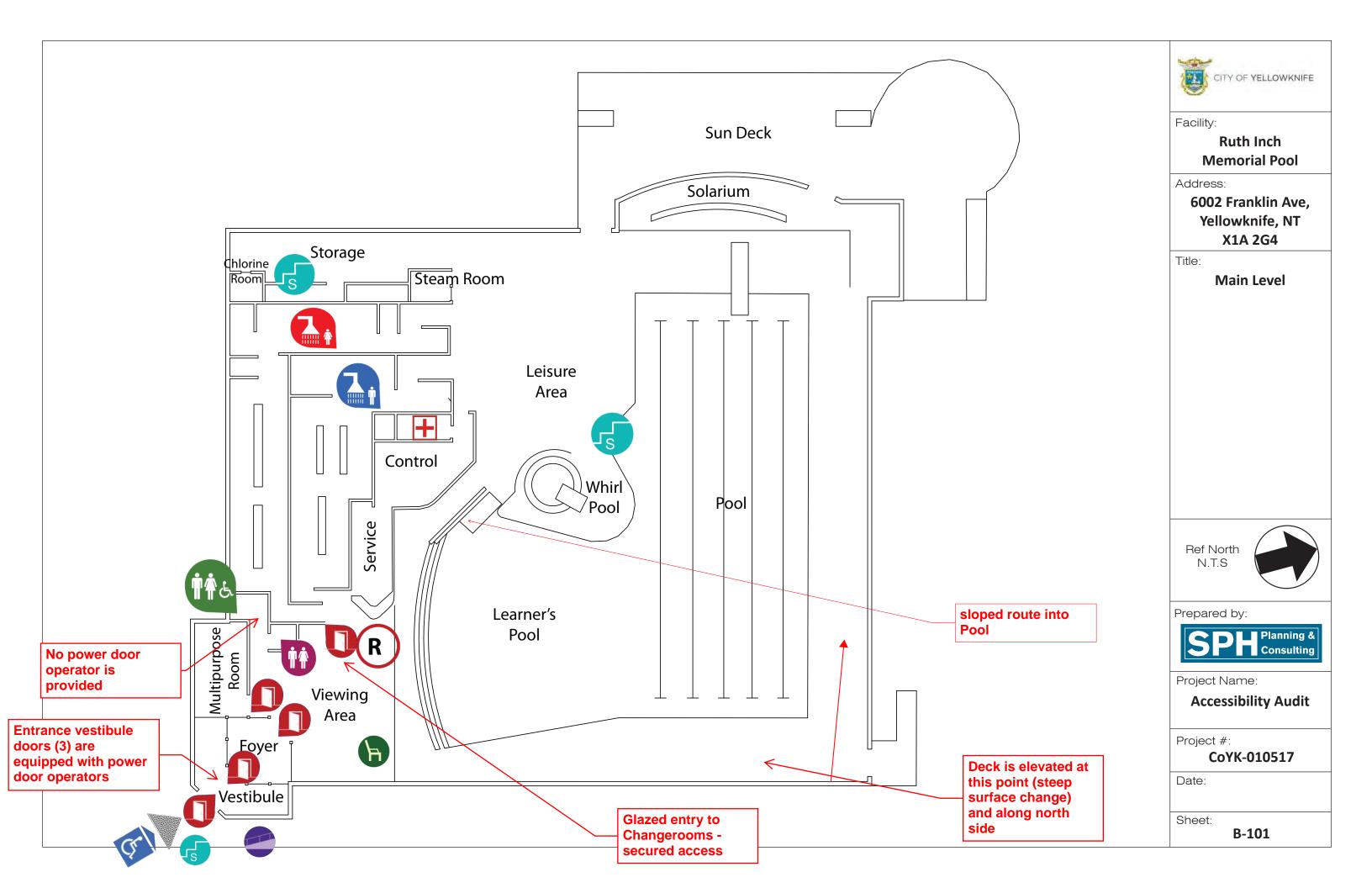
Project #:

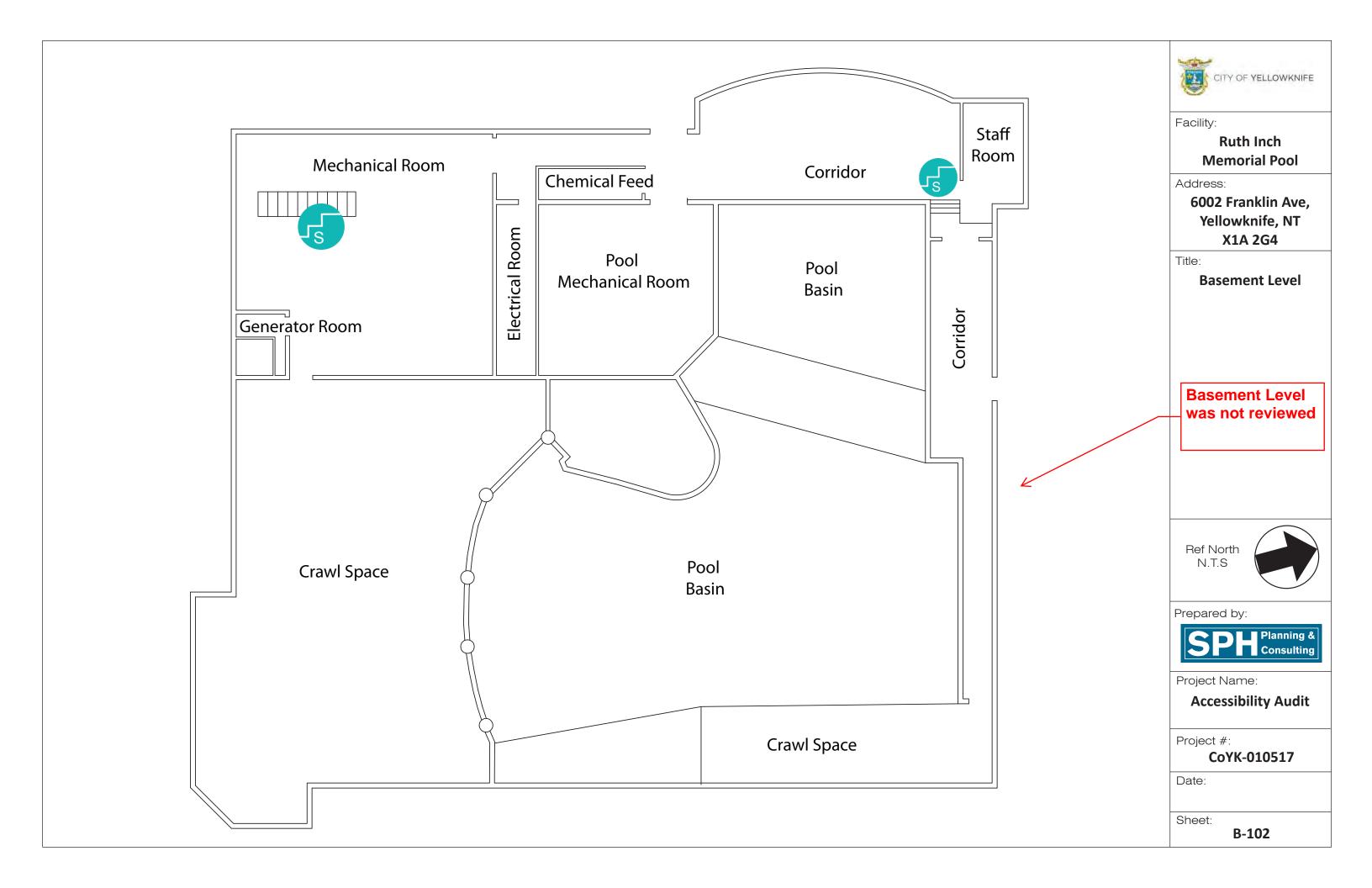
CoYK-010517

Date:

Sheet:

A-101







BARRIER REMOVAL ACTION PLAN

Section A: Exterior Environments

Section B: Interior Environments

Section C: Building Systems, Controls & Communications

Section D: Special Facilities, Spaces & Environments









A.1.0 GENERAL COMMENTS

Exterior Environments:

Key elements reviewed in this section include: site and building identification and information signage; parking; exterior pedestrian circulation routes; and street furniture / public amenities.

The following summary observations were made at the time of the audit:

- (a) Two accessible parking spaces are provided and are marked with wall-mounted signage and pavement markings. No access aisle is provided between the two existing accessible parking spaces. When car is parked in accessible space, it potentially obstructs the accessible route leading to the main accessible entrance.
- (b) There are no separated, clearly marked accessible pedestrian routes between site boundaries and main entrance, including no linkages between adjacent facilities. Pedestrians must travel across drive aisles and large parking areas.
- (c) Informational and directional signage is typically not provided to guide users to main entrance at key locations (e.g., when approaching from site boundaries and/or adjacent facilities).
- (d) Generally, no consistent provision of accessible seating or rest areas was identified throughout exterior.







		Photo	0		Cost per		Additional Comment	Budget Allowance (\$)		
Ref#	Accessibility Issue	Ref.	Recommendation(s)	Location(s)	Unit	# of Units		P1 Short-Term	P2 Medium-Term	P3 Long-Term
A.2.0 SITE & BUILDING SIGNAGE										
General Comments			inted on front façade of this facility (south side), as well taking place adjacent to parking lot and main entrance					d not in place.		
A.2.1	Signage: Building identification signage provision appears to be suitable but may be dated and difficult to identify facility when approaching from site perimetre due to lack of site identification signage at strategic points. No address identification signage or directional signage to main entrance was identified (e.g., especially useful for new visitors). Text is typically dark red colour, which contrasts well with white / lighter background of facade.	A1		Main entrance driveway (off of Franklin).	NA	Varies	Facility Management Review			
A.2.2	Informational / Directional Signage: No directional signage is provided to identify location of accessible entrance, when arriving and using South Parking Lot. However, entrance design is prominent with overhead canopy which facilitates identification.	A2	Install identification/directional signage to guide users to location of accessible entrance from accessible parking area, as well as to identify main entrance from all parking areas. Provision and design to be validated by City based on level of use and/or to be coordinated if other exterior renovations are planned.	Main entrance (south side).	\$5,000.00	Varies	Facility Management Review		\$5,000.00	
A.2.3	Lighting: Daytime lighting conditions were reviewed only. Generally, lighting fixtures appear to be provided as part of exterior façade and / or canopy.		Validate illumination of exterior signage during night- time conditions. To be conducted by Facility Manager. Coordinate with Action C.2.1.	Throughout exterior.	Allow \$250.00 for external review	See Action C.2.1.	Facility Management Review	\$250.00		
							Cost Summary	\$250.00	\$5,000.00	\$0.00
							Total Cost A.2.0		\$5,250.00	





		Photo		Cost per		Additional	Budget Allowance (\$)			
Ref#	Accessibility Issue	Ref.	Recommendation(s)	Location(s)	Unit	Jnit # of Units	Comment	P1 Short-Term	P2 Medium-Term	P3 Long-Term
A.3.0	A.3.0 Public Transportation - Transit Stops & Shelters									
A.3.1	A.3.1 Not applicable. Not part of the scope of this project.									
							Cost Summary	\$0.00	\$0.00	\$0.00
							Total Cost A.3.0		\$0.00	





	Accessibility Issue	Photo Recommendation(s)	Location(s)	Cost per Unit		Additional Comment	Budget Allowance (\$)				
Ref#							P1 Short-Term	P2 Medium-Term	P3 Long-Term		
A.4.0	A.4.0 Parking & Passenger Loading Zones										
General Comments											
	Provision & Design: Two (2) designated accessible spaces were identified through wall-mounted and pavement signage out of a total of 30 (+/-). Provision is generally suitable. Spaces are not designed to meet current standards (e.g., pavement markings, & access aisles are not provided). Users must travel behind parked cars and along drive aisle to travel to accessible route that leads to main entrance.	A8, A9	Facility Management to confirm formal count of parking space provisions and whether there are other parking areas are designated for use by visitor's & staff to this facility. Reconfigure existing accessible parking spaces to incorporate a suitable access aisle and dimensions, with a clearly marked accessible path of travel. Ensure any wheel-stops are suitably placed to provide required clear width for an accessible route from accessible parking spaces to the accessible entrance. Link new access aisle to a clearly marked, safe, and continuous accessible route with level transitions as required leading to main entrance. An access aisle at front of accessible spaces should be provided to allow users to travel in front of parking spaces and not behind them. Ensure a clear path of travel to accessible route is marked / separated to prevent parked cars from obstructing approach.	Refer to Site Plan Mapping	\$5,000.00 Cash Allowance	Varies	Facility Management Review	\$5,000.00			
A.4.2	Signage: Wall-mounted signage for accessible parking spaces appears to be suitable. Review if newer signage is required for existing by-laws and/or best practice.	A9	If required, upgrade wall-mounted signage and coordinate with full accessible parking space upgrades. Refer to previous Cash Allowance.	Parking Lot, south side.	Refer to A.4.1	Varies	Facility Management Review				
							Cost Summary Total Cost A.4.0	\$5,000.00	\$0.00 \$5,000.00	\$0.00	





		Photo			Cost per		Additional	Buc	iget Allowance	e (\$)
Ref#	Accessibility Issue	Ref.	Recommendation(s)	Location(s)	Unit	# of Units	Comment	P1 Short-Term	P2 Medium-Term	P3 Long-Term
	Exterior Pedestrian									
General Comments	pedestrian routes are provided in par Note: Terrain appears to be significa	rking area a intly sloped e options ma	es and/or provision is very limited at this location, recogning from site perimetre off of Franklin Avenue. in many areas, when entering site and travelling through be available over the long term. However, short term	gh the drive aisle	s and parking I	ot areas. Provi	sion of new acces	ssible routes (e	.g., public sidev	valks) appear
A.5.1	General Provision: No clearly separated public sidewalk / route is provided from Franklin Ave., linked to accessible parking and entrance.	A1, A2, A3, A4, A5, A16	Coordinate re-design and provision of clearly separated/marked public accessible route (e.g., public sidewalk) from site perimeter with future extensive renovations (if implemented and/or as part of facility replacement in future). Detailed review and design is required to identify provision of a new public sidewalk (e.g., concrete). Curb ramps and tactile walking surface indicators etc., may also be required. No cash allowance is identified at this time for upgrades. An optional cash allowance for preliminary design is provided.	Parking Lot and approach to main entrance (south side).	\$10,000.00 To be determined (full upgrade)	Varies	Detailed Study Required	\$10,000.00		
A.5.2	Surface Conditions: Asphalt and concrete surface transition area is in disrepair (minor).	A10, A17	Repair asphalt surface(s).	Approaches to main entrance.	\$500.00 ea.	2 locations (priority)	Maintenance Required	\$1,000.00		
A.5.3	Running slope: 5% maximum permitted or design as a ramp Overall, route surface is in good to excellent condition, however, running slope is non-compliant exceeding 5% maximum (e.g., running slope from top to bottom ranges between 5.4 to 5.9%).	A13, A14, A15	Replace portions of concrete surfaces and/or regrade surface sections to provide running slope of 5% maximum. Note: It does not appear to be feasible to redesign route as a ramp if facility is being replaced within a short time period. Facility replacement was identified based on feedback from Facility Manager.	Approach to main entrance, from accessible parking area.	\$5,000.00	Varies	Facility Management Review	\$5,000.00		





		Photo			Cost per		Additional	Buc	iget Allowance	⊖ (\$)
Ref#	Accessibility Issue	Ref.	Recommendation(s)	Location(s)	Unit	# of Units	Comment	P1 Short-Term	P2 Medium-Term	P3 Long-Term
A.5.4		A11	Provide directional sign with International Symbol of Accessibility (ISA) to guide users to main entrance. Relocate bike racks to ensure clear width is maintained at all times. Refer to A.4.1 to coordinate moving existing location of one (1) accessible space further away from approach to main entrance (e.g., prevent vehicles from obstructing).	Approach to main entrance, from accessible parking area.	\$500.00 (signage)	1	Maintenance Required	\$500.00		
							Cost Summary	\$16,500.00	\$0.00	\$0.00
							Total Cost A.5.0		\$16,500.00	





		Photo			Cost per		Additional	Bud	iget Allowance	e (\$)
Ref#	Accessibility Issue	Ref.	Recommendation(s)	Location(s)	Unit	# of Units	Comment	P1 Short-Term	P2 Medium-Term	P3 Long-Term
A.6.0	RAMPS									
A.6.1		A22 to A28	Adjust steel gratings of ramp sections to provide running slope of 8.33% maximum. Provide new handrails with extensions (top and bottom, where they do not present a bumping hazard), mounted 865-965 mm high, with suitable grasping surface/dimension (30 - 40 mm diametre maximum). Note: It appeared surfaces of ramp sections could potentially be adjusted since it is not a solid concrete structure, however, this was only a visual observation. Clear width of between 1010 mm (measured between handrail to handrail at bottom entry point) and 1100 mm (measured between concrete wall to outside guard) is suitable. 1200 mm clear width is provided at intermediate landing, between narrowest point at concrete columns).		\$5,000.00 Cash Allowance (handrails & surfacing req'ts)	Varies	Facility Management Review	\$5,000.00		
							Cost Summary	\$5,000.00	\$0.00	\$0.00
							Total Cost A.6.0		\$5,000.00	





		Photo			Cost per		Additional	Buc	lget Allowance	e (\$)
Ref#	Accessibility Issue	Ref.	Recommendation(s)	Location(s)	Unit	# of Units	Comment	P1 Short-Term	P2 Medium-Term	P3 Long-Term
_	STAIRS & STEPS									
A.7.1	Treads & Risers: Tread depth is inconsistent, between 270 mm to 560 mm. Riser height is also inconsistent (varies between 145 to 165 mm high), resulting in potential tripping / slipping hazards.		Existing stair requires a full redesign and upgrade to meet current accessibility requirements and expectations. This does not appear feasible over short term, if facility being replaced. Refer to other stair upgrades recommended for short term in this section. No cash allowance is recommended for full upgrade to stair system.	Stair, main entrance	TBD	Stair System (concrete)	Facility Management Review			
A.7.2	Handrails: Top surface of handrails are mounted too high (where sampled), between 960 mm (top step) to 990 mm (bottom step). No handrail extensions are provided on both sides of stair (e.g., top & bottom), however, due to original design of stairs, horizontal handrail extensions would appear to be projection hazards at bottom landing of stair).		Refer to A.7.1 Short Term: Provide new handrails with extensions (top and bottom, where they do not present a bumping hazard), mounted 865-965 mm high, with suitable grasping surface/dimension (30 - 40 mm diametre maximum).	Stair, main entrance.	\$2,500.00 Cash Allowance	Stair Handrail System	Facility Management Review	\$2,500.00		
A.7.3	Nosings: No colour contrasted stair tread nosings are provided.	A18, A19	Upgrade stair nosings to provide 50 mm depth (preferred) strips and required colour contrast.	Stair, main entrance.	\$750.00 Cash Allowance		Facility Management Review	\$750.00		
A.7.4	Tactile Walking Surface Indicators (TWSI): No Tactile Walking Surface Indicators are provided at top landing of stair, extending the full width of stair.	A18, A19, A20	Provide TWSI at top landing (610 mm depth minimum, extending full length of stair tread).	Stair, main entrance.	\$1,500.00		Facility Management Review	\$1,500.00		
							Cost Summary	\$4,750.00	\$0.00	\$0.00
							Total Cost A.7.0		\$4,750.00	





		Photo			Cost per		Additional	Bud	dget Allowance	∍ (\$)
Ref#	Accessibility Issue	Ref.	Recommendation(s)	Location(s)	Unit	# of Units	Comment	P1 Short-Term	P2 Medium-Term	P3 Long-Term
A.8.0	EXTERIOR AMENITIES 8	STRE	ET FURNITURE							
A.8.1	Seating & Rest Areas: No accessible seating and rest areas were identified. Placement of bicycle rack adjacent to accessible route results in potential bumping and tripping hazard.		Adjust and/or relocate bicycle rack to prevent overhand into pedestrian route leading to main entrance. Refer to A.5.4. There is limited to no landscaped areas at this location, including no adjacent public sidewalk at the front area. With accessible parking spaces located directly adjacent to the main entrance, travel distance for users of mobility aids is very short. No rest areas appear to be required based on assumption users typically arrive at this location by vehicle. Consideration for accessible seating and rest area options may be needed if renovations are considered in future for existing facility. Providing a bench/rest area adjacent to accessible parking spaces could be considered when spaces are upgraded. To be reviewed by City and Facility Management. Note: It does not appear to be feasible to upgrade exterior & amenities if facility is being replaced within a short time period. Facility replacement was identified based on feedback from Facility Manager.		NA NA	TBD	Cash Allowance Recommended			
A.8.2	Amenities & Street Furniture: None identified.		No upgrades required. Refer to A.8.1.	Throughout exterior.	NA	Varies	Facility Management Review			
							Cost Summary	\$0.00	\$0.00	\$0.00
							Total Cost A.8.0		\$0.00	











Approach to facility: No separate public sidewalk is provided from site boundary to main entrance. Some areas of parking lot have significant slope. Building identification signage has strong colour contrast. Exterior site and facility identification signage is limited.



Approach to facility: No separate public sidewalk is provided, linking site boundary with main entrance.



Approach to facility: No separate public sidewalk is provided, as users must walk along drive aisle.

Exterior site and facility identification signage is limited. Main entrance is not clearly marked with signage, however, design is prominent.



Approach to facility: No separate public sidewalk is provided. Some areas have significant slope.



View if main parking lot. Drive aisles are not clearly marked. No clearly marked or designated pedestrian walkways.



View if main parking lot. Generally, parking space markings have faded.







A7

Only some parking spaces are marked.



A10

View of approach to and from main entrance, adjacent to accessible parking spaces. Some minor disrepair between concrete and asphalt surfaces. Approach to accessible route can potentially be obstructed when vehicle is parked in space.



A8

Two accessible parking spaces are provided in main parking lot.



A11

No directional sign is provided to guide users to main accessible entrance. Placement of bicycle rack adjacent to accessible route results in potential bumping and tripping hazard.



Δ9

Accessible spaces are marked with pavement and wall-mounted signage. No access aisle is provided between two spaces and to prevent vehicle from blocking accessible route to main entrance when vehicle is parked (red circle area).



A12

View of approach to and from main entrance. Surface of accessible route is in good condition.







A13 Approach to main entrance from accessible parking spaces (lower section): Running slope is on-compliant at 5.9%.



Approach to main entrance from accessible parking spaces (intermediate section): Running slope is on-compliant at 5.4%.



Approach to main entrance from accessible parking spaces (top section): Running slope is on-compliant at 5.5%.

A15



A16

Main Entrance: View towards parking lot. No separated pedestrian route or sidewalk is provided to link main entrance with site boundary.



Approach to Main Entrance: Some settlement é heaving between concrete & asphalt surfaces, resulting in potential tripping hazard.



A18 Main Entrance: Stair handrail extensions are too short or not provided. No colour contrast is provided on stair nosings.







A19 Main Entrance: No colour contrast is provided on stair tread nosings. No tactile warning surface indicator is provided at top of stair landing.



A22 View of ramp, from top landing and main entrance area. Extensions at top landing are not provided but would also be potential bumping hazards.



A20 Top landing area of stair and ramp at main entrance. No tactile warning surface indicator is provided at top of stair landing.



Ramp, top section (adj. to entrance): Running slope is too steep and non-compliant at 9.2%.



Main entrance: One door leaf is equipped with power door operator. Accessible door is not marked with International Symbol of Accessibility decal. Power door operator control is too small and difficult to identify.

A21



Ramp, intermediate landing: Running slope is suitable at 7.6%.







A25 Ramp:

Ramp: Running slope is too steep at 8.9%, for section at lower end of ramp.



A28

Ramp adjacent to main entrance. Handrail extension is not provided on one side.



A26 Ramp: Running slope is technically noncompliant and too steep at 8.4%, however, it is assumed grating can potentially be adjusted.



View looking towards exterior deck and patio area at rear of facility. View of exit door.



Ramp, bottom section: Running slope is suitable at entry point, at 7.7%.



A30

View from accessible parking area looking towards exit stair.









B.1.0 GENERAL COMMENTS

Interior Environments:

Due to overall conditions of this facility, with limited interior floor space that does not appear to allow for any immediate expansion related to accessibility upgrades (e.g., universal washroom / change rooms), the recommended short term focus for upgrades is to provide accessibility for visitor's related to primary circulation and any immediate upgrades to enhance accessibility or usability (e.g., power door operators, customer service issues etc.). Detailed review and design is required to address accessibility in washrooms and change rooms, as well as related areas for circulation, as there appears to be structural / architectural limitations based on original design.

The following summary observations were made at the time of the audit:

- (a) A unisex washroom is identified as accessible through door-mounted signage, however, features and amenities are typically non-compliant, including limited interior floor space. Overall design is not compliant with current accessible design standards/guidelines and expectations. An adjacent unisex washroom is provided and is not identified as accessible.
- (b) No lowered, accessible counter is provided at service counter.
- (c) Change Room features and amenities were not designed to address accessibility and floor space related to washroom and shower features are typically constrained with limited space.
- (d) Overall, additional strategies to accommodate users with varying types of disabilities will need to be considered by the City over the short term, including provision of accommodations for both staff and visitors based upon request, as well as continuing the use and provision of an accessible transfer lift / water wheelchair for the Pool and Whirpool (Refer to Section D of this report for additional information).







		Photo			Cost per		Additional	Buc	lget Allowance	e (\$)
Ref#	Accessibility Issue	Ref.	Recommendation(s)	Location(s)	Unit	# of Units	Comment	P1 Short-Term	P2 Medium-Term	P3 Long-Term
B.2.0	Building Entrances									
General Comments			ole, with level access off of a landing served by both sta of double doors). Entrance vestibule/foyer consists of a			doors for vestib	ule and foyer are	equipped with	a power door o	pperator for
B.2.1	Entrance Vestibule & Foyer: Clear door width, 810 mm minimum (or 860 mm min recommended). Power operated doors are not marked with the International Symbol of Accessibility (ISA) decal. Level access, beveled threshold and door clear width is suitable at 860 mm (exterior door). Middle door between vestibule and foyer has increased clearance at 893 mm (e.g., door swings further back when activated). D-pull door hardware is suitable (exterior door) and glazing is suitable, provided at top and bottom (all doors). Where pull plate hardware is not accessible, power door operators are provided. Note: 850 mm (min) clear width meets National Building Code requirement.	B5	Ensure accessible doors are marked with ISA decals (both sides).	Main entrance	\$150.00 Cash Allowance	3 doors		\$150.00		
	best practice.									





		Photo			Cost per		Additional	Buc	lget Allowance	e (\$)
Ref#	Accessibility Issue	Ref.	Recommendation(s)	Location(s)	Unit	# of Units	Comment	P1 Short-Term	P2 Medium-Term	P3 Long-Term
B.2.2	Power door operator (PDO) controls: PDO controls are mounted at suitable height between 920 to 960 mm above floor/ground, however, they are typically too small and mounted on door jambs and/or are not mounted clear of any adjacent door swing for safe use. Note: Activated doors are typically the opposite door away from the PDO where doors swing towards controls. No immediate hazards were identified.	B4, B5	With extensive glazing on all doors, users on both sides can see each other and prevent potential bumping hazards where door swings towards a user who may be activating PDO on other side. At time of audit, all PDO controls were in good working order. If PDO's reach end of life cycle, replace with larger controls and re-mount (e.g., provide new PDO controls, exterior and interior sides 600 mm (min) to 1500 mm (max), clear of any inside corner or door swing. Re-adjust all door opening / closing timing as required. Note: It does not appear to be feasible to upgrade PDO controls if facility is being replaced within a short time period. Facility replacement was identified based on feedback from Facility Manager.		\$350.00 ea. (PDO)	Varies	Cash Allowance Recommended			
							Cost Summary	\$150.00	\$0.00	\$0.00
							Total Cost B.2.0		\$150.00	





		Photo			Cost per		Additional	Bud	lget Allowance	÷ (\$)
Ref#	Accessibility Issue	Ref.	Recommendation(s)	Location(s)	Unit	# of Units	Comment	P1 Short-Term	P2 Medium-Term	P3 Long-Term
B.3.0	Main Reception Area	s & Lo	OBBIES							
B.3.1	Reception Counter: No lowered section is provided with required knee space clearance below provided. Top surface of counter is 1050 mm high above floor, which allows standing use only. Open window used for transactions and speaking through is cluttered with equipment and supplies.	B15	Provide lowered accessible service counter. Alternatively, provide an option such as a lowered shelf and/or clipboard, combined with staff training or customer services for users with disabilities. This may not be a high priority if facility is phased out. A cash allowance is identified but is not carried as part of budget.		\$2,500.00	1	Policy / Practice / Procedure Review			
B.3.2	Reception Counter: No assistive listening device identified through signage (e.g., no International Symbol for Hearing Loss pictograph was identified, to indicate the availability of an ALD), for service counters.	B15	Provide assistive listening device (ALD) with required information signage (e.g., International Symbol for Hearing Loss), for service counter. A portable system may be suitable for use at all counters. This may not be a high priority if facility is phased out. A cash allowance is identified but is not carried as part of budget. Note: A portable "UbiDuo" machine to facilitate one on one communication with people who are Deaf or hard of hearing may be more suitable to share across Departments. This device has also been successfully implemented by other municipalities across Canada. Refer to: https://www.scomm.com/product/ubiduo-2-wireless/	Counter, entrance lobby.	\$3,500.00 (ALD) Cash Allowance	1	Policy / Practice / Procedure Review			
B.3.3	Bench Seating: Top surface of benches (e.g., plastic, beige colour) is typically too low at 422 mm. Two (2) benches are provided.	B8, B9	Provide one accessible bench with back & arm support. This may not be a high priority if facility is phased out. A cash allowance is identified but is not carried as part of budget.	Entrance lobby.	\$2,500.00 Cash Allowance	Varies	Facility Management Review			





		Photo			Cost per		Additional	Buc	lget Allowance	e (\$)
Ref#	Accessibility Issue	Ref.	Recommendation(s)	Location(s)	Unit	# of Units	Comment	P1 Short-Term	P2 Medium-Term	P3 Long-Term
B.3.4	Wall Projection: Lower coat hooks project more than 100 mm with no cane detectable side walls.	B18	Install cane detectable side walls at lowered coat hooks and/or "wing walls". Alternatively, remove and re-locate coat hooks where they would not be a bumping / projection hazard.	Entrance lobby/corridor to washrooms.	\$750.00	NA	Cash Allowance Recommended	\$750.00		
B.3.5	Floor Surfaces: No problems identified with ceramic tile flooring at the time of audit. Floor reflects some glare but it is not considered excessive.	B12, B13	Ensure flooring conditions are routinely monitored and maintained (e.g., matting provided and inspected) in order to prevent any potential slipping and tripping hazards. Ensure flooring surface is not highly polished and that a matte finish is maintained.	Entrance lobby / vestibule & corridor.	NA	NA	Maintenance Required			
B.3.6	Display Boards, Awareness & Alternate Formats: Some lowered sections of bulletin boards are mounted too high, above 1100 mm and most information is not legible for users of wheeled mobility aids due to mounting height.	B6, B12, B18	Lower bulletin boards and/or provide key information at accessible height. Ensure posted information addresses accessibility issues for communications / print documentation etc. Provide all priority information and/or brochures to be displayed at accessible height and lower eye / reach level. Ensure staff at this location are provided with disability awareness / sensitivity training as part of City's broader and ongoing staff training initiatives. No Cash Allowance for training of key Staff at this location is provided at this time.		NA	1 (Ongoing Training Modules)	Staff Training / Awareness			
			If required, City should consider providing information re: accessibility conditions online, to assist users with understanding conditions, including areas where full access may not be available (e.g., 2nd floor). Provide future accommodations as required and based on request.	Website.	Internal	with Ongoing	Policy / Practice / Procedure Review			
							Cost Summary	\$750.00	\$0.00	\$0.00
							Total Cost B.3.0		\$750.00	





		Photo			Cost per		Additional	Bud	dget Allowance	e (\$)
Ref#	Accessibility Issue	Ref.	Recommendation(s)	Location(s)	Unit	# of Units	Comment	P1 Short-Term	P2 Medium-Term	P3 Long-Term
B.4.0	INTERIOR CIRCULATION									
General Comments:	•	d corridors	relate to the Change Room, as identified in Section D	of this report.						
B.4.1	Clear Width: Main entrance lobby area provides ample clear width for circulation and is generally open concept. No problems identified, with the exception of temporary barriers due to storage of equipment.	B9, B12	No upgrades required.	Entrance Lobby.	NA	NA				
B.4.2	Clear width: Corridor to washrooms is limited clear width at only 1009 mm. Clear turning space is provided at one end only (when entering) and users would need to backout, if washrooms are occupied and since there is not enough space to change direction and turn around. Due to limited clear width of corridor, there is also no clear wall space at latch side of entrance door to accessible unisex washroom.	B19	No upgrades recommended/required due to structural limitations (e.g., existing concrete block walls and limited floor space adjacent for expansion). Refer to Section 9.0 re: washroom upgrades.	Corridor to washrooms (adj. to Pool Office).	NA	NA	Facility Management Review			
B.4.3		B12, B13	Refer to B.3.5. Ensure flooring surfaces are not highly polished in order to prevent potential slipping hazards and problems with glare.	Entrance vestibule, lobby / corridors (typical).	NA	NA	Maintenance Required			
	,		,	1	1		Cost Summary	\$0.00	\$0.00	\$0.00
							Total Cost B.4.0		\$0.00	





		Photo			Cost per		Additional	Bud	lget Allowance	e (\$)
Ref#	Accessibility Issue	Ref.	Recommendation(s)	Location(s)	Unit	# of Units	Comment	P1 Short-Term	P2 Medium-Term	P3 Long-Term
B.5.0	Doors & Doorways									
General Comments	Additional doors related to other space	es such as	the Pool Office and Changing Room areas are address	ssed ir Section D o	of this report.					
B.5.1	Clear door width: Glass door clear width (emergency exit) was not measured (e.g., signage on door Window wall: adjacent glazing is not clearly marked to prevent potential bumping hazards. However, furniture and signage placement does minimize impact for some sections of glazing.		Install colour contrasted strips (50 MM wide min) across full span of glazing, between 1350 to 1500 mm high), to ensure no bumping hazards, especially for users with vision loss. An additional strip, mounted at lower level, between 850 to 1000 mm is recommended. Note: Clear door width to be validated by Facility Management. Assumption is that no upgrade is required over the short term due to limited use and recognizing facility is scheduled to be phased out.	Viewing Area, exit door (glass).	\$1,500.00 Cash Allowance	Varies	Facility Management Review	\$1,500.00		
B.5.2	Main Entrance(s): Clear door width, 810 mm minimum (or 860 mm min recommended). 822 mm clear width is limited. A power door operator (PDO) is provided. PDO control (interior side of change room vestibule) is too small and mounted on door jamb. Door is not marked with International Symbol of Accessibility decal (ISA), both sides. Note: 850 mm (min) clear width meets National Building Code requirement. 860 mm (min) is recommended as best practice.		Consider removing doorway and providing a secured access gate, with power operator and controls. If door is not upgraded with gate, ensure accessible door is marked with ISA decals (both sides), since it is equipped with power door operator. Provide new PDO control (interior side), 150 mm diametre (minimum) with ISA decal/marking. Long Term: Remove sidelight and provide increased clear door width to 860 mm (minimum). This may not be a high priority if facility is phased out. A cash allowance is identified but is not carried as part of budget.	Entrance to Change Rooms (secured).	\$50.00 (decals) \$750.00 (PDO control)	2	Facility Management Review	\$800.00		
							Cost Summary	\$2,300.00	\$0.00	\$0.00
							Total Cost B.5.0		\$2,300.00	





"		Photo			Cost per		Additional	Bud	get Allowance	e (\$)
Ref#	Accessibility Issue	Ref.	Recommendation(s)	Location(s)	Unit	# of Units	Comment	P1 Short-Term	P2 Medium-Term	P3 Long-Term
B.6.0	Ramps									
General Comments	None provided at this location.									
							Cost Summary	\$0.00	\$0.00	\$0.00
							Total Cost B.6.0		\$0.00	





Ref#		Photo Recommendation(s)		Location(s)	Cost per Unit	# of Units	Additional	P1 Short-Term	get Allowance	e (\$)
	Accessibility Issue		Recommendation(s)				Comment		P2 Medium-Term	P3 Long-Term
B.7.0	STAIRS & STEPS									
General Comments	No stairs are provided at this location	ı, for interioi	areas. Stairs related to Pool deck were reviewed in S	ection D of this re	eport.					
							Cost Summary	\$0.00	\$0.00	\$0.00
							Total Cost B.7.0	\$0.00		





	A a saibilite. I a sai	Photo Becommondation(s)		Cost per	# -511-4-	Additional	P1 Short-Term	Budget Allowance (\$)		e (\$)	
Ref#	Accessibility Issue	Ref.	Recommendation(s)	Location(s)	Unit	# of Units	Comment		P2 Medium-Term	P3 Long-Term	
B.8.0 E	B.8.0 ELEVATORS, LIFTS & ESCALATORS										
General Comments	None provided at this location. Facility	/ is one floo	or level only, with the exception of the basement which	is predominantly	used for mech	nanical / equipr	nent areas.				

Cost Summary	\$0.00	\$0.00	\$0.00
Total Cost B.8.0		\$0.00	





		Photo			Cost per		Additional	Buc	lget Allowance	e (\$)
Ref#	Accessibility Issue	Ref.	Recommendation(s)	Location(s)	Unit	# of Units	Comment	P1 Short-Term	P2 Medium-Term	P3 Long-Term
B.9.0	Washroom Facilities	;								
General Comments	One unisex washroom is identified as 2340 mm wide. Adjacent unisex wash		e through door mounted signage at entrance, which also ot accessible (Refer to Photo B20).	so includes the Int	ternational Syn	nbol of Accessi	bility. Unisex acce	essible washro	om is 1794 mm	depth by
	facility or additional expansion options Change Room Washrooms: For issues	s are explo ues related	nal space to provide a separate, universal washroom was red for using some floor space that is currently part of to washroom facilities in Change Rooms, refer to Seents and expectations. Detailed design and accessibili	the entrance lobb	y and Viewing oort. Generally,	Area.	Ç		·	
B.9.1	Main Entrance(s): Clear door width, 810 mm minimum (or 860 mm min recommended). Clear width of 840 is suitable for existing condition. Door is difficult to open manually due to opening force required (e.g., exceeds 5 pounds of force). No wall / floor space clearance at latch side of door is provided. No power door operator is provided. Knob door hardware is not accessible. Key access is required, which is not accessible (e.g., requires twisting, turning of wrist).	B19	Provide new power door operator (and locking mechanism), with large size PDO controls (exterior and interior sides), mounted 600 mm (min) to 1500 mm (max) clear of any inside corner or door swing. Mark door with International Symbol of Accessibility decal. Notes: 1. A power door operator is required due to lack of clear wall / floor space at latch side of door. 2. Full upgrade of door is not considered feasible, due to overall design constraints related to corridor and interior floor space of this washroom.	Unisex accessible washroom (off of entrance lobby).	\$3,500.00	1		\$3,500.00		
	Note: 850 mm (min) clear width meets National Building Code requirement. 860 mm (min) is recommended as best practice.									





		Photo			Cost per		Additional	Buc	lget Allowance	÷ (\$)
Ref#	Accessibility Issue	Ref.	Recommendation(s)	Location(s)	Unit	# of Units	Comment	P1 Short-Term	P2 Medium-Term	P3 Long-Term
B.9.2		B23	Short Term: Provide occupancy sensor (preferred) and/or lower existing light switch. Replace toilet to provide flush handle on transfer side and/or provide automatic flush control. Relocate toilet to provide centreline 460-480 mm from wall. Provide toilet seat cover. Replace side angled grab bar with an L-shaped grab bar. Relocate toilet paper dispenser as required. Install pipe protection/covers below sink. A smaller sink would be preferred to assist with maneuverability. Coordinate with suitable mirror (lower edge at 1000 mm maximum). Provide lowered soap dispenser. Provide an accessible coat hook.		\$5,000.00 Cash Allowance	Varies	Facility Management Review	\$5,000.00		





		Photo			Cost per		Additional	Bud	get Allowance	: (\$)
Ref#	Accessibility Issue	Ref.	Recommendation(s)	Location(s)	Unit	# of Units	Comment	P1 Short-Term	P2 Medium-Term	P3 Long-Term
B.9.3		B18 to B23	Washroom and Shower facility. Entrance door may need to be off of lobby area (e.g., removal of existing corridor is assumed).	washroom (off of entrance lobby).	\$30,000.00		Detailed Study Required			
B.9.4	Lavatory: Lever blade faucet is suitable. Soap dispenser is mounted too high. Lower edge/reflective surface of mirror is at 1000 mm high max. Generally, limited clear floor space is provided in front of lavatory and a side approach only is available. Note: 820 mm top surface, with 715 mm high knee space below is suitable, including width/depth req'ts. Pipes below are not covered to protect users.	B23	Refer to B.9.2. No upgrade is recommended over the short term.	Men's & Women's washrooms, 1st floor.	NA	NA				
							Cost Summary	\$8,500.00	\$0.00	\$0.00
							Total Cost B.9.0		\$8,500.00	











B1

Main entrance: Level access is provided off of landing serving stair/ramp. PDO control is small (typical) and mounted on window mullion where door swings towards control and user.



Exterior door: Suitable clear width is provided.
PDO control is small (typical) and mounted on door jamb (typical).



Main entrance: Level access is provided. Beveled threshold is suitable.



В

Middle door, between vestibule & foyer: Suitable clear width is provided. PDO control is small (typical) and mounted on door jamb (typical).



Main entrance: PDO control is too small and mounted on door jamb.



View of entrance to Pool Change Rooms: Power door operator is provided. Door is not marked with international symbol of accessibility decal. Generally, information on display is posted too high.







View of approach to main entrance and entrance to Office.



Viewing Area: No arm rest options provided for bench seating. Potential rest area and transfer space beside bench is temporarily obstructed by signage.



Viewing Area: No arm rest options provided for bench seating. Seating surface is typically too low.



Viewing Area: Glazing is not marked to prevent potential bumping hazards especially for users with vision loss. Glass entry/exit door and adjacent glazing is difficult to identify, especially for users with vision loss.



Viewing Area: Generally, floor space is very well maintained. No major problems were identified. bench seating. Bench seating surface is typically too low.



Viewing Area: Generally, information on display boards is posted too high.



B10





View of service counter. No overhead signage is provided to identify service counter, however, design is prominent and counter is highly visible upon entering. No accessible counter or assistive listening device is provided.



Entry vestibule to Change Rooms & Staff Areas (exterior side): Clear door width is limited.



B14
Service counter: No accessible counter provided.
At time of audit, power door operator was not turned on when tested by activating PDO control.



Entry vestibule to Change Rooms & Staff Areas (interior side): PDO control is small and mounted on door jamb.



Service counter: Window for communication is cluttered with equipment / supplies. No assistive listening device is provided at service counter for users with hearing loss.



Viewing Area: Coat hooks project into adjacent accessible route and approach to washrooms. Generally, information on display boards is posted too high.







Corridor and approach to washrooms. Limited clear width provided throughout corridor. No wall clearance at latch side of door is provided (Red arrow). No power door operator is provided.



Unisex Accessible washroom: Door swings inwards, which limits maneuverability when entering / exiting. Limited interior floor space, including area in front of lavatory, which generally allows side approach only.



Unisex washroom: Not identified as accessible through door mounted signage, Interior floor space is very limited. Grab bars are provided at toilet.



Unisex Accessible washroom: Some interior amenities are non-compliant and overall, maneuverability is problematic due to limited interior floor space, including area in front of lavatory.



Unisex accessible washroom: Generally, interior floor space is non-compliant and limited clear turning circle (less than 1500 mm), as well as interior amenities. Manual flush control is not on transfer side of toilet. Transfer space at side of toilet is too small.



B22



SECTION C: Building Systems, Controls & Communications





C.1.0 GENERAL COMMENTS

Building Systems, Controls and Communications:

Key elements reviewed in this section include: Exterior and Interior Lighting, Interior Signage & Wayfinding, Emergency Systems and Public Amenities.

The following summary observations were made at the time of the audit:

- (a) It appears interior lighting is centrally controlled and operated by Staff only, for main areas such as Pool.
- (b) Generally, interior signage and wayfinding system is not provided. Typical signage is dated, with limited and/or no accessible design features integrated. However, facility is very small, with staff immediately available at the service counter, therefore, any major wayfinding system is not expected. Washrooms available adjacent to entrance lobby may be difficult to identify, since entrances with signage are located down a corridor and they are not immediately identifiable.
- (c) No visual alarms for users with hearing loss were identified. Dire alarm pull stations are typically mounted too high for users of wheeled mobility aids (e.g., wheelchairs / scooters).
- (d) Accessible public amenities are typically provided at this location, however, accessible design features are inconsistent and some non-compliance is identified in this report, such as operating controls and/or temporary barriers that may obstruct approach and use of amenities.









	Accessibility Issue	Photo Ref.			Cost per		Additional	Buc	lget Allowance	: (\$)
Ref#			Recommendation(s)	Location(s)	Unit	# of Units	Comment	P1 Short-Term	P2 Medium-Term	P3 Long-Term
C.2.0	EXTERIOR LIGHTING									
	Lighting Levels: Night time light levels were not reviewed as part of the scope of this project. To be validated by Facility Manager.		A formal review of exterior lighting conditions to be conducted by Facility Manager during night-time conditions.	Throughout exterior.	\$350.00 Cash Allowance (External Study)	1	Facility Management Review	\$350.00		
							Cost Summary	\$350.00	\$0.00	\$0.00
						Total Cost \$350.00				





		Photo			Cost per		Additional	Buc	lget Allowance	∍ (\$)
Ref#	Accessibility Issue	Ref.	Recommendation(s)	Location(s)	Unit	# of Units	Comment	P1 Short-Term	P2 Medium-Term	P3 Long-Term
C.3.0	INTERIOR LIGHTING									
C.3.1	General: Lighting levels appeared to be suitable where they were observable at time of audit. Some areas were not illuminated at time of audit but suitable fixtures and task lighting options appeared to be in place.		No upgrades identified. Interior lighting conditions to be validated by Facility Manager (if required).	Various locations, throughout interior.	NA	NA	Facility Management Review			
C.3.2	Lighting controls: Typically, appear to be centrally controlled for public areas and Pool (e.g., no switches). Light switch in unisex accessible washroom is mounted too high, at 1314 mm.		No upgrades recommended at this time. No cash allowance is identified at this time. When interior areas are retrofitted in future and/or based on staff requests for accommodation (e.g., office areas), lower light switches between 900 - 1000 mm and upgrade to "rocker" style switches during future interior upgrades (and not to exceed 1200 mm high from floor). Provide occupancy sensor controls where suitable. Prioritize lowering where switches are independently controlled by public or staff and where they are located along accessible routes. Patch and repair surfaces as required.	accessible	\$1,500.00 ea. (lowering)	Varies	Facility Management Review			
					•		Cost Summary	\$0.00	\$0.00	\$0.00
							Total Cost C.3.0		\$0.00	





		Photo			Cost per		Additional	Bud	dget Allowance	÷ (\$)
Ref#	Accessibility Issue	Ref.	Recommendation(s)	Location(s)	Unit	# of Units	Comment	P1 Short-Term	P2 Medium-Term	P3 Long-Term
General Comments	difficult to identify, since entrances w	taff immediath signage B13 C3, C4, C5	ately available at the service counter, therefore, any mare located down a corridor and they are not immediated. A preliminary cash allowance specific to implementation of accessible overhead & identification signage is recommended at this time. Conduct a detailed and coordinated signage & wayfinding study for all facilities, City-wide, based on accessibility audit findings for the portfolio as a whole Implement interior signage upgrades according to requirements of current Accessibility Design Guidelines/standards & best practices. City should develop formalized Guidelines and strategies (e.g., use of pictograms, colour contrast, print size etc.). Detailed Study and Review is required prior to implementation to ensure consistency and whether feasible, recognizing this facility is scheduled for replacement. Upgrades should be prioritized for higher use public areas and amenities (e.g., washrooms). Existing signage system can be upgraded over the long term, if areas of the facility are renovated (e.g., washrooms / change rooms). Based on size of facility, no cash allowance is recommended for a study/review related to this facility.	Service Counter, Washrooms and Drinking Fountain (entrance lobby).	finding system	NA	Facility Management Review	/ailable adjace	nt to entrance k	obby may be
							Cost Summary	\$2,500.00	\$0.00	\$0.00
						Total Cost \$2,500.00				





		Photo			Cost per		Additional	Bud	dget Allowance	e (\$)
Ref#	Accessibility Issue	Ref.	Recommendation(s)	Location(s)	Unit	# of Units	Comment	P1 Short-Term	P2 Medium-Term	P3 Long-Term
C.5.0	EMERGENCY SYSTEMS	- FIRE	& Life Safety Issues							
General Comments	A fire alarm system was identified for	this facility	, with fire pull stations provided at key locations.							
C.5.1	Fire alarm pull stations: Typically mounted too high for reach by users of mobility aids, at 1552 mm or higher. (Sampled at main entrance lobby, interior side of foyer door, adjacent to Office).	C2	Lower fire alarm pull station controls that are provided along accessible routes, as interior upgrades are implemented over time. Patch and repair previous mounting locations. No Cash Allowance is identified at this time.	Various locations, throughout interior.	\$1,500.00 ea.	Varies	Facility Management Review			
C.5.2	Visual alarms: None provided for users who are Deaf.		Integrate and coordinate installation of visual alarm strobes to accommodate users who are deaf (assumed existing system can be adapted). Placement of visual alarms to be determined based on detailed review of current alarm system. To be validated by Facility Manager if existing system can be upgraded. No Cash Allowance is identified at this time. To be coordinated if upgrades implemented (e.g., prioritized and costed as part of new universal washroom if provided).	Throughout interior. Universal Washroom (Proposed, adj., to entrance lobby)	NA	NA	Detailed Study Required			





SECTION C: BUILDING SYSTEMS, CONTROLS & COMMUNICATIONS

		Photo			Cost per		Additional	Buc	lget Allowance	⊋ (\$)
Ref#	Accessibility Issue	Ref.	Recommendation(s)	Location(s)	Unit	# of Units	Comment	P1 Short-Term	P2 Medium-Term	P3 Long-Term
C.5.3	Evacuation procedures: None formally identified during audit. Fire & Life Safety: No posted plan was identified, specifically referencing accessibility. Stair access only appears to be provided at rear of facility (west side). Note: Emergency Exit from Pool Deck to Viewing Area (entrance lobby) was not opened, due to emergency signage posted on door.	A29, A30	City and Facility Manager to validate formal emergency evacuation policies, procedures and practices at this location, including means of egress for users of mobility aids and people with varying disabilities. This includes addressing evacuation from areas where there is no direct exit to grade (e.g., rear area of Pool) and posting of information for Visitor's to the building and Staff, as required. Provide Staff Training and Awareness as required, over both the short and long terms. Note: Coordinate training with development of internal policies and related procedures. Coordinate and Consult with City Fire Department / personnel.	lobby).	NA	NA	Policy / Practice / Procedure Review			
							Cost Summary	\$0.00	\$0.00	\$0.00
							Total Cost C.5.0		\$0.00	





SECTION C: BUILDING SYSTEMS, CONTROLS & COMMUNICATIONS

		Photo			Cost per		Additional	Buc	lget Allowance	· (\$)
Ref#	Accessibility Issue	Ref.	Recommendation(s)	Location(s)	Unit	# of Units	Comment	P1 Short-Term	P2 Medium-Term	P3 Long-Term
C.6.0	PUBLIC AMENITIES - PU	IBLIC T	ELEPHONES, DRINKING FOUNTA	INS, ETC.						
C.6.1	Drinking Fountain: An accessible drinking fountain is provided. Approach was temporarily obstructed due to placement of bin / equipment. Location of fountain is difficult to identify. Suitable clear knee space is provided below at 685 mm high, with top surface at 783 mm. Operating controls at 727 mm high.	C5	Provide overhead identification signage. Remove temporary obstructions. No other upgrades required.	Entrance lobby / service counter area.	\$500.00 Cash Allowance	NA	Maintenance Required	\$500.00		
C.6.2	Public Telephone: Partial operating controls are typically mounted too high, with some exceeding 1200 mm, measured at 1330 mm. Lower edge is not cane detectable for users with vision loss when approaching from sides.	С3	With phone service provider, City to coordinate the upgrade of existing public telephone to include lowering and/or new phone with updated accessible features for people with a hearing loss and others. Provide suitable identification signage, with International Symbol of Hearing Loss pictogram mounted overhead. Ensure lower edge is cane detectable (both sides) and/or install wing walls.	Entrance Lobby.	Service Provider	1	Facility Management Review			
C.6.3	Accessible Vending Machines: None provided. Top operating control measured at 1209 mm. Lower vending slot is suitable at 484 mm high, however, it requires users to reach in and down to obtain container which is difficult for users with limited manual dexterity.	C1	City to consider replacement of existing and/or provision of additional vending machines with accessibility features. To be validated with supplier. Note: Adjustment of legs of machine may be an option to address upper reach range issues. Replacement of vending slot may also be option with supplier.	Entrance Lobby.	NA	NA	Facility Management Review			
							Cost Summary	\$500.00	\$0.00	\$0.00
							Total Cost C.6.0		\$500.00	





SECTION C PHOTOS: BUILDING SYSTEMS, CONTROLS & COMMUNICATIONS





All operating controls are not accessible for existing vending machine (e.g., some upper controls exceed 1200 mm max).



Generally, space identification signage is dated and/or temporary, with no accessibility features provided (e.g., braille / tactile).



Entrance Foyer, Fire pull is mounted too high, at 1500 mm +.



An accessible drinking fountain is provided adjacent to service counter but may be difficult to identify due to limited signage. Approach is temporarily obstructed by placement of recycling bin and cleaning equipment.



Some telephone controls are mounted too high, above 1200 mm from floor. Lower edge is not cane detectable for users with vision loss when approaching from sides. No overhead signage is provided at corridor to washrooms to assist with their identification.





SECTION D: Special Facilities, Spaces & Environments





D.1.0 GENERAL COMMENTS

Special Facilities, Spaces and Environments:

This section reviews accessibility features related to:

- 1. Pool and Related Amenities;
- 2. Change Rooms; and
- 3. Staff Offices / Work Areas.

Due to limited accessibility features and amenities provided at this location as part of its original design and considering the age of this facility, extensive renovations are required to address current accessible design requirements. As a result, for many upgrades, detailed review and design is required and costing would require additional feasibility studies and/or analysis. No Cash Allowance is identified for some recommended upgrades as identified in this report. This facility was also identified as being replaced in the near future.



The following summary observations were made at the time of the audit:

- (a) A visual audit of pool areas was primarily conducted since it was very busy at time of audit and to protect privacy of users. A review of Women's Change Room was not conducted since it was occupied at time of audit. Based on a review of floor plans, it was assumed design features were typically the same as in Men's Change Room.
- (b) There are two (2) Change Rooms provided in total, one for Men and one for Women. These change rooms are intended to provide accessible features / amenities, however, they are typically non-compliant to current accessibility requirements and expectations. Overall, it appears that there is limited interior floor space for any reconfiguration and expansion would be required (e.g., a new addition for programming space). Detailed review and design is required related to potential upgrades for typical Pool amenities, including Change Rooms.
- (c) To meet current accessibility requirements and best practices, extensive renovation of the Pool and interior facilities is required, including accessible ramping systems for access into and out of the pool / whirlpool, or as part of circulation around the pool deck, where there are significant elevation changes in some areas, as well as to Solarium / Sun Deck Areas at the rear of the facility.





					Cost per			Buc	lget Allowance	⊖ (\$)
Ref#	Accessibility Issue	Photo Ref.	Recommendation(s)	Location(s)	Unit	# of Units	Additional Comment	P1 Short-Term	P2 Medium-Term	P3 Long-Term
D.2.0	ASSEMBLY AREAS, ACT	FIVITY F	ROOMS & MEETING ROOMS							
General Comments	No assembly areas, activity rooms or	meeting ro	oms were identified at this facility.							
							Cost Summary	\$0.00	\$0.00	\$0.00
							Total Cost D.2.0		\$0.00	





					Cost per			Bud	lget Allowance	· (\$)
Ref#	Accessibility Issue	Photo Ref.	Recommendation(s)	Location(s)	Unit	# of Units	Additional Comment	P1 Short-Term	P2 Medium-Term	P3 Long-Term
D.3.0	OFFICE ENVIRONMENTS	8								
General Comments	identified (e.g., doors and doorways). Generally, administrative office has p	otential floo	esumptions were made to identify potential accessibility or space for circulation by users of wheeled mobility aid ade with existing furniture, if flexible and if it could be re-	ls, based on a re	view of floor pla	ans.		e similar desigr	n features may l	nave been
D.3.1	Main Entrance(s): Clear door width, 810 mm minimum (or 860 mm min recommended). Entrance door clear width is too narrow at 840 mm or less (assumed - door was locked at time of audit). Clearance is suitable for existing condition. Knob door hardware is not accessible. Door mounted signage is not accessible. Note: 850 mm (min) clear width meets National Building Code requirement. 860 mm (min) is recommended as best practice.	D31	No upgrade is recommended over the short term. Typically, floor space and furniture in office appears to be flexible for some accommodations to be made. No power door operators are recommended at this time, unless based on staff request for accommodation, and / or if a high level of public use is expected. Upgrade is not considered a high priority at this time, since space appears to have limited public use. A cash allowance is identified for potential upgrades but is not applied to final budget at this time.	Pool Office.	\$10,000.00 (door & hardware replacement) \$500.00 (lever hardware set) Optional: \$3,500.00 (power door operator)	1	Facility Management Review			





					Cost per			Bud	get Allowance	e (\$)
Ref#	Accessibility Issue	Photo Ref.	Recommendation(s)	Location(s)	Unit	# of Units	Additional Comment	P1 Short-Term	P2 Medium-Term	P3 Long-Term
D.3.2	Main Entrance(s): Clear door width, 810 mm minimum (or 860 mm min recommended). Entrance door clear width is too narrow at 820 mm. Clearance is suitable for existing condition. Push bar door hardware is on one side. Pull-plate door hardware on staff side is not accessible (e.g., requires tight grasping to operate). Vestibule floor space is also limited, especially for users of wheeled mobility aids. However, a 1500 mm clear turning circle appears to be accommodated. Note: 850 mm (min) clear width meets National Building Code requirement. 860 mm (min) is recommended as best practice.	D3, D4	No upgrade is recommended over the short term. Provide staff accommodations based upon request. Expansion of floor space would not be readily achievable based on existing location of door less entrance corridors to change rooms, vestibule configuration and due to structural limitations (e.g., existing concrete block walls and limited floor space adjacent for expansion).	Entry to Staff Area, Pool (off of vestibule to change rooms	NA	NA	Policy / Practice / Procedure Review			
D.3.3	Work Related Areas: The pool staff work areas provides limited clear floor space, and no specific accessible features were identified. Floor surface is significantly sloped (e.g., cross slope) for drainage. Maneuverability is typically limited with the need to reconfigure furniture/layout to provide any future accommodations for users of mobility aids. Typical furniture is not accessible, including work surfaces and/or counters that may be available.	D5, D6, D7, D8	City to provide accommodations as required for staff / public, based upon request. If required, upgrades can be addressed as part of City procurement: future purchases for furniture / equipment can include accessibility provisions (e.g., seating, tables, use of colour contrast, accessible operating control heights, and other features etc., depending type of furniture or equipment). No cash allowance is identified at this time. Detailed design and review is required.	Staff Area, Pool.	NA	NA	Facility Management Review			
		I					Cost Summary	\$0.00	\$0.00	\$0.00
							Total Cost D.3.0		\$0.00	





					Cost per			Buc	lget Allowance	e (\$)
Ref#	Accessibility Issue	Photo Ref.	Recommendation(s)	Location(s)	Unit	# of Units	Additional Comment	P1 Short-Term	P2 Medium-Term	P3 Long-Term
	Pools, Spas & Splash		b e limited and/or not provided. No ramping systems are		na a a f Ala a na a	l is all dispersed		anti-on all an ana	Frietina along	d
General Comments			ramping systems (e.g., north and east side of pool de		reas or the poc	n, moduling wi	nere triere are elev	alion changes	. Existing slope	ed Toutes are
D.4.1	Entry and Exit Points: No accessible ramp system is provided for access into main pool. A partial, sloped route is provided at Learner's Pool but it is not compliant.		A pool transfer lift and/or use of a water wheelchair appears to be available for short term accommodations. A cash allowance is identified if a new pool lift is required, however, it is not carried as part of the final budget estimate. Ensure lift is located where water level does not exceed 1220 mm and provide clear deck space for suitable transfer to the seat of the lift. Ensure pool lift complies with best practices. Extensive renovation of Pool would be required for accessibility. There is also limited space on pool deck for ramping.	Pool.	\$7,500.00	1 (Portable Pool Lift System)	Policy / Practice / Procedure Review			
D.4.2	Entry and Exit Points: Stair access only is provided into Whirlpool, which is elevated. A transfer lift is available. Some treads of steps have partial, colour contrasted nosings that typically do not extend full width of stair.		Extensive renovation of Whirlpool would be required for full accessibility compliance. There is also limited space on pool deck for ramping. Provide colour contrasted and non-slip tread nosings on all steps consistently, extending full width of steps. Provide as part of annual upgrades (e.g., painting and related maintenance). A Cash Allowance is recommended for short term, while Pool continues to operate.		\$3,000.00 Cash Allowance	Varies	Maintenance Required	\$3,000.00		





					Cost per			Bud	lget Allowance	e (\$)
Ref#	Accessibility Issue	Photo Ref.	Recommendation(s)	Location(s)	Unit	# of Units	Additional Comment	P1 Short-Term	P2 Medium-Term	P3 Long-Term
D.4.3	Pool Deck: Generally, accessible routes are partially provided around south, west and east sides of pool deck. When approaching north side of pool, deck is elevated significantly and sloped routes are not fully compliant for required accessible ramping systems. This includes the provision of a handrail typically on one side only.	,	No upgrade is recommended at this time. A complete re-design of sections of pool decking would be required to address accessibility and would need coordination with other upgrades (e.g., access into and out of Pool areas, Solarium, Sun Deck etc.).	Pool Deck (varies).	NA	NA				
D.4.4	Accommodations & Awareness: Staff Training to be validated by Facility Manager, including accommodating users with varying types of disabilities in pool recreational environment.		Ensure staff at this location are provided with training on how to use accessible equipment and how to interact and be aware and sensitive to the diverse needs of all users. Staff to provide accommodations as requested. Coordinate with ongoing staff customer service training, conducted for recreation facility staff on an ongoing basis.	All Staff.	NA	NA	Staff Training / Awareness			
							Cost Summary	\$3,000.00	\$0.00	\$0.00
							Total Cost D.4.0		\$3,000.00	





					Cost per			Bud	lget Allowance	: (\$)
Ref#	Accessibility Issue	Photo Ref.	Recommendation(s)	Location(s)	Unit	# of Units	Additional Comment	P1 Short-Term	P2 Medium-Term	P3 Long-Term
D.5.0	Dressing & Change F	Rooms	3							
General Comments:	Each change room share a centralize features are intended to be provided	ed washroo but are typi	ooms provided, one for Men and one for Women. m and shower space, located at the ends of the rooms ically not compliant to meet current accessibility require anditions. Women's Change Room was occupied at time	ements or expecta		ed as accessib	le through signage	, however, so	me accessible a	amenities or
D.5.1	Entrance: Men's Door less entry with corridor, 1193 mm clear width. This reduces to 979 mm clear width, where entrance corridor meets first set of lockers.	D10	No upgrade is recommended over the short term. Provide public accommodations based upon request, including assistance where clear width for circulation may be limited. Expansion of floor space would not be readily achievable based on existing location of door less entrance corridors to change rooms, vestibule configuration and due to structural limitations (e.g., existing concrete block walls and limited floor space adjacent for expansion).	Men's Change Room (sampled).	NA	NA	Policy / Practice / Procedure Review			
D.5.2	Entrance: Women's Door less entry with corridor, 1182 mm clear width, where measured (close to entry point).	D9	Refer to D.5.1.	Women's Change Room.	NA	NA	Policy / Practice / Procedure Review			





					Cost per			Buc	lget Allowance	∋ (\$)
Ref#	Accessibility Issue	Photo Ref.	Recommendation(s)	Location(s)	Unit	# of Units	Additional Comment	P1 Short-Term	P2 Medium-Term	P3 Long-Term
D.5.3	General Circulation (Interior): Circulation through the change room is limited, due to placement of benches in between lockers and/or where lockers limit clear width. Typical floor space in washroom and shower areas is very limited. Cross-slope of some areas of floor surface is non-compliant and designed for drainage.	D13, D14	Refer to D.5.1. Provide public accommodations based upon request, including assistance with circulation. Overall, interior floor space is limited. Note: Assumed same conditions for Women's Change Room.	Men's Change Room (sampled).	NA	NA	Policy / Practice / Procedure Review			
D.5.4	Entrance to Pool Deck: Clear width of corridor from shower to pool deck ranges between 1157 to 1180 mm which is limited but suitable for an existing condition.		Refer to D.5.1. Note: Assumed same conditions for Women's Change Room.	Men's Change Room (sampled).	NA	NA	Policy / Practice / Procedure Review			
D.5.5	Lockers & Benches: No accessible lockers with required clear floor space in front / adjacent were identified and/or marked through signage. Bench seating top surfaces are too low at 375 mm. Some lower lockers appear to be suitable, however, operating hardware generally is not accessible (e.g., requires key access).	D15	No extensive upgrade is recommended over the short term. A cash allowance is recommended for public accommodation. Provide public accommodations based upon request, including assistance with adapting an existing locker & bench seat for accessibility if required (e.g., lower lockers, where clear floor space is available). This should be coordinated with other accessibility upgrades as needed. Note: Assumed same conditions for Women's Change Room.	Men's Change Room (sampled).	\$1,500.00 Locker Upgrade	2 General Upgrades	Staff Training / Awareness	\$3,000.00		





					Cost per			Buc	lget Allowance	: (\$)
Ref#	Accessibility Issue	Photo Ref.	Recommendation(s)	Location(s)	Unit	# of Units	Additional Comment	P1 Short-Term	P2 Medium-Term	P3 Long-Term
D.5.6		D20, D21,	Consider addressing minor upgrades over short term as follows: (Detailed review required to confirm best practices during implementation) 1. Adjust door self-closing hinges and check all operating hardware to ensure in working condition, including provision of lowered coat hook. 2. Install new or relocate existing toilet paper dispenser at compliant height at 600 mm maximum above floor, 300 mm maximum in front of seat. Install toilet seat cover for support. 3. Lavatory: Adjust knee space clearances below (e.g., reconfigure piping). Install pipe protection. Provide accessible soap dispenser. Notes: 1. Assumed same conditions for Women's Change Room. 2. Removal of adjacent stall would be required to provide an accessible stall in general.	Men's Change Room (sampled).	\$3,000.00 Cash Allowance	General Upgrades	Staff Training / Awareness	\$6,000.00		





					Cost per			Bud	get Allowance	e (\$)
Ref#	Accessibility Issue	Photo Ref.	Recommendation(s)	Location(s)	Unit	# of Units	Additional Comment	P1 Short-Term	P2 Medium-Term	P3 Long-Term
D.5.7	Shower: Level access is provided to multiple- occupancy shower area. Clear width of 1109 mm is provided at main entry point into shower area from Change Room, which is suitable. However, no shower with accessible controls / seating was identified and generally, clear floor space is limited since shower area accommodates multiple users.		Provide public accommodations based upon request, including assistance with circulation. Consider addressing minor upgrades over short term as follows: 1. Provide at least one (1) accessible handheld shower control system and related amenities, including shower seat and/or shower wheelchair (accommodations may differ). Note: Assumed same conditions for Women's Change Room.	Men's Change Room (sampled).	\$1,500.00 Cash Allowance	2 General Upgrades	Staff Training / Awareness	\$3,000.00		
							Cost Summary	\$12,000.00	\$0.00	\$0.00
							Total Cost D.5.0		\$12,000.00	











Entrance vestibule area, leading to Men's & Women's Change Rooms and Staff Work Area. Floor space is very limited.



Entrance to staff work area: Floor space is very limited. Door hardware is push bar type (door swings into room).



Entrance vestibule area, leading to Men's & Women's Change Rooms and Staff Work Area. Floor space is very limited.



Staff Work Area (adj. to Pool): Circulation is typically very limited. No accessible features identified.



Entrance to Change Room vestibule, from Staff work area (adj. to Pool): Floor space is very limited on both sides. Pull-plate door hardware is not accessible. Door clear width is limited.



Staff Work Area (adj. to Pool): Circulation is typically very limited, especially when door is used since it swings into space. No accessible features identified.

D6







Staff Work Area (adj. to Pool): Circulation is typically very limited in between fixed furniture.

No accessible features identified.



D10 Entrance corridor to Men's Change Room.
Circulation clear width is typically limited for larger wheeled mobility aids. Identification signage is not accessible.



Staff Work Area (adj. to Pool) & Equipment Area: No accessible features identified.



Men's Change Room: Clear width is reduced at entrance, adjacent to lockers.



Entrance corridor to Women's Change Room.
Clear width is typically limited for larger wheeled mobility aids. Identification signage is not accessible.



View of Men's Change Room. Clear width for circulation around benches and in between lockers is typically limited.







Men's Change Room: Circulation for users of mobility aids is limited. Typical bench seating is too low. No accessible lockers identified through signage and/or operating hardware, however, some lower lockers may be adaptable.



D16

Men's Change Room: Circulation clear width is typically limited for larger wheeled mobility aids. Cross-slope of some areas of floor surface is non-compliant and designed for drainage.



Men's Change Room: Typical bench seating is too low. No accessible lockers identified through signage and/or operating hardware



Men's Change Room: A lowered urinal with auto flush control is provided. No upgrade is recommended for this feature since facility is scheduled for replacement.



Men's Change Room: Circulation clear width is typically limited for larger wheeled mobility aids.



Men's Change Room: View of clear floor space adjacent to urinals and approach to accessible stall. Cross-slope of some areas of floor surface is non-compliant and designed for drainage.







D19

Men's Change Room: Entrance door is not selfclosing. Coat hook is mounted too high.



Men's Change Room: Clear floor space in front of lavatory is uneven.



D20

Men's Change Room: Transfer space at side of toilet is too narrow. Stall dimensions and clear floor space is limited. Angled side grab bar is not preferred. Toilet paper dispenser is mounted too high and too far for reach.



Men's Change Room: Approach to shower stalls (multiple occupancy). Lowered, automatic hand dryer is provided.



Men's Change Room: Top surface height is suitable, however, knee space below is obstructed due to pipes. No pipe protection below lavatory. Angled mirror and lever faucet control are suitable.



Men's Change Room: Level access is provided into shower, however, no accessible features / controls were identified. Floor space is limited recognizing showers are multiple occupancy.








D25

Men's Change Room: Corridor clear width is very limited, from shower area into Pool deck.



D28 Vie

View of stairs to elevated whirlpool. Stair nosings have partial colour contrast and/or has faded. No ramped access for users of wheeled mobility aids was identified. A transfer lift is available over the short term.



Men's Change Room: Corridor clear width is very limited, from shower area into Pool deck.



D29

View of typical pool deck, from Men's Change Room entry. Some maintenance was taking place at time of audit.



D27

View of Pool deck from Men's Change Room.



D30

Pool: No accessible ramp is provided. A pool lift appears to be available over the short term. Additionally, a water wheelchair is available at this location.





D31

View of typical pool deck surface: Beige colour contrast is provided around pool perimetre, compared to darker blue tile surfacing.



Pool Office: Entrance was locked at time of audit.
Clear width is generally suitable for existing condition. Knob door hardware is not accessible.



Pool Office: Door mounted signage is dated and/or temporary, with no accessibility features provided (e.g., braille / tactile).

D33





Yellowknife Community Arena

FOR STAFF REVIEW D1 - February 2018

Prepared for:



Prepared by:



SPH Planning & Consulting Ltd 113 Miranda Avenue Toronto, ON M6B 3W8



Table of Contents

	Introduction	2		
	Facility Audit Summary	4		
	Site Mapping & Floor Plans	5		
	Barrier Removal Action Plan	6		
S	ection A: Exterior Environments	A1		Section C: Building Syst
A.1.0	General Comments	A2	C.1.0	General Comments
A.2.0	Site & Building Signage	A3	C.2.0	Exterior Lighting
A.3.0	Public Transportation – Transit Stops and Shelters	A5	C.3.0	Interior Lighting
٩.4.0	Parking and Passenger Loading Zones	A6	C.4.0	Interior Signage and Wayfindin
٩.5.0	Exterior Pedestrian Routes	A8	C.5.0	Emergency Systems - Fire and
4.6.0	Ramps	A10	C.6.0	Public Amenities - Public Telep
A.7.0	Stairs and Steps	A10		Section C Photos
4.8.0	Exterior Amenities and Street Furniture	A11		
	Section A Photos	A12		
S	ection B: Interior Environments	B1		Section D: Special Facilitie
3.1.0	General Comments	B2	D.1.0	General Comments
3.2.0	Building Entrances	В3	D.2.0	Assembly Areas, Activity Rooms
3.3.0	Main Reception Areas and Lobbies	B5	D.3.0	Kitchens, Cafeterias and Dining
3.4.0	Interior Circulation Routes and Corridors	B6	D.4.0	Office Environments
B.5.0	Doors and Doorways	B8	D.5.0	Arena Facilities
3.6.0	Ramps	B10	D.6.0	Dressing & Change Rooms
B.7.0	Stairs and Steps	B11		Section D Photos
B.8.0	Elevators, Lifts and Escalators	B13		
3.9.0	Washroom Facilities	B14		
	Section B Photos	B17		





1.0 Introduction

This Barrier Removal Action Plan identifies all work and upgrades required to make the **YK Arena** accessible, meeting the needs of all building users from a 'cross-disability' perspective. The overall goal of this project is to improve the level of accessibility experienced at this location by users with a broad range of disabilities. Accessibility compliance for this building was evaluated based on criteria established within the Ontario Building Code (OBC 2012, Section 3.8, including amendments for 2015), the Canadian Standards Association's "Accessible Design for the Built Environment" (B651-12, revised 2015) design standard, the AODA's Integrated Accessibility Standards Regulations (IASR) "Design of Public Spaces Standards" (Part IV.1, Accessibility Standards for the Built Environment), recognized "best practices" including the **City of Calgary Accessibility Design Standards (2016) / BF Design Guide (2017),** and the consultant's audit experience.

1.1 Report Organization

The Barrier Removal Action Plan is organized as a spreadsheet, following the headings used to describe a typical "journey sequence" a user might take, which is also used during the auditing process. This allows easy cross-referencing by municipal Staff and Facility Managers responsible for this location. The Action Plan consists of **four (4) Sections**:

- A: Exterior Environments
- **B: Interior Environments**
- C: Building Systems, Controls and Communications
- D: Special Facilities, Spaces and Environments

For each Section, detailed recommendations are provided to remove barriers and address any accessibility issues identified during the audit process. Priorities for removing barriers related to specific building elements and the location of barriers are also identified. Finally, estimates for removing barriers, based on the number of units involved or 'quantity', are identified to establish a detailed barrier removal budget for each section. Costing estimates reflect 2017 dollars and the Consultant's experience with similar building types and knowledge of existing pricing in today's construction market. Additionally, cost data for the Canadian construction industry was referenced as required to provide accurate estimates, based on Hanscomb's "Yardsticks for Costing" (current edition).

2.0 ESTABLISHING PRIORITIES

Priorities for barrier removal and prevention are identified based on the Consultant's professional opinion and experience. Generally, priorities reflect a variety of criteria to ensure a cross-disability approach is applied to each barrier removal activity. This approach recognizes that there were different types of barriers identified at this location that affect different types of disabilities. Priorities are important to provide a baseline for strategically removing barriers in the most cost effective ways. Overall, recommendations for barrier removal at this location are based on the following "high, medium and low" priority rating scale:

Priority 1 (Short-Term): Items giving immediate concern for safety or a significant barrier that requires prompt attention. Generally relates to a building code issue as well as actions that have minor cost implications (e.g., temporary obstructions, maintenance issues).	implementation: 0 to 2 Years
Priority 2 (Medium-Term): Essential items required to provide an acceptable level of access for persons with disabilities, and to be completed within the short term (e.g., highles used items). Generally relates to actions that need to be implemented as soon as it is practical.	Time period for implementation: 3 to 6 Years

Priority 3 (Long-Term): Items of best practice (e.g., Guidelines & CSA) and/or to be implemented when relevant area/element of the building is renovated, maintained, or upgraded. Often refers to actions that require significant structural alterations and construction costs, which would only be possible to implement over a long-term works schedule.

Time period for implementation: 7 to 10 Years

Time period for

This priority rating scale is designed as a framework only, for assisting with the implementation decision-making process. Overall, this scale should not be viewed as a 'rigid' evaluation tool, recognizing many priorities are very subjective in nature — what may be a considered a high priority for removing barriers related to one type of disability may not be seen as a high priority for another type.





3.0 BUDGET SUMMARY

Preliminary budget estimates for this location, itemized for each Accessibility Audit Report Section, are summarized as follows:

Section	Cost			
A. Exterior Environments	\$35,250.00			
B. Interior Environments	\$283,750.00			
C. Building Systems, Controls & Communications	\$8,850.00			
D. Special Facilities, Spaces & Environments	\$69,750.00			
Total Cost (All Sections):	\$397,600.00			

Preliminary budget estimates for this location, according to priority levels for each Accessibility Audit Section, are summarized as follows:

Section	Priority 1	Priority 2	Priority 3
A. Exterior Environments	\$25,250.00	\$10,000.00	\$0.00
B. Interior Environments	\$45,500.00	\$38,250.00	\$200,000.00
C. Building Systems, Controls & Communications	\$8,850.00	\$0.00	\$0.00
D. Special Facilities, Spaces & Environments	\$14,750.00	\$0.00	\$55,000.00
Total Cost (By Priority):	\$94,350.00	\$48,250.00	\$255,000.00

4.0 Additional Comments

The following Barrier Removal Action Plan provides a detailed overview of accessibility issues to be addressed at this location, individual priorities and preliminary cost estimates for each building or site element reviewed during the audit.





FACILITY AUDIT SUMMARY



Date of Audit: Ju

July 2017

Name of Auditor(s):

Shane Holten

YK Community Arena

Facility Information

Name:	Yellowknife Community Arena				
Туре:	Arena				
Contact Person:	Dave Hurley				
Address:	6004 50th Avenue				
Date of Construction:	Unknown				
Number of Floor(s):	2				
Gross Floor Area (GFA) or Square Footage:	Unknown				
General Layout & Configuration:	Ice Rink, Enclosed Viewing Area, Concession Stand, Change Rooms and Public Washrooms.				



Accessibility Information

Estimated # of Total Parking Spaces:	30 (spaces are not clearly marked - total # to be validated)
Number of Accessible Parking Spaces:	2 (not clearly marked)
Total # of Entrance(s):	1
Total # of Accessible Entrance(s):	1
Number of Public Entrance(s):	1
Number of Staff Entrance(s):	1 (same as public)





SITE MAPPING + FLOOR PLANS

1. Exterior Mapping: YK Community Arena

2. Floor Plans: YK Community Arena









Building Exit

Stair or Step(s)

Pedestrian Route


Parking Lot

Accessible Entrance or Exit with Power Door Operator (PDO)

Non-Accessible Entrance or Exit

Accessible Parking Spaces

R Reception





Accessible Seating Spaces































City of Yellowknife

Title:

Legend

Prepared by:



Project Name:

Accessibility Audit

Project #:

CoYK-010517

Date:

Sheet:

L-1





Facility:

Yellowknife Community Arena

Address:

6004 Franklin Ave, Yellowknife, NT X1A 2L3

Title:

Site Plan

Ref North N.T.S



Prepared by:



Project Name:

Accessibility Audit

Project #:

CoYK-010517

Date:

09-28-2017

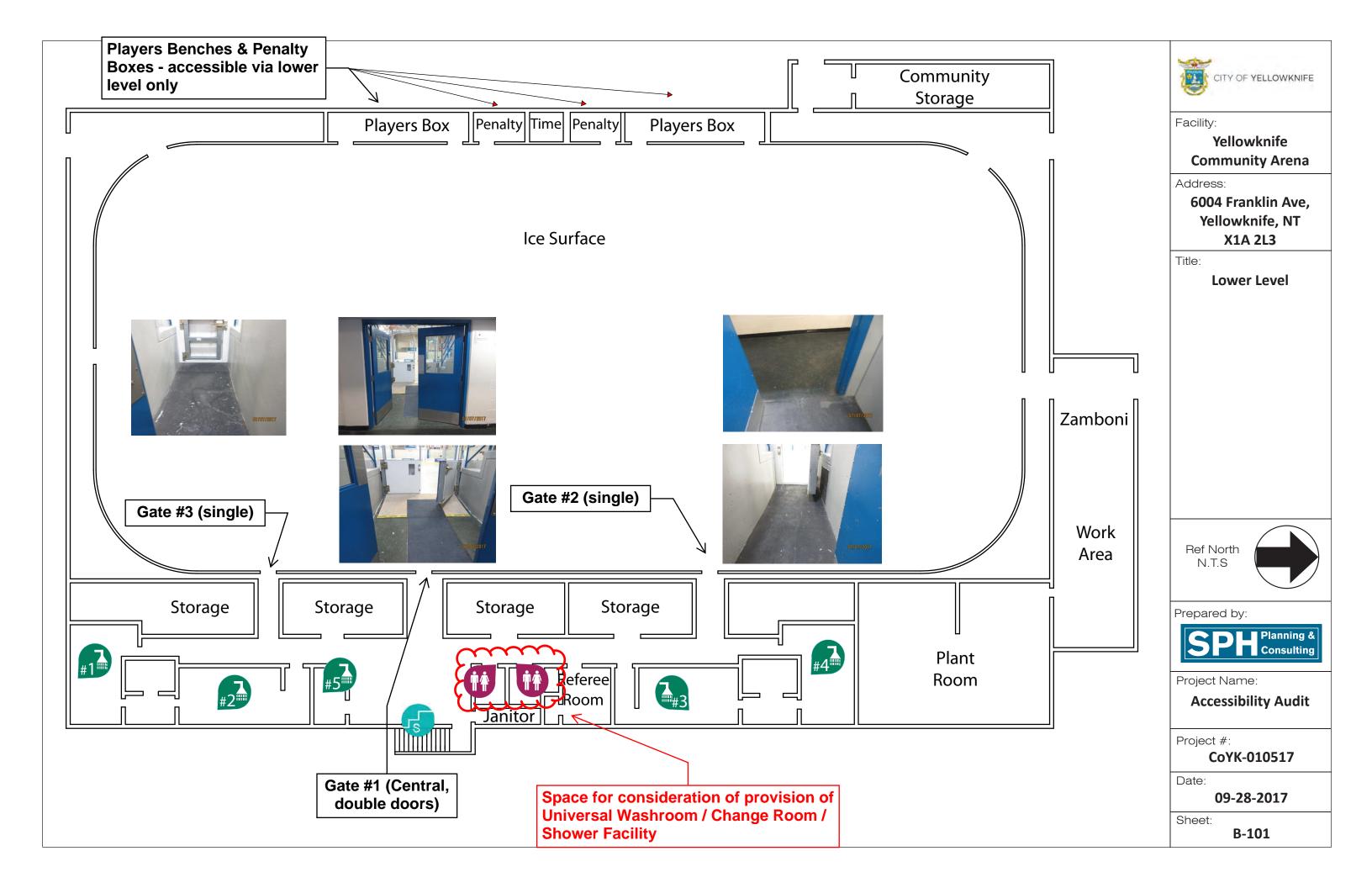
Sheet:

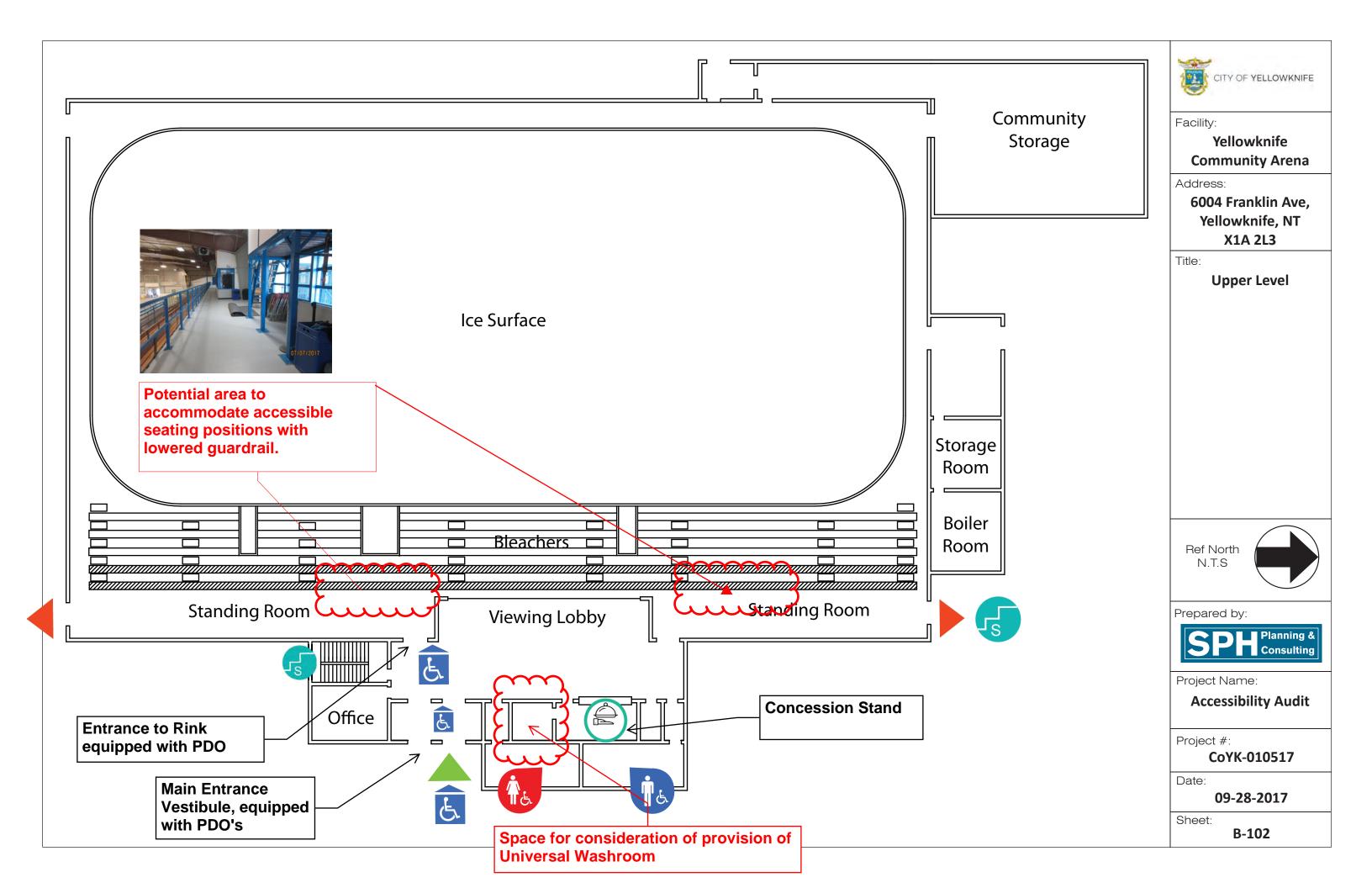
No accessible parking spaces were

identified through signage or

pavement markings.

A-101







BARRIER REMOVAL ACTION PLAN

Section A: Exterior Environments

Section B: Interior Environments

Section C: Building Systems, Controls & Communications

Section D: Special Facilities, Spaces & Environments





SECTION A: EXTERIOR ENVIRONMENTS





A.1.0 GENERAL COMMENTS

Exterior Environments:

Key elements reviewed in this section include: site and building identification and information signage; parking; exterior pedestrian circulation routes; and street furniture / public amenities.

The following summary observations were made at the time of the audit:

- (a) At time of audit, one exterior entrance driveway was under construction and was not reviewed (e.g., adjacent to Curling Club but provides access to both facilities).
- (b) No accessible parking spaces identified through pavement markings, however, post-mounted signage identifies two accessible spaces that appear to be available for this facility (north east side).
- (c) There are no separated, clearly marked accessible pedestrian routes between site boundaries and main entrance, including no linkages between adjacent facilities. Pedestrians must travel across drive aisles and large parking areas.
- (d) Informational and directional signage is typically not provided to guide users to main entrance at key locations (e.g., when approaching from site boundaries and/or adjacent facilities).
- (e) Generally, no provision of accessible seating or rest areas was identified throughout exterior.









SECTION A: EXTERIOR ENVIRONMENTS

		Accessibility Issue	Photo Ref.	Recommendation(s)	Location(s)	Cost per Unit	# of Units	Additional Comment	Budget Allowance (\$)		
Ref#									P1 Short-Term	P2 Medium-Term	P3 Long-Term
Α	A.2.0 SITE & BUILDING SIGNAGE										
Genera Comme	Building identification signage is prominent, mounted on front façade of this facility. No building address signage was identified.										
		One entrance driveway was under si	gnificant	renovation at time of audit (adjacent to Curling Rink).							
A.2.1		Signage: Building identification signage provision appears to be suitable but is dated and difficult to identify facility when approaching from parking lot and main entrance drive aisle. Text is dark black colour, which contrasts well with white background. Address identification signage is not provided.		Based on existing condition of facility, upgrade is not considered a high priority or immediate need unless exterior renovations are undertaken. When upgrading exterior in future, provide new site identification signage, that is clearly visible and prominent, viewable when approaching from main entrance driveway and with full accessibility features integrated.	Approach to main entrance, from parking lot.	NA	Varies	Facility Management Review			
A.2.2		Informational / Directional Signage: No directional signage is provided to identify location of entrance, when arriving and parking. Facility identification signage is generally prominent, depending on approach into site.	A4, A6	Install identification/directional signage to guide users to location of accessible entrance from accessible parking area, as well as to identify main entrance from all parking areas. A preliminary cash allowance for exterior directional signage is provided. Provision and design to be validated by City based on level of use and/or to be coordinated if other exterior renovations are planned.	Approach to main entrance, from parking lot.	\$5,000.00	1	Maintenance Required		\$5,000.00	





		Photo			Cost per		Additional	Bud	get Allowance	(\$)
Ref#	Accessibility Issue	Ref.	Recommendation(s)	Location(s)	Unit	# of Units	Comment	P1 Short-Term	P2 Medium-Term	P3 Long-Term
A.2.3	Lighting: Daytime lighting conditions were reviewed only. Generally, lighting fixtures appear to be provided as part of exterior façade and / or canopy.		Validate illumination of exterior signage during night- time conditions. To be conducted by Facility Manager. Coordinate with Action C.2.1.	Throughout exterior.	Allow \$250.00 for external review	C.2.1.	Facility Management Review	\$250.00		
							Cost Summary	\$250.00	\$5,000.00	\$0.00
							Total Cost A.2.0		\$5,250.00	





		Photo			Cost per		Additional	Budget Allowance (\$)			
Ref#	Accessibility Issue	Ref.	Recommendation(s)	Location(s)	Unit	# of Units Comment		P1 Short-Term	P2 Medium-Term	P3 Long-Term	
A.3.0 F	PUBLIC TRANSPORTATIO	n - T r	ANSIT STOPS & SHELTERS								
A.3.1	Not applicable. Not part of the scope	of this proj	oject.								
						(Cost Summary	\$0.00	\$0.00	\$0.00	
							Total Cost A.3.0		\$0.00		





		Photo			Cost per		Additional	Bud	get Allowance	(\$)
Ref#	Accessibility Issue	Ref.	Recommendation(s)	Location(s)	Unit	# of Units	Comment	P1 Short-Term	P2 Medium-Term	P3 Long-Term
A.4.0	PARKING & PASSENGER	Load	ING ZONES							
General Comments			the main entrance to this facility. Additional parking ap area for any specific facility. No parking spaces are ide				nce from the west	side, however,	it is not clearly	marked.
A.4.1	Provision & Design: No regular parking spaces were marked (e.g., pavement line markings), therefore, a space count could not be conducted. It is estimated that 20 to 30 spaces could potentially be available. Two (2) accessible parking spaces were identified with post-mounted signage, however, they are located a considerable distance from main entrance. Adjacent pavement is also in disrepair. Note: A passenger loading zone could potentially be integrated as part of redesign in future, adjacent to main entrance. However, it appears drive aisles adjacent to main entrance may be dedicated for Fire Access and limited for visitor parking.		Facility Management to confirm formal count of parking space provisions. Existing asphalt appears to be in poor condition in some areas. Reconfigure existing parking lot (e.g., area closest to main entrance if parking is permitted), to incorporate suitable access aisles and dimensions, and to provide at least three (3) accessible spaces (minimum), with shared access aisles in between spaces. New accessible parking spaces to be provided as close to main accessible entrance as possible. Provision to be validated based on confirmed total number of regular spaces. Provide all required signage and pavement markings. Link new access aisles to a clearly marked, safe, and continuous accessible route (5% running slope maximum) with level transitions as required, leading to main entrance. Ensure design allows users to travel off of drive aisles and in front of parking spaces and not behind them, for safety.		\$5,000.00 Cash Allowance	Varies	Detailed Study Required		\$5,000.00	





		Photo			Cost per		Additional	Bud	get Allowance	e (\$)
Ref#	Accessibility Issue	Ref.	Recommendation(s)	Location(s)	Unit	# of Units	Comment	P1 Short-Term	P2 Medium-Term	P3 Long-Term
A.4.2	Post-mounted signage for accessible parking spaces appears to be suitable, however, one existing sign appears to be damaged and/or obstructed. Review if newer signage is required for existing by-laws and/or best practice.		If required, upgrade post-mounted signage and coordinate with full accessible parking space upgrades. Refer to previous Cash Allowance.							
						,	Cost Summary	\$0.00	\$5,000.00	\$0.00
							Total Cost A.4.0		\$5,000.00	





		Photo			Cost per		Additional	Bud	lget Allowance	: (\$)
Ref #	Accessibility Issue	Ref.	Recommendation(s)	Location(s)	Unit	# of Units	Comment	P1 Short-Term	P2 Medium-Term	P3 Long-Term
Α.	5.0 Exterior Pedestr	IIAN ROU	TES							
General Commer	nts Generally, there are no exter		outes and/or provision is very limited at this location, rec rking area and from site perimetre off of Franklin Avenu		ppears that the	majority of use	ers would arrive at	this location b	y vehicle. No se	eparated
A.5.1	General Provision: No clearly separated public side route is provided from Franklin A linked to potential accessible par spaces (west side) and leading the entrance which is accessible. Note separated pedestrian route is presented provided in the presented pedestrian route is presented to accessible entrance for users unfamiliar with facility (e.g., with directional signage to identify accessible entrance). Note: Original design or exterior parking areas and/or landscapin not appear to integrate any accested.	walk / A5, A1 A5, A1 we., king o main wided ading no	Coordinate re-design and provision of clearly separated/marked public accessible route (e.g., public sidewalk) from site perimeter with future extensive renovations. Exterior and related landscape upgrades requires detailed design and review. Refer to reporting related to Ruth Inch Memorial Pool to coordinate preliminary design and related costs. Detailed review and design is required to identify provision of a new public sidewalks (e.g., concrete). Curb ramps and tactile walking surface indicators etc., may also be required. No cash allowance is identified at this time for upgrades. An optional cash allowance for preliminary design is provided.	Parking lot (west side).	\$5,000.00 To be determined (full upgrade)	Varies	Detailed Study Required	\$5,000.00		
A.5.2	General Provision: A sloped route is provided to ma entrance, with running slope exc 5% in some areas (e.g., (adjacet wall on north side of walkway). Sis generally in good condition, w some minor disrepair identified (heaving and settlement of concrand/or cracking/settlement of as Transition from separated acces pedestrian route and drive aisle marked with TWSI.	eeding A12 at to urface th e.g., ete ohalt).	Patch, repair and replace sections of concrete surfaces and/or consider full replacement of pedestrian route, clearly separated from adjacent drive aisle with curbing, with running slope at 5% or less. Provide TWSI at curb ramp and/or transition area where required. Coordinate upgrades and Costing with A.4.1 and A.5.1.	Parking lot (west side).	\$15,000.00 Cash Allowance	Varies (concrete surfaces & curbing)	Facility Management Review	\$15,000.00		





		Photo			Cost per		Additional	Bud	get Allowance	: (\$)
Ref#	Accessibility Issue	Ref.	Recommendation(s)	Location(s)	Unit	# of Units	Comment	P1 Short-Term	P2 Medium-Term	P3 Long-Term
A.5.3	General Provision: Surface is generally in good condition, with some minor disrepair identified (e.g., heaving and settlement of concrete surfaces). However, cross-slope of surface exceeds 2% in some areas (e.g., 7% or more) which is noncompliant.	A9, A10, A11, A12, A13	Short Term: Replace sections of concrete surfaces and/or consider full replacement of pedestrian route, to provide surface with 2% cross-slope and 5% running slope maximum. Coordinate Costing with A.5.2. Consider providing a linked, accessible route between Arena and Curling Club and/or for use as a connection to site boundary (Franklin Ave.). Coordinate with other upgrades, Refer to A.4.1, A.5.1 & A.5.4, based on feasibility study.	Main entrance (west side).	NA	NA	Facility Management Review			
A.5.4	Curb Ramp: None provided at high transition. No direct & linked accessible pedestrian route is provided between Arena and Curling Club facilities.	A6	Provision of one accessible curb ramp (with TWSI). Coordinate re-design and provision of clearly separated/marked public accessible routes between facilities. Coordinate upgrades and Costing with A.5.1, based on feasibility study Detailed review and design is required to identify provision of a new public sidewalks (e.g., concrete). Curb ramps and tactile walking surface indicators etc., may also be required.	Parking lot (west side, adj. to main entrance).	NA	NA	Detailed Study Required			
							Cost Summary	\$20,000.00	\$0.00	\$0.00
							Total Cost A.5.0	,	\$20,000.00	





		Photo			Cost per		Additional	Bud	get Allowance	(\$)
Ref #	Accessibility Issue	Ref.	Recommendation(s)	Location(s)	Unit	# of Units	Comment	P1 Short-Term	P2 Medium-Term	P3 Long-Term
A.6.0	RAMPS									
A.6.1	Not applicable. No exterior ramps as	e provided	d at this location.							
							Cost Summary	\$0.00	\$0.00	\$0.00
							Total Cost A.6.0		\$0.00	

eneral omments	Exterior stairs / steps associated with	h exits (v	west and north sides) are generally a dated design (e.g	., wooden construct	ion), and are	not part of a	n accessible route (e	.g., exits from	lower Rink area	as).
7.1	Exit Stairs: Generally, wooden stair system design is outdated and non-compliant for current requirements, including oversized wooden handrails. Multiple transitions at this exit door, with no level access for users of mobility aids.	A15, A16	Detailed review and design is required. No cash allowance is identified. An alternate exit (south side) provides level access and may be suitable to address accessible exiting requirements based on existing occupancy. Potential upgrades may include: 1. Provide level access at exit door (e.g., build up existing grade for one level landing above stair). 2. Provide new stair system, with fully compliant features (e.g., handrails, treads/risers, colour contrasted nosings etc. Detailed design & review is required. 2. Install TWSI's at top landing of exit stair system. Refer to Section C.5.0 for additional review of exiting and evacuation requirements.	Exit Stairs (north side). Refer to Site Plan Mapping.	NA	NA	Detailed Study Required			
							Cost Summary	\$0.00	\$0.00	\$0.00





		Photo			Cost per		Additional	Bud	get Allowance	e (\$)
Ref#	Accessibility Issue	Ref.	Recommendation(s)	Location(s)	Unit	# of Units	Comment	P1 Short-Term	P2 Medium-Term	P3 Long-Term
А	A.8.0 EXTERIOR AMENITIES &	STRE	ET FURNITURE							
A.8.1	Seating & Rest Areas: No accessible seating and rest areas were identified.	A4, A6, A7, A8, A10		Throughout exterior and parking lot.	\$2,500.00	2	Facility Management Review	\$5,000.00		
A.8.2	Amenities & Street Furniture: Generally, none provided and/or identified. Garbage receptacle is accessible.	A8	No upgrades required at this time. To be addressed as part of exterior upgrades over time, including if new pedestrian routes are implemented to provide access between site boundary and main entrance.	Throughout exterior and parking lot.	NA	Varies	Facility Management Review			
							Cost Summary	\$5,000.00	\$0.00	\$0.00
							Total Cost A.8.0		\$5,000.00	











Approach to main entrance, from west side.

Parking spaces are not clearly marked (e.g.,
pavement line markings), including accessible
parking. No separated or marked accessible
pedestrian route is provided from site boundary,
leading to main entrance.



View of facility identification signage. Generally, no directional signage is provided throughout site to guide users to main entrance. Transition from separated accessible pedestrian route and drive aisle (asphalt surface) s not marked with TWSI.



Approach to main entrance, from west side.

Parking spaces are not clearly marked (e.g., pavement line markings), including accessible parking.



No parking spaces are marked (south side of site). No separated pedestrian routes are provided from site boundary.



Approach to main entrance, from west side.

Accessible parking spaces are marked with postmounted signage only, which is damaged / obstructed. No separated or marked accessible route is provided (e.g., directional signage), leading to main entrance.



View of facility identification signage and main entrance to Arena. A high transition was identified at one side, with no curb ramp and no direct and linked accessible route that could lead to adjacent Curling Club.







Α7

Approach to main entrance (west side).



A10

Approach to main entrance (looking towards south side of site). Some heaving / settlement between concrete sections observed. Excessive cross-slope in some areas, exceeding 2%.



Approach to main entrance (west side). Some heaving / settlement between concrete sections observed. No seating/rest areas identified, with limited to no amenities / street furniture. One accessible waste receptacle identified adjacent to main entrance.



Concrete surface, adjacent to main entrance: Excessive running-slope at 7.8% (adjacent to wall on north side of walkway).



Approach to main entrance (west side). Some heaving / settlement between concrete sections observed.



Concrete surface, adjacent to main entrance: Excessive running-slope at 7.8% (adjacent to wall on north side of walkway).







Concrete surface, adjacent to main entrance:
Excessive cross-slope at 7.2%.



View of stair system, from exit door (north side).
Wooden stair generally does not meet current requirements including oversized wooden handrails. Level access is not provided at exit door (multiple level changes when exiting.



View from south side and adjacent to Curling
Club: No separated pedestrian routes are
provided from site boundaries and adjacent to
drive aisles leading to parking lots.



View of stair system, from exit door (north side). General view of exterior conditions adjacent to exit as well as entrances to storage facilities.

A15









B.1.0 GENERAL COMMENTS

Interior Environments:

Due to the overall conditions of this facility, with limited or no accessibility features provided, the recommended short term focus for upgrades is to provide accessibility for spectators/visitor's at Upper Level (e.g., viewing, seating, circulation) in at least one area of both the enclosed and open areas of the Ice Rink, including in close proximity to public washrooms.

The following summary observations were made at the time of the audit:

- (a) Main entrance door clearances and power door operating controls (e.g., type/size and mounting locations) are non-compliant and an important consideration for key upgrades.
- (b) No elevator access provided to Lower Level.
- (c) Existing accessible washrooms on Upper Level are not accessible in terms of meeting current requirements / expectations, including accessible stall floor space and typical washroom amenities, including lavatories.
- (d) Change Room Washrooms: For issues related to washroom facilities in Change Rooms, refer to Section D of this report. With no elevator access to lower level, these washrooms were not originally designed with accessibility in mind, and detailed design and upgrades are required.
- (e) Generally, detailed design and review is required to validate options for the provision of upgrades related to elevator and washroom accessibility. Provision of one (1) universal washroom on upper level is a key consideration, instead of renovating multiple washrooms.
- (f) Overall, additional strategies to accommodate users with varying types of disabilities will need to be considered by the City, including consideration for addressing needs at an alternate location and / or longer term planning for the provision of a new facility if required.







		Photo			Cost per		Additional	Bud	lget Allowance	: (\$)
Ref#	Accessibility Issue	Ref.	Recommendation(s)	Location(s)	Unit	# of Units	Comment	P1 Short-Term	P2 Medium-Term	P3 Long-Term
B.2.	Building Entrances									
General Comments	One door leaf of a double-door entra interior sides of the entrance vestibu		illding is accessible, with level access and a power do	oor operator for us	ers of mobility a	aids. Two (2) s	ets of double door	s are provided	, on both the ex	erior and
B.2.1	vestibule doors (double door	B4, B6, B7, B8	Upgrade double door system to a single door leaf (both exterior & interior vestibule doors) in order to provide 860 mm clear width (minimum) and with a suitable vision panel. Provide power door operator (PDO). Consider option of both doors opening at same time when PDO controls are activated. Provide suitably mounted, larger size PDO control push pads (circular, 150 mm diametre minimum) or vertical, extended type of control, with ISA decal and "push to open" clearly marked. Provide ISA decal on accessible swing door (both sides). Notes: Upgrade is recommended due to the existing conditions of doors and since there is an expected high level of use. Consideration for removing double doors is made recognizing that a single door leaf can address compliance requirements, since existing door glazing is also not accessible on double doors.	Main entrance. (exterior & interior vestibule doors)	\$10,000.00 ea. Cash Allowance (1 door with PDO / widening & replacing existing).	2	Cash Allowance Recommended	\$20,000.00		





		Photo			Cost per		Additional	Buc	lget Allowance	e (\$)
Ref #	Accessibility Issue	Ref.	Recommendation(s)	Location(s)	Unit	# of Units	Comment	P1 Short-Term	P2 Medium-Term	P3 Long-Term
B.2.2	Main entrance: Security Access System (exterior side) Proximity card / key fob reader is mounted at 1220 centre, therefore, lower end is accessible. However, mounting location on door jamb is difficult to identify, approach and use. Main entrance: Interior vestibule	B2, B3	Relocate proximity card reader, adjacent to PDO control. Sync proximity card reader to activate PDO as required for staff with disabilities. Coordinate with and refer to Cash Allowance B.2.1. No upgrade is required at this time.	Main entrance (exterior door). Main entrance vestibule.	NA NA	NA NA	Facility Management Review Cash Allowance Recommended			
	Suitable clear floor space of 1690 mm is provided between two (2) doors in series, when interior vestibule door is open at 90 degrees.		Note: Total depth of vestibule is 2560 mm by total width of 5670 mm.	vestibule.			necommended			
							Cost Summary	\$20,000.00	\$0.00	\$0.00
							Total Cost B.2.0		\$20,000.00	





		Photo			Cost per		Additional	Bud	lget Allowance	: (\$)
Ref#	Accessibility Issue	Ref.	Recommendation(s)	Location(s)	Unit	# of Units	Comment	P1 Short-Term	P2 Medium-Term	P3 Long-Term
В	.3.0 MAIN RECEPTION ARE	as & Lo	OBBIES							
B.3.1		B8, B11, B12, B13	Refer to B.4.3. Ensure flooring conditions are routinely monitored and maintained (e.g., matting provided and inspected) in order to prevent any potential slipping and tripping hazards. Ensure flooring surface is not highly polished and that a matte finish is maintained.	Upper Level, Main entrance lobby.	NA	NA	Maintenance Required			
B.3.2	Display Boards, Awareness & Alternate Formats: Some lowered sections of bulletin boards are mounted too high, above 1100 mm and most information is not legible for users of wheeled mobility aids due to mounting height. Some information and/or postings are mounted too high for users of mobility aids.	B10	Provide key information at accessible height. Ensure posted information addresses accessibility issues for communications / print documentation etc. Provide all priority information and/or brochures to be displayed at accessible height and lower eye / reach level. Ensure staff at this location are provided with disability awareness / sensitivity training as part of City's broader and ongoing staff training initiatives. No Cash Allowance for training of key Staff at this location is provided at this time.	Upper Level, Main entrance lobby.	NA	1 (Ongoing Training Modules)	Staff Training / Awareness			
			If required, City should consider providing information re: accessibility conditions online, to assist users with understanding conditions, including areas where full access may not be available (e.g., lower level / basement). Provide future accommodations as required and based on request.	Website.	Internal	Coordinate with Ongoing website upgrades.	Policy / Practice / Procedure Review			
							Cost Summary	\$0.00	\$0.00	\$0.00
							Total Cost B.3.0		\$0.00	





		Photo			Cost per	# of Unito	Additional	Buo	lget Allowance	: (\$)				
Ref#	Accessibility Issue	Ref.	Recommendation(s)	Location(s)	Unit	# of Units	Comment	P1 Short-Term	P2 Medium-Term	P3 Long-Term				
B. General Commer	эт э													
B.4.1	Clear Width:	B11, B12, B13, B14	Ongoing Monitoring: Remove temporarily stored items on regular basis to prevent obstructions, especially for users of mobility aids.	Upper Level: Entrance Lobby; Concession stand / bar; Enclosed Viewing Area.	NA	NA	Maintenance Required							
B.4.2	Furniture: No problems were identified. Furniture is flexible to provide suitable clearances. Some temporary storage of furniture & equipment was observed. Tables/Seating: Knee space is provided below at 710 mm high, with suitable clear width and top surface mounted at 745 mm high. Chairs are flexible / movable however, no arm rests are provided.	B14	Ensure staff are trained to provide accommodations immediately and based upon request. Furniture can be adjusted to increase clear width for circulation etc. As furniture is upgraded over time, provide accessible seating and table options. This includes seating with and without arm rests to allow for transfer from wheeled mobility aids.	Throughout interior, upper level.	NA	NA	Policy / Practice / Procedure Review							





		Photo	Recommendation(s)	Location(s)	Cost per		Additional	Budget Allowance (\$)			
Ref #	Accessibility Issue	Ref.		Location(s)	Unit	# of Units	Comment	P1 Short-Term	P2 Medium-Term	P3 Long-Term	
B.4.3	Floor Surfaces: Glare & potential slipping hazards - no major problems identified at time of audit. In some areas where vinyl flooring is used, some glare is reflected but it is not considered excessive. Generally, reflected glare is adjacent to window walls and entrance vestibule where there is extensive glazing.	B8, B11, B12, B13	Ensure flooring surfaces are not highly polished in order to prevent potential slipping hazards and problems with glare. Install a window blind for glazing at window wall adjacent to secondary entrance/exit (north side, adjacent to enclosed viewing area). Where matting is used, ensure edges are secured (e.g., double-sided adhesive tape, use of weighted mats and/or other measures). Ensure mats are well maintained in order to prevent tripping hazards for all users.	Throughout Upper Level, Entrance Lobby & Enclosed Viewing Area.	NA	NA	Maintenance Required				
							Cost Summary	\$0.00	\$0.00	\$0.00	
							Total Cost B.4.0	_	\$0.00		





		Photo			Cost per		Additional	Buc	lget Allowance	e (\$)
Ref#	Accessibility Issue	Ref.	Recommendation(s)	Location(s)	Unit	# of Units	Comment	P1 Short-Term	P2 Medium-Term	P3 Long-Term
B.5.0	Doors & Doorways									
General Comments	are addressed in Section D of this report	t. For a revie	or recognizing there is no elevator access to lower level of issues related to exit doors (Upper Level, north & accessibility features provided, the recommended should be accessibility features.	south sides), Refe	er to Section C	of this report.	·			,
	circulation) on upper floor level.	illinited of 110	accessionity realares provided, the recommended site	or term priority for	apgrades is to	provide doce	solomy for violeors	and specialor	o (e.g., viewing,	scamy,
B.5.1	Circulation doorways (typical): Clear door width, 810 mm minimum (or 860 mm min recommended). Clear width at 830 mm is suitable for existing condition. Panic push bar and D-pull hardware is provided. Clear width is reduced to less than 800 mm at panic push bar height (at 760 mm). Lower edge of glazing is too high. Power door operator is provided, however, push button controls are too small. Door is not marked with International Symbol of Accessibility decals (both sides). Caution signage is posted. Note: 850 mm (min) clear width meets National Building Code requirement. 860 mm (min) is recommended as best practice.		Provide larger size PDO control push pads (circular, 150 mm diametre minimum) or vertical, extended type of control, with ISA decal and "push to open" clearly marked for both sides of doorway. Provide ISA decal on accessible swing door (both sides). Install, lowered, accessible glazing, with bottom edge mounted at 900 mm maximum (both doors). These double doors are considered higher priority based on level of use and leading to Viewing Area in Rink where there is increased floor space for users of mobility aids. Also, there is a direct, shorter travel distance to these doors from main entrance vestibule. Optional: When upgrading door in future, provide clear width of 860 mm (minimum) for at least one door leaf of double doors, or provide a larger width single door only (if permitted for exiting and expected level of occupancy). Long Term Planning: Establish a "Door Upgrade Program" based on prioritization of doorways (e.g., clear width / hardware/ vision panels / power door operator provision).	Rink Entrance, off of main entrance lobby (south side).	\$4,500.00 Cash Allowance \$1,500.00 ea. (door glazing)	2 doors	Maintenance Required	\$2,500.00		





		Photo Pecommondation(s)			Cost per		Additional	Buc	lget Allowance	÷ (\$)
Ref#	Accessibility Issue	Ref.	Recommendation(s)	Location(s)	Unit	# of Units	Comment	P1 Short-Term	P2 Medium-Term	P3 Long-Term
B.5.2	Circulation doorways (typical): Clear door width, 810 mm minimum (or 860 mm min recommended). Clear width at 830 mm is suitable for existing condition. Panic push bar and D-pull hardware is provided. Clear width is reduced to less than 800 mm at panic push bar height (at 760 mm). Lower edge of glazing is too high (>900 mm). Note: 850 mm (min) clear width meets National Building Code requirement. 860 mm (min) is recommended as best practice.	B9	Provide power door operator. Provide large size PDO control push pads (circular, 150 mm diametre minimum) or vertical, extended type of control, with ISA decal and "push to open" clearly marked. Provide ISA decal on accessible swing door (both sides). Install, lowered, accessible glazing, with bottom edge mounted at 900 mm maximum (both doors). These double doors are considered lower priority based on level of use. Also, there is a longer travel distance to these doors from main entrance vestibule. Optional: When upgrading door in future, provide clear width of 860 mm (minimum) for at least one door leaf of double doors, or provide a larger width single door only (if permitted for exiting and expected level of occupancy).	Rink Entrance, off of main entrance lobby (north side).	\$3,500.00 (PDO) \$1,500.00 ea. (door glazing)	2 doors			\$6,000.00	
D.5.3	Entrance Door (Central Stair): Thumb-latch type of door hardware is not accessible, especially for users with limited manual dexterity. Lower edge of glazing is too high (>900 mm) but there is additional glazing as part of sidelights that enhances visibility to prevent any potential bumping hazards. Note: Clear door width is not an issue since door leads to stair landing only.	B15	No upgrade is recommended at this time. Install lever door hardware when condition requires upgrading in future. Install, lowered, accessible glazing, with bottom edge mounted at 900 mm maximum (both doors). This is not considered a high priority at this time.		\$750.00 Cash Allowance (lever door hardware) \$1,500.00 ea. (door glazing)				\$2,250.00	
<u>.</u>						(Cost Summary	\$2,500.00	\$8,250.00	\$0.00
							Total Cost B.5.0		\$10,750.00	





Pof#	1, 11, 11, 11, 11, 11, 11, 11, 11, 11,	Photo Booms define(a)		Cost per	# of Units	Additional	Budget Allowance (\$)			
Ref#	Accessibility Issue	Ref.	Recommendation(s)	Location(s)	Unit	# of Units	Comment	P1 Short-Term	P2 Medium-Term	P3 Long-Term
B.6.0	RAMPS									
General Comments	None provided at this location.									
						(Cost Summary	\$0.00	\$0.00	\$0.00
							Total Cost B.6.0		\$0.00	





		Photo	Photo Recommendation(s) Lo	Cost per		Additional	Buc	lget Allowance	: (\$)	
Ref #	Accessibility Issue	Ref.	Recommendation(s)	Location(s)	Unit	# of Units	Comment	P1 Short-Term	P2 Medium-Term	P3 Long-Term
B.7	.0 Stairs & Steps									
General Comment	s		be original design. This stair is also the main circulating system provided for Scorekeeper's Box are reviewed			er levels of the	Arena.			
B.7.1		B15, B16, B17, B18, B19	Provide new handrails at 860 to 920 mm high (e.g., including required extensions, with suitable returns to the wall or floor) on top and bottom landings. Ensure suitable grasping dimension 30 to 40 mm (max). Confirm all handrail requirements as part of detailed design.	Central Stairs, (off Entrance Lobby).	\$5,000.00 Cash Allowance	2	Cash Allowance Recommended	\$5,000.00		
B.7.2	Tread Dimensions: Tread risers are 180 mm high (typical, where sampled). Tread surface depth is 280 mm (typical). Both are suitable for existing condition.	B17, B18, B19	No upgrade is required. If stair system tread surfacing (e.g., rubber type) is upgraded in future, ensure risers are uniform height at 125 to 180 mm maximum. Upgrade is not considered high priority at this time, based on expected level of use and existing condition which appears suitable.	Central Stairs, (off Entrance Lobby).	NA	NA	Facility Management Review			
B.7.3	Tread Nosings: No colour contrasted nosings are provided.	B16, B17, B18, B19	Upgrade stair tread nosings, with colour contrasted, slip resistant nosings (50 mm depth minimum, extending full width of each tread).	Central Stairs, (off Entrance Lobby).	\$1,500.00 Cash Allowance \$30.00 per tread (+/-)	30 stair treads (+/-)	Maintenance Required	\$1,500.00		





		A ib.ilit la	Photo	Recommendation(s)	La cardianta)	Cost per		Additional	Budget Allowance (\$)			
Ref#		Accessibility Issue	Ref.		Location(s)	Unit	# of Units	Comment	P1 Short-Term	P2 Medium-Term	P3 Long-Term	
B.7.4	(TWSI):	Varning Surface Indicators vided at top landing.		Install TWSI's at top landing of central circulation stair. Based on level of use, upgrade is considered a higher priority.	Central Stairs, (off Entrance Lobby).	\$1,500.00 ea.	1		\$1,500.00			
								Cost Summary	\$8,000.00	\$0.00	\$0.00	
								Total Cost B.7.0		\$8,000.00		





SECTION B: INTERIOR ENVIRONMENTS

		ccessibility Issue Photo Recommendation(s)	Location(s)	Cost per	# of Units	Additional	Budget Allowance (\$)			
Ref#	Accessibility Issue	Ref.	Recommendation(s)	Location(s)	Unit	# of Units	Comment	P1 Short-Term	P2 Medium-Term	P3 Long-Term
B.8	0 Elevators, Lifts &	Escal	ATORS							
General Comments	s	•	vator upgrade may not be considered feasible or highe considered a higher priority recognizing level access is	, ,	ers of mobility a	iids (e.g., scoo	oters and power wh	neelchairs) as i	dentified in this	report.
B.8.1	Elevator Provision: Currently, no elevator access is provided between both floor levels.		Conduct feasibility study / analysis to determine feasibility of upgrades to all areas of this facility, including elevator provision. This would then determine options for other required accessibility upgrades (e.g., Rink access, washrooms and change rooms).	Throughout interior.	\$10,000.00 Cash Allowance (study)	NA	Detailed Study Required	\$10,000.00		
B.8.2	Elevator Provision: No elevator is provided at this location to access lower level (basement).		Consider installation of a full size elevator or alternatively, an accessible lift (if required due to structural or space constraints), to provide access to the lower floor and amenities. This can be coordinated if major capital renovations are being considered to make the facility fully accessible (e.g., through future expansion or additions etc.). Suitable space will have to be located for elevator. Short term: Provision of a stair chair lift or vertical platform lift may be a consideration for short term upgrade.	NA	\$200,000.00 Cash Allowance (minimum) Detailed study and design required	1	Major Capital Upgrade Consideration			\$200,000.00
		l					Cost Summary	\$10,000.00	\$0.00	\$200,000.00



\$210,000.00

Total Cost

B.8.0



		Photo			Cost per		Additional	Budget Allowance (\$)			
Ref#	Accessibility Issue	Ref.	Recommendation(s)	Location(s)	Unit	# of Units	Comment	P1 Short-Term	P2 Medium-Term	P3 Long-Term	
	.9.0 Washroom Facilities			211-11-						2	
Genera Comme			washrooms are provided. Washrooms are identified as se existing washrooms is generally non-compliant, with				entrances, wnich a	iso includes th	e international s	Symbol of	
			vel. Overall, additional space to provide a separate, ur l. Based on a review of Janitor's closet, space is too sn		•		•		close proximity	to existing	
			r Level but are not accessible (Refer to Photos B34 & Change Rooms, refer to Section D of this report.	B35). There is no	elevator acces	s provided to I	Lower Level. For is	sues related to	washroom faci	lities,	
B.9.1	Provision: Universal Washroom None provided. Note: Space may be available, as part of existing Concession Stand space. To be validated.	N/A	Provide one (1) universal washroom (single occupancy), with fully accessible amenities, through retrofit and acquisition of space from Concession Stand if feasible. Integrate a new entrance door, off of main corridor, with power door operator etc. Provide overhead and washroom identification signage with accessibility features integrated. Detailed review and design is required to address all accessibility requirements. Note: This upgrade is proposed in lieu of a full renovation to both existing Men's an Women's washrooms which appeared to have been recently upgraded.	Upper Level (adj. to existing washrooms). Refer to Mapping.	\$5,000.00 (Feasibility Study) \$30,000.00 (Upgrade Cash Allowance)	1	Detailed Study Required	\$5,000.00	\$30,000.00		
B.9.2	Provision: Universal Washroom Single-occupancy unisex washrooms are provided in lower level, where stair access only is provided.	B34, B35	Refer to Section D.6.0 for recommendations. Coordination with elevator feasibility study is required. Refer to B.8.1 and B.8.2.	Lower Level, Unisex washrooms.	NA	NA	Facility Management Review				





		Accessibility Issue Photo Recommendation(s)		Cost per Unit	# of Units	Additional	Budget Allowance (\$)			
Ref #	Accessibility Issue	Ref.	Recommendation(s)	Location(s)	Unit	# of Units	Comment	P1 Short-Term	P2 Medium-Term	P3 Long-Term
B.9.3	Entrances: Clear door width, 810 mm minimum (or 860 mm min recommended). Clear width is 830 mm, suitable for an existing condition. Entrance vestibules have two (2) doors. No power door operators are provided. Door mounted signage is not accessible and does not include tactile/braille features. Note: 850 mm (min) clear width meets National Building Code requirement. 860 mm (min) is recommended as best practice.	B20, B23, B25, B26, B27, B28	Optional: If space is not available and provision of universal washroom is not feasible, the following upgrades are recommended: (Apply costing identified in A.9.1) 1. Provide accessible washroom identification signage. 2. Provide power door operator (PDO) for each vestibule door (exterior/interior) with suitable controls and marked with International Symbol of Accessibility (ISA) decal. 3. Consider removal of interior vestibule doors if privacy issues are not impacted. Cash allowance includes PDO for both exterior and interior vestibule doors at this time.	Men's & Women's accessible washrooms, Upper Level (adj. to Concession Stand).	\$1,000.00 (identification signage) \$3,500.00 (power door operator)	4	Facility Management Review			
B.9.4	Entrances: Clear Width Clear width of 860 mm is recommended for accessible washrooms with high level of use.	B20, B23, B25, B26, B27, B28	Upgrade to entrance doors to increase clear width to 860 mm (min) is preferred, however, clearance space may not be available. Based on original design of vestibule, providing increased clear door width may not be possible and/or require additional structural design considerations.	Men's & Women's accessible washrooms, Upper Level (adj. to Concession Stand).	\$5,000.00 Cash Allowance (door widening)	4	Facility Management Review			





	ef# Accessibility Issue	Photo			Cost per		Additional	Budget Allowance (\$)				
Ref#	Accessibility Issue	Ref.	Recommendation(s)	Location(s)	Unit	# of Units	Comment	P1 Short-Term	P2 Medium-Term	P3 Long-Term		
B.9.5	Provision: Accessible Washrooms: Stalls, Lavatories & Amenities Generally, existing accessible Men's & Women's washrooms are noncompliant, due to limited interior floor space, including accessible stalls. Clear turning space of 1500 mm diametre (minimum) is not provided. Stall doors are not self closing, with limited clear width. Coat hooks are mounted too high (sampled in Men's). Toilet paper dispensers are mounted too high and too far from front edge of toilet for reach. No accessible lavatories or related amenities were identified with suitable clear knee space provided below. Note: Existing accessible stall partitioning could potentially be extended across the full width of the washroom, with removal of one existing lavatory. Detailed review is required.	B25 to B32	Optional: If space is not available and provision of universal washroom is not feasible, the following upgrades are recommended: (Apply costing identified in A.9.1) 1. Expansion of accessible stall entrance clear width (e.g., and provision of required hardware) and interior floor space, to provide clear turning space of 1500 mm diametre (minimum) inside. 2. Provide L-shaped grab bar at side of toilet and coordinate mounting of toilet paper dispenser as required. 3. Ensure 900 mm width (minimum) transfer space at side of toilet, with flush control on transfer side (automatic flush preferred). 4. If space permits, consideration of provision of accessible lavatory in accessible stall. Alternatively, provide at least one accessible lavatory in each washroom with lever faucet control (or automatic preferred), suitable clear knee space and pipe protection below etc. Provide accessible amenities as required (e.g., soap dispensers, lowered mirror, hand dryers, baby change tables). Detailed review and design is required to address all accessibility requirements.	Men's & Women's accessible washrooms, Upper Level (adj. to Concession Stand).	Refer to B.9.1	Varies	Facility Management Review					
							Cost Summary	\$5,000.00	\$30,000.00	\$0.00		
							Total Cost B.9.0		\$35,000.00			











B1

Exterior approach to main accessible entrance: Wall-mounted power door operator controls are too small and difficult to identify.



B4

Main accessible entrance vestibule: Interior power door operator control is mounted on door jamb. Control is too small and difficult to identify and use.



B2

Main accessible entrance: Entrance is not marked with the International Symbol of Accessibility (ISA) decal. Clear door width is noncompliant (too narrow). Proximity card reader is mounted on door jamb, which is difficult to approach & use.



B5

Main accessible entrance vestibule: View of interior vestibule clear floor space between 2 sets of doors in series, which is suitable.



В3

Main accessible entrance: Entrance is not marked with the International Symbol of Accessibility (ISA) decal. Clear door width is noncompliant (too narrow). Proximity card reader is mounted on door jamb, which is difficult to approach & use.



В6

Main accessible entrance vestibule: Interior power door operator control is mounted away from door it activates, but controls are too small and difficult to identify and use.







Main accessible entrance vestibule: Interior door is not marked with the International Symbol of Accessibility (ISA) decal. Clear door width is non-compliant (too narrow).



View of main entrance and vestibule from interior side: Accessible door and power door operator control is not marked with ISA decal.



Entrance to seating stands and Ice Rink (north side): No power door operator is provided. Lower edge of glazing is too high.



Entrance to Viewing Stands and Ice Rink (Upper Level): PDO control is too small and difficult to identify. Lower edge of glazing is too high.

Accessible Door is not marked with the International Symbol of Accessibility (ISA) decal.

Some displays are mounted too high.



Enclosed Viewing Area and Entrance Lobby (looking north): Generally, area is well maintained for circulation. Some glare is reflected from flooring surfaces, adjacent to window wall.



Enclosed Viewing Area and Concession Stand (looking south): No accessible or lowered counter is provided at Concession window.







Enclosed Viewing Area and Entrance Lobby (looking south): Ample clear floor space for circulation is provided. Strong colour contrast is provided on surfaces of support column.



B16 Central Stair: No colour contrasted nosings provided. Handrail grasping dimension is too large. No handrail extensions are provided at top landing.




4 Enclosed Viewing Area: Typical seating & tables are flexible to provide accessibility accommodations. Lower edge of glazing at Viewing Area is suitable.



Central Stair: No colour contrasted nosings provided. Handrail grasping dimension is too large. No handrail extensions are provided at intermediate landing.



Entrance to Central Stair: Thumb-latch door hardware is not accessible. Lower edge of glazing is too high but there is additional glazing as part of sidelights that enhances visibility to prevent any potential bumping hazards.



Central Stair: No colour contrasted nosings provided. Handrail grasping dimension is too large. No handrail extensions are provided at intermediate landing.


B18







B19 Central Stair: Handrail grasping dimension is too large. No handrail extensions are provided at bottom landing.



Women's Accessible Washroom (Upper Level):
No accessible lavatory is provided with knee space clearance below. Amenities are typically mounted too high (hand dryer & baby change tables).



Women's Accessible Washroom (Upper Level):
Entrance doors have limited clear width but
suitable for an existing condition. Door mounted
signage is not accessible. No power door
operators are provided.



Women's Accessible Washroom (Upper Level):
Entrance doors have limited clear width but typically suitable for an existing condition.



Women's Accessible Washroom (Upper Level):
View of interior floor space for circulation adjacent
to entrance and regular stalls.



Women's Accessible Washroom (Upper Level): Stall floor space is limited. Flush control is not on transfer side of toilet. Stall doors are not self closing. No L-shaped grab bar is provided at side of toilet. Toilet paper dispenser mounted too far and too high.



B22





Men's Accessible Washroom (Upper Level): Door mounted signage is not accessible. No power door operators are provided.



Men's Accessible Washroom (Upper Level):
Entrance doors have limited clear width but
typically suitable for an existing condition. Door
mounted signage is not accessible. No power
door operators are provided.



Men's Accessible Washroom (Upper Level): Entrance doors have limited clear width but typically suitable for an existing condition.

B27



B28

Men's Accessible Washroom (Upper Level):
Entrance doors have limited clear width but
typically suitable for an existing condition. No
power door operator is provided.



Men's Accessible Washroom (Upper Level): View of interior floor space for circulation. No accessible lavatory is provided with knee space clearance below. Amenities are typically mounted too high (hand dryer & baby change tables).



Men's Accessible Washroom (Upper Level): Stall doors are not self closing. Coat hook is mounted too high.







Men's Accessible Washroom (Upper Level): Stall floor space is limited. Flush control is mounted on transfer side of toilet. Stall doors are not self closing. No L-shaped grab bar is provided at side of toilet. Toilet paper dispenser mounted too far and too high.



Unisex washroom, Lower Level: No accessibility features identified. Interior floor space is too small for accessible design.



Men's Accessible Washroom (Upper Level): No accessible lavatory is provided with knee space clearance below.



Unisex washroom, Lower Level: No accessibility features identified. Interior floor space is too small for accessible design.



Janitor's Closet (Upper Level): Space is too small to accommodate a universal washroom.

B33





SECTION C: Building Systems, Controls & Communications





C.1.0 GENERAL COMMENTS

Building Systems, Controls and Communications:

Key elements reviewed in this section include: Exterior and interior lighting, interior signage & wayfinding, emergency systems and public amenities.

The following summary observations were made at the time of the audit:

- (a) Typically, interior lighting is centrally controlled and no major problems were identified.
- (b) Fire alarm pull controls are mounted too high. Fire safety plans are posted at entrance / exit doors. However, no accessibility information is typically identified.
- (c) Generally, interior signage and wayfinding system is dated, with limited and/or no accessible design features integrated. Based on size of this facility, a comprehensive signage / wayfinding program is not expected. Improvements are required related to identifying accessible doors (Upper Level).
- (d) No visual alarms for users with hearing loss were identified.
- (e) No accessible public amenities are typically provided at this location, with the exception of a limited number of vending machines, with inconsistent provision of accessibility features. Existing drinking fountains are not accessible.







		Photo			Cost per		Additional	Budget Allowance (\$)			
Ref #	Accessibility Issue	Ref.	Recommendation(s)	Location(s)	Unit	# of Units	Comment	P1 Short-Term	P2 Medium-Term	P3 Long-Term	
C.2.	0 Exterior Lighting										
C.2.1	Lighting Levels: Night time light levels were not reviewed as part of the scope of this project. To be validated by Facility Manager.		A formal review of exterior lighting conditions to be conducted by Facility Manager during night-time conditions.	Throughout exterior.	\$350.00 Cash Allowance (External Study)	1	Facility Management Review	\$350.00			
							Cost Summary	\$350.00	\$0.00	\$0.00	
							Total Cost C.2.0		\$350.00		





		Photo			Cost per		Additional	Bud	get Allowance	(\$)
Ref#	Accessibility Issue	Ref.	Recommendation(s)	Location(s)	Unit	# of Units	Comment	P1 Short-Term	P2 Medium-Term	P3 Long-Term
С	.3.0 INTERIOR LIGHTING									
C.3.1	General: Lighting levels appeared to be suitable where they were observable at time of audit. Some areas were not illuminated at time of audit but suitable fixtures and task lighting options appeared to be in place.		No upgrades identified. Interior lighting conditions to be validated by Facility Manager (if required).	Various locations, throughout interior.	NA	NA	Facility Management Review			
C.3.2	Lighting controls: Mounting height at 1200 mm MAX. Lighting appeared to be centrally controlled for key areas (e.g., lce Rink & Spectator Seating, Enclosed Viewing Areas). Some spaces, including Dressing Rooms have occupancy sensors. No light switches were measured at time of audit.		When interior areas are retrofitted in future and/or based on staff requests for accommodation (e.g., office areas), lower light switches between 900 - 1000 mm and upgrade to "rocker" style switches	locations, throughout interior. Staff Office / Concession Stand (Upper Level).	\$1,500.00	Varies	Facility Management Review			
							Cost Summary	\$0.00	\$0.00	\$0.00
							Total Cost C.3.0		\$0.00	





		Photo			Cost per		Additional	Bud	get Allowance	(\$)
Ref#	Accessibility Issue	Ref.	Recommendation(s)	Location(s)	Unit	# of Units	Comment	P1 Short-Term	P2 Medium-Term	P3 Long-Term
C.	4.0 Interior Signage & W	AYFIN	NDING							
C.4.1	Signage system: Generally dated, limited and/or no accessibility features provided. No accessible room identification signage was identified. Some room identification/directional signage is too small (e.g., for washrooms) and does not have accessibility features (e.g., required mounting locations, braille/tactile features). No overhead signage is provided for key amenities (e.g., Washrooms, Concessions Stand) and for key entrances into Rink for those unfamiliar with the facility. Some posted information signs are temporary and may cause visual clutter (e.g., entrance lobby). International Symbol of Accessibility identifies washrooms as accessible when they are not.	, ,	A preliminary cash allowance specific to implementation of accessible overhead & directional signage and room/space identification signage is recommended at this time. Conduct a detailed and coordinated signage & wayfinding study for all facilities, City-wide, based on accessibility audit findings for the portfolio as a whole. Implement interior signage upgrades according to requirements of current Accessibility Design Guidelines/standards & best practices. City should develop formalized Guidelines and strategies (e.g., use of pictograms, colour contrast, print size etc.). Detailed Study and Review is required prior to implementation to ensure consistency. Upgrades should be prioritized for higher use public areas and amenities (e.g., washrooms). Existing signage system can be upgraded over the long term, if areas of the facility are renovated (e.g., Lower Level). Based on size of facility, no cash allowance is recommended for a study/review related to this facility.	Various locations, Upper Level (priority): Washrooms; Concession Stand; Viewing Area; Management Office.	\$5,000.00	NA	Facility Management Review	\$5,000.00		
	ı	I	1				Cost Summary	\$5,000.00	\$0.00	\$0.00
							Total Cost C.4.0		\$5,000.00	





		Photo			Cost per		Additional	Bud	lget Allowance	(\$)
Ref #	Accessibility Issue	Ref.	Recommendation(s)	Location(s)	Unit	# of Units	Comment	P1 Short-Term	P2 Medium-Term	P3 Long-Term
C.5.	0 EMERGENCY SYSTEMS	- Fir	E & LIFE SAFETY ISSUES							
General Comments	,	s facility,	with fire pull stations provided at key locations.							
C.5.1		C4, C6, C11	Lower fire alarm pull station controls that are provided along accessible routes, as interior upgrades are implemented over time. Patch and repair previous mounting locations. No Cash Allowance is identified at this time.	Various locations, throughout interior. Upper Level, Ice Rink exits (north & south sides).	\$1,500.00 ea.	Varies	Facility Management Review			
C.5.2	Visual alarms: None provided for users who are Deaf.		Integrate and coordinate installation of visual alarm strobes to accommodate users who are deaf (assumed existing system can be adapted). Placement of visual alarms to be determined based on detailed review of current alarm system. To be validated by Facility Manager if existing system can be upgraded. No Cash Allowance is identified at this time. To be coordinated if upgrades implemented (e.g., prioritized and costed as part of new universal washroom if provided).	Throughout interior. Upper Level, Universal Washroom (Proposed)	NA	NA	Detailed Study Required			





		Photo			Cost per		Additional	Bud	get Allowance	e (\$)
Ref#	Accessibility Issue	Ref.	Recommendation(s)	Location(s)	Unit	# of Units	Comment	P1 Short-Term	P2 Medium-Term	P3 Long-Term
C.5.3	Evacuation procedures: None formally identified during audit for users with disabilities. Users of mobility aids generally have access to upper level only at this time. Fire & Life Safety: Posted plan is typically mounted too high at 1670 mm (sampled at exit door, north side). No information was identified, specifically referencing accessibility. Plans appear to be strategically posted. Lower level exits from Ice Rink are typically not provided on an accessible route (e.g., stair access only is provided between upper and lower levels).	C7	City and Facility Manager to validate formal emergency evacuation policies, procedures and practices at this location, including means of egress for users of mobility aids and people with varying disabilities. Direct access to grade level is potentially provided from upper level only, through main and secondary exits. Provide Staff Training and Awareness as required, over both the short and long terms. Note: Coordinate training with development of internal policies and related procedures. Coordinate and Consult with City Fire Department / personnel.	Throughout interior. Exit Doors, Ice Rink (north & south sides). Main entrance/exit (east side).	NA	NA	Policy / Practice / Procedure Review			
C.5.4	Automated external defibrillator (AED) cabinet: Some safety equipment is not mounted at an accessible height and location, when provided adjacent to an accessible route (Upper Level only). Projection from wall is a potential bumping hazard for users with a vision loss.	C5	Lower AED cabinet and/or provide wing-walls for cane detection and to prevent potential bumping hazards. Ensure operating hardware is provided at accessible height. Ensure clear floor space is provided adjacent for use and approach by users of mobility aids.	Upper Level, Entrance Lobby.	NA	NA	Maintenance Required			





		Photo			Cost per		Additional	Bud	get Allowance	: (\$)
Ref#	Accessibility Issue	Ref.	Recommendation(s)	Location(s)	Unit	# of Units	Comment	P1 Short-Term	P2 Medium-Term	P3 Long-Term
C.5.5	Fire Extinguishers: (wall-mounted) Fire extinguisher cabinet projects from wall (170 mm), and base is not cane detectable at 770 mm high above floor, resulting in a potential bumping hazard.	C5	Lower cabinet and/or provide wing-walls for cane detection and to prevent potential bumping hazards. Upgrade to newer models that do not project when replacement is required over time. Prioritize for highest use accessible routes. Refer to OVAL product specifications: http://ovalfireproducts.com/ada_requirements_for_fire_extinguisher_installation/	Upper Level, Entrance Lobby.	NA	NA	Facility Management Review			
C.5.6	Exiting (Upper Level): Level access is provided to exterior at Emergency Exit from upper level (south side). Clear door width of 830 mm is suitable for an existing condition. Stepped access to stairway and top landing area is provided only, at Emergency Exit from upper level (north side).		Consider option of providing an evacu-chair for use at north exit, due to step. Stair access only. Over the longer term, coordinate upgrades if other accessibility improvements are made (e.g., elevator access between upper & lower levels) and related to providing ramped or sloped access at exit door locations with broader evacuation plan / strategies proposed for this location. At least one exit on each side should be upgraded. To be validated by Facility Manager. No Cash Allowance is identified at this time. detailed design & review is required.	Emergency Exit locations, north & south sides (sampled) Refer to Site Plan Mapping Other locations to be validated.	NA	NA	Facility Management Review			
				,			Cost Summary	\$0.00	\$0.00	\$0.00
							Total Cost C.5.0		\$0.00	





		Photo			Cost per		Additional	Bud	get Allowance	÷ (\$)
Ref#	Accessibility Issue	Ref.	Recommendation(s)	Location(s)	Unit	# of Units	Comment	P1 Short-Term	P2 Medium-Term	P3 Long-Term
С	6.6.0 Public Amenities - Pu	BLIC	TELEPHONES, DRINKING FOUNT	AINS, ETC.						
C.6.1	Drinking Fountain: No accessible drinking fountain is provided. Note: Existing recessed fountains are designed for stand-up use only, with no accessibility features.	C9, C10	Provide at least one accessible fountain in facility (e.g., in main entrance lobby). Upgrade of existing is assumed. Provision of water fountains in lower level not considered a high priority and can be addressed if other required upgrades are implemented first (e.g., elevator access). No cash allowance is recommended.	Lower Level, north & south	\$3,500.00 Cash Allowance	(higher priority) 2 (lower priority)	Cash Allowance Recommended	\$3,500.00		
C.6.2	Accessible Vending Machines: One newer vending machine is accessible (pop-machine), with controls at 600 to 1200 mm maximum. Older vending machine and ATM machine are not accessible with some controls mounted too high. Equipment also appeared to be temporarily out of place due to interior maintenance being conducted.	,	City to consider provision of additional vending machines with accessibility features.		NA	NA	Facility Management Review			
							Cost Summary	\$3,500.00	\$0.00	\$0.00
							Total Cost C.6.0		\$3,500.00	











Typical information signage / bulletin boards (Upper Level): Generally, information is posted too high for users of mobility aids. Vending equipment appeared to be out of place temporarily at time of audit (e.g., interior upgrades/maintenance was underway).



Fire alarm pull, Lower Level: Mounted too high for users of mobility aids. However, there is no elevator access to lower level at this time.



Typical directional signage (Change Rooms, Lower Level):



Upper Level, Enclosed Viewing Area & Entrance Lobby: Safety equipment typically mounted too high for users of mobility aids.



Typical room identification signage (Change Room #3, Lower Level):



Fire alarm pull, Upper Level, Viewing Stands (south side exit): Mounted too high for users of mobility aids.







Fire safety / evacuation plan: No information related to accessibility identified and/or is provided.




Drinking Fountain and Dispensing Machines (Upper Level):



Recessed Drinking Fountain (Lower Level): Not accessible. No elevator access is provided to Lower Level.



Recessed Drinking Fountain (Lower Level): Not accessible. No elevator access is provided to Lower Level.



Fire alarm pull, Upper Level, Viewing Stands north side exit): Mounted too high for users of mobility aids.



No overhead signage is provided to assist with identifying Concession Stand and Entrances to Washrooms.





SECTION D: Special Facilities, Spaces & Environments





D.1.0 GENERAL COMMENTS

Special Facilities, Spaces and Environments:

This section reviews accessibility features related to:

- 1. Meeting Rooms & Assembly Areas;
- 2. Staff Offices;
- 3. Kitchens & Dining Areas; and
- 4. Arena Facilities and Dressing & Change Rooms.

Due to limited accessibility features and amenities provided at this location as part of its original design and considering the age of this facility, extensive renovations are required to address current accessible design requirements. As a result, for many upgrades, detailed review and design is required and costing would require additional feasibility studies and/or analysis. No Cash Allowance is identified for some recommended upgrades as identified in this report due to the extensive nature of physical, structural, mechanical and electrical renovations that would be required.

The following summary observations were made at the time of the audit:

- (a) Generally, both change room and washroom amenities (lower level) were not originally designed with accessibility in mind (e.g., curbs at showers, very limited floor space for shared washroom/shower facilities), and detailed design and upgrades are required.
- (b) No elevator access is provided to change rooms and washrooms which are located on lower level. Detailed review and design is required related to potential upgrades for typical arena amenities, including Change Rooms and Spectator Viewing Areas as identified in this report.
- (c) Manager's Office was occupied at time of audit and interior was not reviewed. Based on visual inspection, entrance door appears to be typical, same as other single doors at this location. Generally, the interior floor space could be reconfigured for accessibility accommodations, including required furniture.
- (d) With no elevator access provided to the lower level, no access is provided to Rink level.
- (e) Consideration for sledge/sled hockey accessible design requirements should be integrated as part of any future upgrades related to lower level, to accommodate the needs of all users with or without a disability who may participate in this sport at a recreational or professional level. Based on existing design of this facility, it may not be feasible to meet the needs of sledge/sled hockey participants which may need to be accommodated at alternate City Facilities (e.g., Multiplex). In addition to other amenities (e.g., accessible change rooms / washrooms / showers, accessible corridors & doorways), accessible thresholds would be required at player/access gate locations enabling sledge/sled hockey players to skate on and off the rink while in their sleds. This would allow for the rink to host sledge/sled hockey games and/or demonstrations. The rink boards located at the benches would also have to have clear polycarbonate panels for participants to view the rink during play. The bench area would also have to be made wider to accommodate sledge/sled hockey players the proper spatial access in front of the players bench. This does not appear to be feasible based on existing design and constraints related to location of players benches and penalty boxes on one side of the ice rink, where there may not be space for physical expansion.









					Cost per			Bu	dget Allowanc	e (\$)
Ref #	Accessibility Issue	Photo Ref.	Recommendation(s)	Location(s)	Unit	# of Units	Additional Comment	P1 Short-Term	P2 Medium-Term	P3 Long-Term
D.2.0	ASSEMBLY AREAS, ACT	TIVITY R	OOMS & MEETING ROOMS							
General Comments	No private meeting or activity rooms For Rink Viewing and Assembly Area Refer to Section B.4.0 of this report,	as (upper leve	•	ring Area, adjacen	it to the Conces	ssion Stand, Id	ocated on upper leve	el.		
D.2.1	Assistive Listening Device: None identified for the facility, through signage. No International Symbol for Hearing Loss pictograph was identified, to indicate the availability of an ALD or related equipment. Note: Provision of assistive listening devices (ALD's) would need to be coordinated with broader strategy related to play by play announcements etc. No cash allowance is identified at this time. For users with vision loss, announcements via ALD would also be a potential option, as an alternative to scoreboard updates only etc.		· • ·	Viewing areas (enclosed & rink side), Upper Level; Concession Stand.	\$5,000.00 Cash Allowance (2 portable systems for Arena occupancy)	Varies	Facility Management Review	\$5,000.00		
							Cost Summary	\$5,000.00	\$0.00	\$0.00
							Total Cost D.2.0		\$5,000.00	





					Cost per			Bu	dget Allowand	e (\$)
Ref #	Accessibility Issue	Photo Ref.	Recommendation(s)	Location(s)	Unit	# of Units	Additional Comment	P1 Short-Term	P2 Medium-Term	P3 Long-Term
D.3	.0 KITCHENS, CAFETERIAS	s & DINI	NG AREAS							
General Comment	This section refers to the Concession Strequirements.	and, located	on upper level of the facility, which has some Kitcher	n features as part (of the staff work	areas. Genera	ally, original design	did not addre	ss any accessil	bility features /
D.3.1	Accessible counter: None provided on either public or staff side. Note: Existing counter top surface is for standing height use only at 1115 mm high.	D2	Upgrade counter to provide a lowered, accessible service counter (on both public & staff sides of counter). Coordinate with other interior upgrades if implemented. Note: Wall is concrete block and security gate for serving window may also have to be adapted when counter upgraded.	Concession stand / bar (upper level).	\$3,500.00	1	Facility Management Review	\$3,500.00		
D.3.2	Dining Area: Floor space is generally open concept and flexible to accommodate portable seating and tables. Aisles can be configured as necessary.	B12, B13, B14	Refer to Section B.	Concession stand / bar (upper level).	NA	NA	Detailed Study Required			





					Cost per			Bu	dget Allowand	e (\$)
Ref#	Accessibility Issue	Photo Ref.	Recommendation(s)	Location(s)	Unit	# of Units	Additional Comment	P1 Short-Term	P2 Medium-Term	P3 Long-Term
D.3.3	Kitchen: No accessible design features identified. No accessible sink, appliances (fridge/stove) or counter is provided.		No cash allowance identified at this time.	Concession stand / bar (upper level).	NA	NA				
							Cost Summary	\$3,500.00	\$0.00	\$0.00
							Total Cost D.3.0		\$3,500.00	





					Cost per			Bu	dget Allowand	e (\$)
Ref #	Accessibility Issue	Photo Ref.	Recommendation(s)	Location(s)	Unit	# of Units	Additional Comment	P1 Short-Term	P2 Medium-Term	P3 Long-Term
D.4.	OFFICE ENVIRONMENTS	S								
General Comments	Generally, Manager's office (upper level for staff with disabilities as required).) has potentia	I floor space for circulation by users of wheeled mob	oility aids, however	, accommodati	ons would nee	d to be made with e	existing furnitu	re (e.g., could l	be re-arranged
D.4.1	Offices and Work Related Areas: The Manager's office was occupied at time of audit. Interior was not reviewed but was visually inspected. Assumed that maneuverability is typically limited with the need to reconfigure furniture/layout to provide any future accommodations for users of mobility aids. Typical furniture is not accessible, including work surfaces, equipment and storage areas.		If required, develop a City-wide Policy that allows Staff accommodations to be made where no existing accessibility provisions are included (e.g., narrow aisles that limit wheelchair & scooter maneuverability) or there are temporary barriers. Policy can also address how future upgrades of staff amenities or furniture procurement (e.g., systems furniture, tables, whiteboards, phones, storage areas and seating etc.) can take accessibility issues into consideration. No cash allowance is recommended at this time.	Manager's Office (upper level).	NA	NA	Policy / Practice / Procedure Review			





					Cost per			Bu	dget Allowanc	e (\$)
Ref#	Accessibility Issue	Photo Ref.	Recommendation(s)	Location(s)	Unit	# of Units	Additional Comment	P1 Short-Term	P2 Medium-Term	P3 Long-Term
D.4.2	Door clear width: Clear door width, 810 mm minimum (or 860 mm min recommended). Clear width at 830 mm is suitable for existing condition. However, knob door hardware is not accessible. Note: 850 mm (min) clear width meets National Building Code requirement. 860 mm (min) is recommended as best practice.		Provide lever door hardware if requested as a staff accommodation. A cash allowance is provided. If required, provide increased clear width at entrance when office is upgraded in future and/or to provide staff accommodation if requested. This includes power door operator if required. A preliminary cash allowance is identified at this time for ongoing review by Facility Management.	Manager's Office (upper level).	\$500.00 (lever hardware set) Optional: \$3,500.00 (power door operator) \$10,000.00 Cash Allowance (full door upgrade)	Varies	Facility Management Review	\$500.00		
							Cost Summary	\$500.00	\$0.00	\$0.00
							Total Cost D.4.0		\$500.00	





						Cost per Unit	# of Units	Additional Comment	Budget Allowance (\$)		
Ref#		Accessibility Issue	Photo Ref.	Recommendation(s)	Location(s)				P1 Short-Term	P2 Medium-Term	P3 Long-Term
D	D.5.0 ARENA FACILITIES										
Genera Comme	nts	Consideration for sledge/sled hockey ac may participate in this sport at a recreati Stair system provided for Scorekeeper's	cessible designal or profes	o accessible route provided to Ice Level, based on ori- gn requirements should be integrated as part of any f isional level. Refer to Section D.1.0 for additional info in risers and does not appear to be typical design for a tional review was conducted. Refer to Photos D10 &	future upgrades re rmation. a regular staircase	elated to lower l	evel, to accon	imodate the needs o			,
D.5.1		Ice Rink Features & Amenities: No accessible entry to ice surface was identified (all 3 gates). Gate #1 (Central): Entrance off corridor is potentially accessible with double doors. Sloped route is non-compliant, with temporary wooden ramp. Gate clear width is potentially accessible with double doors. Note: Access to Ice surface typically has a transition on both sides of gate entry points.			Lower Level, Gate #1 (Central). Refer to Mapping	\$25,000.00 Cash Allowance (prelim.)	Varies	Detailed Study Required			\$25,000.00





				Cost per			Budget Allowance (\$)			
Ref#	Accessibility Issue	Photo Ref.	Recommendation(s)		Unit	# of Units	Additional Comment	P1 Short-Term	P2 Medium-Term	P3 Long-Term
D.5.2	Ice Rink Features & Amenities: No accessible entry to ice surface was identified (all 3 gates). Gate #2 & #3 (single doors): Entrance clear width at 830 mm, to gradually sloped corridor. Corridor is 1200 mm wide (measured adj. to Dressing Room #4). Clear width of gate is 760 mm. Appears to be typical, for other Gate & sloped route, located adjacent to Dressing Room #2.	D48	Note: Gate #1 or central gate, could potentially be upgraded if elevator access to basement is provided in future.	Lower Level, Gate #2, adj. to Dressing Room #4 (sampled). Gate #3 (adj. to Dressing Room #2) Refer to Mapping	NA	NA	Detailed Study Required			
D.5.3	Door clear width: Clear door width, 810 mm minimum (or 860 mm min recommended). Level transitions and suitable thresholds are provided at doorways. Door clear width at 835 mm is suitable for an existing condition. Lower edge of door glazing is too high (1055 mm +/-). Note: 850 mm (min) clear width meets National Building Code requirement. 860 mm (min) is recommended as best practice.		No upgrade is recommended at this time. Refer to D.5.1. To be coordinated if other extensive upgrades are implemented to provide access to lower level.	Lower Level, Entrance to Gate #1 (Central).	NA	NA	Detailed Study Required			





			Recommendation(s)	Location(s)	Cost per Unit	# of Units	Additional Comment	Budget Allowance (\$)			
Ref #	Accessibility Issue	Photo Ref.						P1 Short-Term	P2 Medium-Term	P3 Long-Term	
D.5.4	Players Benches: Existing design, location and interior space allowances are generally noncompliant for accessibility and/or to accommodate sledge / sled hockey players.	N/A			NA	NA	Detailed Study Required				
D.5.5	(Rink side): No designated accessible seating/viewing areas for users of mobility aids were identified. No lowered railings identified. Lower rail of guardrail is mounted at 540 mm, with top rail mounted at 1070 mm high. However, clear floor space is available on Upper Level.	D5, D16	Conduct detailed review and design to determine suitable location for at least one designated, accessible viewing area. It appears that the central area, adjacent to the entrance from enclosed viewing area to the Ice Rink surface, is the most suitable space to provide an accessible viewing area. This entrance is also equipped with a power door operator. Modify top rail of guard rail (e.g., lower to 900 mm) to ensure viewing at eye level is not obstructed for users of wheeled mobility aids. Integrate other design considerations as required (e.g., surface markings, lower curb rail and/or side rails). Note: Accessible Viewing Areas could also be integrated fully, however, this would require parts of the seating/benches to be filled in below (e.g., by extending concrete floor forward). At this time, preliminary upgrades were considered recognizing the age of this facility.	Upper Level Viewing Area, Rink side.	\$5,000.00 Cash Allowance	Varies	Facility Management Review	\$5,000.00			





	Accessibility Issue	Photo Recommendation(s)		Location(s)	Cost per Unit	# of Units	Additional Comment	Budget Allowance (\$)			
Ref#			Recommendation(s)					P1 Short-Term	P2 Medium-Term	P3 Long-Term	
D.5.6	Spectator Seating: Benches Wooden benches are typically too low at 370 mm high, with limited depth for sitting surface, and do not meet current accessibility requirements.		No upgrade is recommended due to original design and availability of additional viewing and seating areas that are provided. City to consider improved design if bench seating fully upgraded in future.	Upper Level, Spectator Seating and Rink-side.							
D.5.7	Circulation: Clear Width & Projections Suitable clear width is provided at 1210 mm (minimum) at narrowest section (where glazing of enclosed viewing area is located).	D12, D13	No upgrade is recommended due to structural limitations. Suitable clear width is provided over a short distance and there are areas to turn around at each end.	Upper Level, Spectator Seating and Rink-side Viewing Area.	NA	NA					
D.5.8	Circulation: Clear Width & Projections Display cabinet projects more than 100 mm from wall, at 340 mm, with base too high for cane detection at 780 mm. Generally, steel support columns have strong colour contrast to prevent any potential bumping hazards.	D7, D8	Install wing walls or other feature(s) at sides of display cabinet for cane detection by users with vision loss, with lower edge at 680 mm maximum, when approaching from either side.	Upper Level, Spectator Seating and Rink-side Viewing Area.	\$750.00	1 set		\$750.00			





				Location(s)	Cost per) Unit	# of Units	Additional Comment	Budget Allowance (\$)		
Ref#	Accessibility Issue	Photo Ref.	Recommendation(s)					P1 Short-Term	P2 Medium-Term	P3 Long-Term
D.5.9	Assistive Listening Devices (ALD's): None identified as available through signage.		Refer to Section D.2.0.	Throughout interior.	NA	Varies	Facility Management Review			
D.5.10	General: Accommodations for users with disabilities.		Staff to provide accommodations as requested. These may be focused on Upper Level, where access is currently provided. Some types of disabilities may also be accommodated in Lower Level. Coordinate with ongoing staff customer service training, conducted for recreation facility staff on an ongoing basis.	Throughout facility.	NA	NA	Staff Training / Awareness			
•	·						Cost Summary	\$5,750.00	\$0.00	\$25,000.00
						Total Cost \$30,750.00				







					Cost per		Additional Comment	Budget Allowance (\$)		
Ref#	Accessibility Issue	Photo Ref.	Recommendation(s)	Location(s)	Unit	# of Units		P1 Short-Term	P2 Medium-Term	P3 Long-Term
D.6.0 General Comments	mind, recognizing that there is no elevat Dressing Room washrooms and shower	ded on the lover access to the facilities are	wer level (basement), on one side of the Rink. Gener the lower level. Detailed design and upgrades are restypically shared. Entrances to showers have curbs a table, however, there is limited maneuverability at do	quired. tt 160 mm high, w	ith clear width a	ut 800 mm (sa	,	,	J	accessibility in
D.6.1	Provision: Accessible Washroom None provided. Two, single-occupancy unisex washrooms are provided and are not accessible. Washrooms are too small with limited interior floor space. Entrance door clear width does not meet current requirements at 830 mm. Note: Rooms are same size, 1630 mm total width and 1670 mm total depth.	D3, D4	Combine both washrooms into a universal washroom (single occupancy) and dressing room, with shower facilities. Includes new entrance door and full accessibility upgrades. Alternate locations would be to consider Dressing Room #5. Coordinate with elevator upgrade which requires implementation first. Refer to B.8.1 and B.8.2.	Lower Level, Unisex Washrooms.	\$30,000.00	2	Detailed Study Required			\$30,000.00





	Accessibility Issue	Photo		Cost per		Addisional	Budget Allowance (\$)			
Ref #		Photo Ref.	Recommendation(s)	Location(s)	Unit	# of Units	Additional Comment	P1 Short-Term	P2 Medium-Term	P3 Long-Term
D.6.2	Entrances: Door clear width: Clear door width, 810 mm minimum (or 860 mm min recommended). Clear door width is too narrow at 830 mm or less (sampled Dressing Room #1 & 2). Clear door widths of 850 mm provided (Dressing Room #5). D-pull and push plate door hardware is typical and suitable. No power door operators are provided. Note: 850 mm (min) clear width meets National Building Code requirement. 860 mm (min) is recommended as best practice.		Refer to B.8.1 re: Feasibility Study (elevator provision). No upgrades are recommended for typical change rooms at this time recognizing there is no elevator access between floor levels. Interior layout and configuration generally requires full retrofit for accessibility. Detailed design and review required to upgrade any existing change room to be fully compliant. This will include widening entrance doors and installing power operators, expanding and upgrading the washroom facilities, and creating new fully accessible roll-in shower facilities.	Lower Level, Change Rooms #1 to #5.	NA	NA	Detailed Study Required			
D.6.3	Change Rooms / Washrooms / Locker Rooms: Interior floor space is generally limited for circulation in shared shower / washroom facilities. No accessibility features are identified. Toilet stall dimensions are very limited. Typical benches, hangers, and any shelving were not designed for accessibility. No accessible lockers identified. Floor space in change room areas typically could accommodate users of mobility aids.		Refer to D.6.1 for alternate option / potential upgrade related to provision of one (1) universal washroom / changeroom and preliminary Cash Allowance. No upgrades are recommended for change rooms and interior amenities at this time, recognizing there is no elevator access to lower level. Note: Based on occupancy and detailed understanding of level of use. It may not be feasible to provide upgrades at this location, due to the age of the facility and overall limited provision of accessibility features throughout. It may be more practical to coordinate and facilitate use of other City facilities to address accessibility needs at this time (if available).	Lower Level, Change Rooms #1 to #5.	NA	NA	Facility Management Review			
							Cost Summary	\$0.00	\$0.00	\$30,000.00
							Total Cost D.6.0		\$30,000.00)











Office (Upper Level): Generally, accessibility accommodations could potentially be made with suitable interior clear floor space available.



Concession Stand (Upper Level): No lowered counter section is provided.



Unisex washroom, Lower Level: No accessibility features identified. Interior floor space is too small for accessible design.



Unisex washroom, Lower Level: No accessibility features identified. Interior floor space is too small for accessible design.



Typical stair to Arena Seating (Upper Level, south side): Colour contrasted stair tread nosings are provided.



Corridor & Viewing Area (Upper Level, south side): Potential area to accommodate accessible viewing/seating positions.







D7

Corridor & Viewing Area (Upper Level, south side): Display cabinet projection.



D10

Central Entrance to Ice Rink Stands, Upper Level: PDO control is small and difficult to identify. Lower edge of glazing is mounted too high.



D8

Corridor & Viewing Area (Upper Level, south side): Cabinet projects with no cane detectable bottom edge for users with vision loss.



D11

Scorekeeper's Box, Upper Level: Open riser stairs are not accessible, however, it is recognized that this is a unique feature with no public access.



Corridor & Viewing Area (Upper Level, south side): Potential area to accommodate accessible viewing/seating positions.



D12 Corridor (Upper Level, north side): Suitable clear width is provided, although it is limited to allow one way traffic only.







D13 Corridor (Upper Level, north side): Suitable clear width is provided, although it is limited to allow one way traffic only.



View of Ice Surface (north side).



View of Ice Surface (south side).



Typical stair to Arena Seating (Upper Level, north side): Colour contrasted stair tread nosings are provided.



D17 Entrance to Enclosed Viewing Area from Ice Rink (Upper Level): No power door operator is provided. Lower edge of glazing is mounted too high.



Corridor & Viewing Area (Upper Level, north side): Accessible route is well maintained.







Entrance to Lower Lever, off of main stair: Typical clear width provided.



D20 Entrance Lobby / Seating Area (Lower Level):
Potential area to accommodate elevator
provision.



Entrance Lobby / Seating Area (Lower Level):
Typical bench seating.



Entrance to Gate #1 (Central) leading to Ice
Surface: Entrance and Gate could potentially
accommodate accessibility.



Sloped corridor and temporary ramping leading to Gate #1 (Central) to Ice Surface: Ramping is non-compliant.



Corridor to Change Rooms #1 & #2, Lower Level (north side): Suitable clear width is typically provided.







D25

View of room adjacent to Dressing Room #5.



Corridor to Change Rooms #3 & #4, Lower Level (north side): Suitable clear width is typically provided.



Referee's / Official's Change Room (Lower Level, north side).



D28

Referee's / Official's Change Room (Lower Level, north side).



Referee's / Official's Change Room (Lower Level, north side): Entry clear width is too narrow.

Curbing is not accessible. Interior dimensions limited.



Page 1930 Referee's / Official's Change Room (Lower Level, north side): Entry clear width is too narrow.

Interior dimensions limited.







Entrance, Change Room #3 (Lower Level, north side): Limited clear width.



Shared Shower, Change Rooms #3 & #4 (Lower Level, north side): Entry clear width is too narrow.

Curbing is not accessible. Interior dimensions limited.



D32
Change Room #3 (Lower Level, north side).



Shared Washroom, Change Rooms #3 & #4
(Lower Level, north side): Limited interior floor space for shared facilities.



D33 Shared Shower / Washroom, Change Rooms #3 & #4 (Lower Level, north side): Limited interior floor space for shared facilities.



Change Room #4 (Lower Level, north side).







Change Room #4 (Lower Level, north side).



Entrance to Ice Surface (adj., Change Room #4, north side): Limited clear width.



Entrance Corridor, Change Room #4 (Lower Level, north side): Limited clear door width and floor space in entrance vestibule.



D41
Corridor Lower Level (north side):



Sloped corridor & Gate to Ice Surface (adj., Change Room #4, north side): Limited clear width and floor space.



Change Room #5 (Lower Level, south side):







Change Room #5 (Lower Level, south side).



Change Room #5 (Lower Level, south side).



Change Room #2 (Lower Level, south side).



Change Room #2 (Lower Level, south side).



Corridor Lower Level (south side).



Sloped corridor & Gate to Ice Surface (adj., Change Room #2, south side): Limited clear width and floor space.









D50 Shared Shower, Change Rooms #1 & #2 (Lower Level, south side): Entry clear width is too narrow. Curbing is not accessible. Interior dimensions limited.



Shared Washroom, Change Rooms #1 & #2 (Lower Level, south side): Limited interior floor space.



D52 Shared Washroom, Change Rooms #1 & #2 (Lower Level, south side): Limited interior floor space for shared facilities.



Entrance, Shared Shower / Washroom, Change Rooms #1 & #2 (Lower Level, south side):
Looking into Change Room.



Change Room #1 (Lower Level, south side):
Typical change room conditions.







D55

Change Room #1 (Lower Level, south side).



D56

Change Room #1 (Lower Level, south side).



D57

Entrance Corridor, Change Room #1 (Lower Level, south side): Limited clear width.





Barrier Removal Action Plan Yellowknife Multiplex

Final Report June 6, 2018

Prepared for: City of Yellowknife Prepared by: Ann Peters Planning and Dillon Consulting Limited



Table of Contents

1	Intr	oduction	
	1.1	Audit Process	
	1.2	Establishing Priorities	
2	Bud	lget Summary	
3		ility Information	
•	3.1	Site Plan	
	3.3	Floor Plans	
4	Barı	rier Removal Actions	
	4.1	Section A: Exterior Environments	
	4.2	Section B: Interior Environments	13
	4.3	Section C: Building Systems, Controls and Communications	
	4.4	Section D: Special Facilities, Spaces and Environments	

APPENDICES

- A. Photographs Exterior Environment
- B. Photographs Interior Environment
- C. Photographs Building Systems, Controls and Communications
- D. Photographs Special Facilities, Spaces and Environments

1 Introduction

The overall goal of this accessibility audit is to assist the City of Yellowknife with identifying actions that will improve the level of accessibility for users with a broad range of abilities. This barrier removal action plan identifies work and upgrades that would improve accessibility at the **Yellowknife Multiplex**, meeting the needs of all building users from a 'cross-disability' perspective.

1.1 Audit Process

This accessibility audit examined building conditions on May 18, 2018. Accessibility was evaluated using criteria from several sources including: the Ontario Building Code (OBC 2012 Section 3.8 including amendments for 2015); the Canadian Standards Association "Accessible Design for the Built Environment" (B561-12 revised 2015); the AODA's Integrated Accessibility Standards Regulations (IASR) "Design of Public Space Standards" (Part IV.1 Accessibility Standards for the Built Environment), and recognized best practices including the City of Calgary's Access Design Standards 2016.

1.2 Establishing Priorities

Priorities for barrier removal are identified (based on the consultant's professional opinion and experience, as well as principles adopted by other Canadian cities including Calgary Alberta and Hamilton Ontario) using the following rating scale:

Priority 1 Short Term

Items giving immediate concern for safety, or a significant barrier that requires prompt attention (generally relates to a building code issue). Also includes actions that have minor cost implications (e.g. temporary obstructions or maintenance issues). Recommended time period for implementation 0 to 2 years.

Priority 2 Medium Term

Essential items required to provide an acceptable level of access. Generally relates to actions that need to be implemented as soon as practical, but recognizing some advance planning will be required. Recommended time period for implementation 3 to 6 years.

Priority 3 Long Term

Items of best practice (e.g. Guidelines and CSA) and/or to be implemented when relevant area/element of the building is renovated or upgraded. Generally refers to actions that require significant alterations or construction costs that need to be planned well in advance. It should be noted that accessibility standards are evolving, and future requirements may differ from current best practice. Recommended time period for implementation 7 to 10 years.

The priority rating scale used is designed to be used as a framework only, to assist with decision making. It should not be used as a rigid tool, recognizing that priorities can be very subjective in nature. In addition, removing one type of barrier may be a high priority for one type of disability, may not be as high a priority for another type.

Accessibility design guidelines or standards developed by other Canadian Cities have adopted guiding principles to help determine priorities. The City of Yellowknife should consider developing a policy, guiding principle, or design standards drawing on the recommendations for removing barriers included

in this audit of an existing building. Such guidelines should be followed when planning and designing new facilities to avoid the need for costly renovations in future.

2 Budget Summary

Budget allowances for recommended actions consider capital costs (for betterments). Where actions can be accomplished through maintenance costs may not be identified.


	Priority 1	Priority 2	Priority 3	
Section	Short-Term	Medium-term	Long-term	Total
A. Exterior Environments	\$20,500	\$50,000	\$20,000	\$90,500
B. Interior Environments	\$11,800	\$111,500	\$60,500	\$183,800
C. Building Systems, Controls &				
Communications	\$47,000	\$-	\$-	\$47,000
D. Special Facilities, Spaces &				
Environments	\$9,000	\$28,000	\$71,000	\$108,000
Total Cost All Sections	\$88,300	\$189,500	\$151,500	\$429,300

Budgets identified for Priority 3 actions represent allowances for additional design and construction betterments only, as it is intended that improvements be incorporated into other planned construction projects.

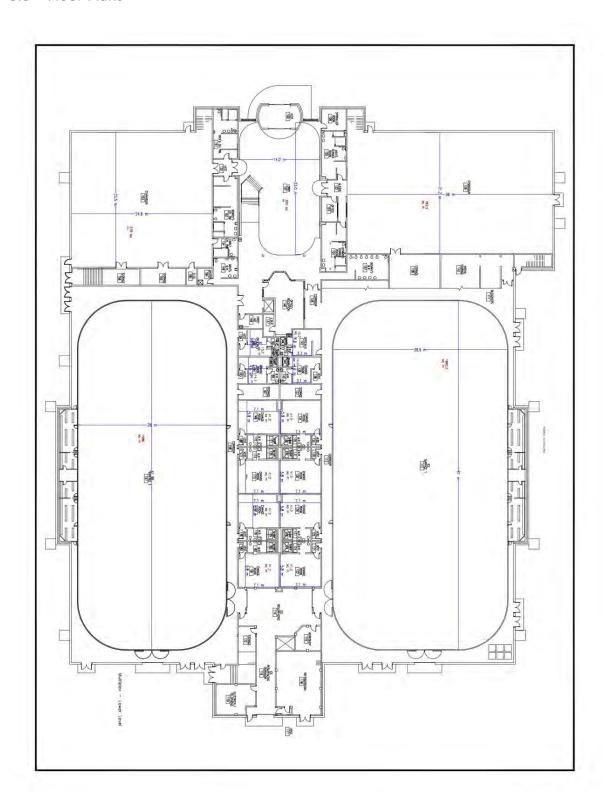
3 Facility Information

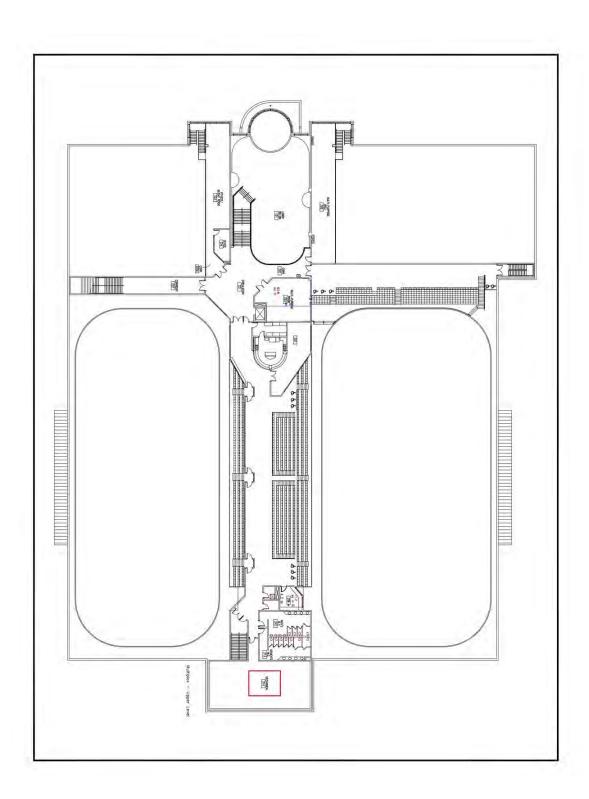
The multiplex constructed in 2002/2003 and is located at 41 Kam Lake Road. This complex houses two ice surfaces (the Shorty Brown Arena and the Ed Jeske Arena), a gymnasium (DND Gym), a meeting room (PSAV meeting room), and the Yellowknife Gymnastics Club.

3.1 Site Plan



3.3 Floor Plans





4 Barrier Removal Actions

Recommendations for actions the City can take to improve accessibility in this facility are organized into four sections:

Section A: Exterior Environments Section B: Interior Environments

Section C: Building Systems, Controls and Communications Section D: Special Facilities, Spaces and Environments

In each section a description of issues observed during the audit is provided, along with recommended actions for removing barriers and addressing any accessibility issues identified. Unit costs for removing barriers are provided for specific building elements, and these were used to establish a budget for each section and the building as a whole. Priorities are also provided for each recommended action. Note that action priorities are indicated by shading in the following tables, as not all actions have an associated capital cost.

4.1 Section A: Exterior Environments

A 1	1.0	OVERVIEW
A1.	.1	Key elements reviewed in this section include parking, pedestrian circulation routes, site furnishings, building identification and directional signs. The facility was
		audited in summer daylight conditions. Major barriers are a lack of accessible seating or rest areas along pedestrian circulation routes

								Bud	get Allowance	e (\$)
Ref#	Accessibility Issue	Photo	Recommendation(s)	Location(s)	Cost/unit	# units	Additional Comments	P1 Short Term	P2 Medium Term	P3 Long Term
A 2.0	SITE AND BUILDING SIGNA	\GE					3 0			
General	In part because this is a small co	ommunity,	and the fact that this is a lar	ge building, the	sign is not th	e primary m	eans of identifyin	ng or locating	this facility.	
A2.1	The building identification sign is on a freestanding signpost at the corner of Kam Lake Road and Franklin Avenue. Lettering is large, but colours are not all contrasting.	A1, A2	When upgrading sign in future have all letters contrasting from the background. Consult with local disabled users to determine whether a sign would assist with locating the building.	Free standing sign						
A2.2	A sign for YK Gymnastics is posted in a second level window.									
A2.3	There is no street address sign on the building.		Consider adding the street address on the face of the building.	Main facade						
A2.4	No directional signage is provided to show the location of the entrance from the parking area, but the main entrance is prominent.		Consult with local disable users to determine whether signs would assist with locating the main entrance.							
A2.5	Lighting of signs was not confirmed.		see comments under C2							
							Subtotal	\$ -	\$ -	\$ -

								Bud	get Allowance	e (\$)
Ref#	Accessibility Issue	Photo	Recommendation(s)	Location(s)	Cost/unit	# units	Additional Comments	P1 Short Term	P2 Medium Term	P3 Long Term
A 3.0	PUBLIC TRANSPORTATION	- TRANS	SIT STOPS & SHELTERS	3						
General	There is a public transit route alo	ong Kam L	ake Road, Yellowknife Acces	ssible Transit (Y	ATS) buses car	pull up to	the main entrance	2.		
A3.1	The closest bus stop is approximately 300 m from the main entrance. Vehicle access to main entry allows for YATS buses to lower ramp to pavement.	A3	When revising bus routes in future consider locating a transit stop close to the main entrance.	Kam Lake Road						
		1			1		Subtotal	\$ -	\$	\$ -

								Bud	get Allowanc	e (\$)
Ref#	Accessibility Issue	Photo	Recommendation(s)	Location(s)	Cost/unit	# units	Additional	P1 Short	P2 Medium	P3 Long Term
A 4.0	PARKING & PASSENGER LO	OADING	ZONES				Comments	Term	Term	rem
General	Accessible parking is available a	pproximat	ely 30m from the main entr	ance door (with	in 50 m recom	nmended).				
A4.1	Four Accessible parking stalls are located adjacent to the main building, to the right of the entrance. Pavement markings identify the stalls, and three signs are posted on the building. Stalls are 3 700 mmm to 3 900 mm wide, and 5 900 mm deep.	A4	Add a sign and reposition existing signs so that they help to identify the stalls in winter conditions when pavement markings are not visible.	Parking lot	\$500	1		\$ 500		
A4.2	Parking stall users must travel behind parked vehicles to reach the sidewalk to the main entrance.	A4	Reconfigure the accessible parking area to provide accessible aisles that allow users to pass in front of parking spaces, and not behind them.		\$20,000 Allowance					\$20,000
	ı	1	1	I	1		Subtotal	\$ 500	\$ -	\$ 20,000

								Bud	get Allowance	e (\$)
Ref#	Accessibility Issue	Photo	Recommendation(s)	Location(s)	Cost/unit	# units	Additional	P1 Short	P2 Medium	P3 Long
							Comments	Term	Term	Term
A 5.0	EXTERIOR PEDESTRIAN RO	DUTES								
General										
A5.1	Concrete public sidewalks are provided from the street into the parking area. Crossover routes are not marked (where pedestrians need to cross vehicle travel routes in the parking area).	A5	Add pavement markings and raised or textured pavement to provide safe pedestrian crossover routes.		\$50,000 allowance		Detailed design required		\$50,000	
A5.2	Curb ramps are provided where sidewalk is accessed to enter the building, or to transition to parking pavement or travel routes.	A6, A7								
		1		•	1		Subtotal	\$	\$50,0000	\$ -

								Buc	lget Allowance	: (\$)
Ref#	Accessibility Issue	Photo	Recommendation(s)	Location(s)	Cost/unit	# units	Additional	P1	P2	P3
							_	Short	Medium	Long
							Comments	Term	Term	Term
A 6.0	EXTERIOR RAMPS									
General	Building is set at grade - no ext	erior ramp i	s required to main entran	ce.						

								Buc	dget Allowance	e (\$)
Ref#	Accessibility Issue	Photo	Recommendation(s)	Location(s)	Cost/unit	# units	Additional	P1 Short	P2 Medium	P3 Long
							Comments	Term	Term	Term
A 7.0	EXTERIOR STAIRS & STEP	S								
General	Building is set at grade - no exte	rior stairs r	equired to reach main ent	rance.						

								Budg	get Allowance	: (\$)
Ref#	Accessibility Issue	Photo	Recommendation(s)	Location(s)	Cost/unit	# units	Additional Comments	P1 Short Term	P2 Medium Term	P3 Long Term
A 8.0	EXTERIOR AMENITIES & ST	REET FL	JRNITURE							
General	There are no exterior amenities	such as se	ating or landscaped amenit	y areas.						
A8.1	There are no benches where a person who tires easily could stop if arriving from the far end of the parking lot, or the street. There are a number of concrete 'barricades' placed on islands in the parking area, and something that may be a planter box.	A8, A9	Provide suitable benches along pedestrian access sidewalk, and outside the building.	Sidewalk and courtyard entrance	\$5,000	4		\$20,000		
								4	4 -	\$(
							Subtotal	\$20,000	\$0	

 Priority Totals
 \$20,500
 \$50,000
 \$20,000

 SECTION A TOTAL
 \$90,500

4.2 Section B: Interior Environments

В 1.	.0	OVERVIEW	
В 1.	.1	This section covers public interior areas including layouts, circulation, doors and finishes (for special sports and meeting areas see Section D).	

							A 1 150	Budg	Budget Allowance (\$)		
Ref#	Accessibility Issue	Photo	Recommendation(s)	Location(s)	Cost/unit	# units	Additional Comment	P1 Short Term	P2 Medium Term	P3 Long Term	
B 2.0	BUILDING ENTRANCES										
General											
B2.1	One entrance door is identified and fitted with an automatic opening device. It was not functional at the time of the audit (either from the inside or outside) but did function on subsequent follow up visit.	B1, B1a	Monitor automatic door opener regularly.	Main entrance			Maintenance				
B2.2	Vestibule has double automatic sliding doors (sliding doors are recommended for accessibility) with a clear opening of 1 680 mm (minimum 860 recommended), 2 m in height.	B2, B2a									
							Subtotal	\$ -			

							Additional	Budget Allowance (\$)			
Ref#	Accessibility Issue	Photo	Recommendation(s)	Location(s)	Cost/unit	# units	Comment	P1 Short Term	P2 Medium Term	P3 Long Term	
B 3.0	MAIN RECEPTION AREA	S AND L	OBBIES								
General											
B3.1	Floor is very shiny with lots of glare.	B3, B4	When the flooring is replaced select a low glare flooring finish. In the meantime, investigate using another floor finish product that produces less glare.			Maiı	ntenance				
B3.2	Matt at entrance does not appear to create a tripping hazard.	B1									
B3.3	The lobby is a large open area with moveable furnishings located on perimeter.	В3									

B3.4	Reception is clearly visible	B3, B5	Renovate the	Lobby	\$25,000	1		\$25,000	
	from main entrance.		reception counter to						
	Public counter surface is		provide accessible						
	896 mm from floor level		counter and window						
	(maximum 865		dimensions, and an						
	recommended) with knee		assistive listening						
	space of 630 mm		device.						
	recommended minimum								
	of 685 mm). Receptionist is								
	separated by a window set								
	back 600 mm from edge of								
	counter (recommended								
	maximum of 450 where								
	there is a glass divider that								
	a person would need to								
	reach to for interactions								
	such as submitting a								
	payment). The countertop								
	colour contrasts with the								
	surroundings and the								
	windows have contrasting								
	coloured frames.								
B3.5	A number of signs and	B5a,	Reduce the number of				Maintenance/operations		
	notices are located at the	B5b,	signs and notices on						
	reception counter that	B5c	the countertop and						
	contain detailed		posted in the windows						
	information with small		of the reception area.						
	print adding to visual		Complete a						
	clutter.		comprehensive review						
			of key information						
		1	that needs to be						
ĺ			posted and design						
			new formats.						

B3.6	Most of the 9 display boards (bulletin boards) are mounted with lower edge at 1 400 mm or more (recommended maximum of 1 100 mm. One board is mounted at a lower height, but obstacles are placed in front of it. Most information posted is located far above the height where it would be legible to users of wheeled mobility aids, or many others. The number of posters and the small font size posters exacerbates the problem of legibility for almost all users.	B6, B7, B8	Lower all bulletin boards to an accessible height. Institute a system to control the number of posters on each board. Prepare a public guideline for posters, or make an available resource available on the City's website.	lobby	\$200	9	Maintenance/operations	\$1,800		
B3.7	Tables in lobby area have fixed seating, with no provision for wheelchairs. No seating available with backrests or arm rests. All furniture is in new condition.	B8, B10	As furniture is upgraded over time, provide accessible seating and table options. In the short term provide one new table that provides a range of seating options.	Lobby	\$1,500	5		\$ 1,500	\$ 1,500	\$ 4,500
							Subtotal	\$ 3,300	\$ 26,500	\$4,500

						Additional	Budget Allowance (\$)			
Ref#	Accessibility Issue	Photo	Recommendation(s)	Location(s)	Cost/unit	# units	Additional Comment	P1 Short Term	P2 Medium Term	P3 Long Term
B 4.0	INTERIOR CIRCULATION F	ROUTES A	ND CORRIDORS							
General	No issues noted.									
B4.1	Direct access to recreation spaces from lobby, or upper assembly are clearly visible from lower lobby.	B11								
	1	<u> </u>	1	I	1	l	Subtotal	\$ -	\$ -	\$ -

							Budg	et Allowance	(\$)	
Ref#	Accessibility Issue	Photo	Recommendation(s)	Location(s)	Cost/unit	# units	Additional Comment	P1 Short Term	P2 Medium Term	P3 Long Term
B 5.0	INTERIOR DOORS AND DOO	ORWAYS	3							
General										
B5.1	Entrance doors to various recreation facilities (gymnastics, gym, arenas) are via doors with lever handles, with no automatic opening or hold open devices.	B11, B13, B14, B15	Doors to each individual recreation facility within the Multiplex should be treated as entrance doors and equipped with automatic openers. Recessed door opening areas or railings should also be provided where automatic door openers are installed, so a detailed re-design of some doorways would be required (some doors already have recessed entrances).	Lobby entrances to sports facilities, change rooms.	\$7,500	10			\$75,000	
B5.2	Vision panels in doors are set too high for users of seated mobility aids (760 mm from floor level recommended).	B11, B13, B15	Replace or modify all interior doors with vision panels.	Various	\$1,000	10			\$10,000	
B5.3	Doorless access to washrooms from lobby is provided with a short corridor are 1 200 mm wide (minimum 1 100 mm recommended).	B12								
		•					Subtotal	\$ -	\$85,000	\$ -

								Budget Allowance (\$)			
Ref#	Accessibility Issue	Photo	Recommendation(s)	Location(s)	Cost/unit	# units	Additional Comment	P1 Short Term	P2 Medium Term	P3 Long Term	
B 6.0	INTERIOR RAMPS										
General	There are no interior ramps installed in the building.										

							Additional	Budget Allowance (\$)			
Ref#	Accessibility Issue	Photo	Recommendation(s)	Location(s)	Cost/unit	# units	Additional Comment	P1 Short Term	P2 Medium Term	P3 Long Term	
B 7.0	INTERIOR STAIRS & STEPS	3									
General	Main stairs to second level are lo	ocated nea	ar entrance doors. Other sta	airs provide em	ergency egre	SS.					
B7.1	Contrasting strips are installed on stair treads.	B16									
B7.2	No tactile transition strip provided at top of stairs.	B17, B17a	Add tactile transition strips at the top of all stairs.	Stairs	\$1,500	4		\$6,000			
B7.3	Handrails provided on both sides with extensions at top and bottom. Grasping dimension is 50mm (30 mm to 43 mm recommended), and railing is set at 920 mm (920 recommended height).	B16, B17, B18	When handrails are replaced have them designed to provide recommended grasping dimension and include tactile cues.	Stairs	\$4,000	4				\$16,000	
	, , , , , , , , , , , , , , , , , , ,	_1	1		1	_1	Subtotal	\$ 6,000	\$ -	\$16,000	

								Budg	et Allowance	(\$)
Ref#	Accessibility Issue	Photo	Recommendation(s)	Location(s)	Cost/unit	# units	Additional Comment	P1 Short Term	P2 Medium Term	P3 Long Term
B 8.0	ELEVATORS, LIFTS, ESCALA	ATORS							701111	101111
General										
B8.1	Elevator location is not apparent from entrance, or reception counter.	B14	Add a pictograph sign to clearly indicate the location of the elevator, visible from the building entrance.	Lobby	\$1,000	1		\$1,000		
B8.2	The call button is located on the wall to the left of the elevator and the bottom of the panel is at 1 070 mm from floor level. (recommended height of the button is 1 000 mm +/- 50 mm). No elevator signs including tactile indicators mounted at accessible height. The interior of the car is fitted with grab bars. Controls are set at acceptable height, and have tactile indicators.	B19, B19a, B19b	Installed height of call button is only minimally over the recommended height. Re-installation at lower height considered a low priority. Signs with large letters and numbers and tactile elements should be added on both sides of the elevator door opening.	Lobby	\$500	2		\$1,000		
	1	<u> </u>	L	1		I	Subtotal	\$ 2,000	\$ -	\$ -

							A 1 150	Budg	et Allowance	(\$)
Ref#	Accessibility Issue	Photo	Recommendation(s)	Location(s)	Cost/unit	# units	Additional Comment	P1 Short Term	P2 Medium Term	P3 Long Term
B 9.0	WASHROOM FACILITIES									
General	See also comments on washroom	s located	with change rooms in Section	on D.						
B9.1	Flooring is continuous from lobby at doorless entry, but changes to non-slip finish.	B20, B21								
B9.2	Counter height 800 mm (865 mm maximum recommended) with knee space to 650 (recommended 734 mm or minimum 685 mm) under two sinks, and 540 mm under two sinks.	B22, B23	When washroom renovations are done in future revise countertop installation to improve accessibility.	Washrooms	\$10,000	2				\$20,000
B9.3	None of the mirrors are tilted and all are installed at over 1 000 mm from floor level (Lower edge of mirror should be no more than 1 000 mm, or a tilted mirror provided).	B23	Replace one of the existing mirrors in each washroom with a tilted mirror.	Washrooms	\$750	2		\$1,500		
B9.4	All sinks have lever faucet handles.	B22, B23								

B9.5	Paper towel dispensers are set at 1 500 mm above floor (opening should be set at no more than 1 000 mm from floor level), and located above garbage receptacle with opening at 900 mmm above floor level (up to 1 000mm acceptable). Electric air hand drying set at 1 040 mm above floor (1 000 mm acceptable). Tampon dispenser in female washroom is set at 1 000 mm above floor level.	B24, B25	Re-install paper towel dispensers at accessible height.	Washrooms	\$500	2		\$1,000		
B9.6	Barrier free stall 1 500 x 1 500 mm (minimum required by code at the time of design, but 1 700 to 1 800 mm preferred). Door opening 860 mm exceeds recommended 800 mm opening. Clothes hook is too high to reach from a seated position.	B26, B27, B28	When washroom renovations are done in future investigate potential to install a larger accessible stall, or a stall incorporating a handwashing station. In the short term lower the coat hook.	Washrooms	\$10,000	2				\$20,000
В9.7	Grab bars are mounted at 760 mm on one side of toilet, and 800 mm behind toilet (700 mm to 790 mm recommended). Toilet seat height 440 mm (400 mm to 460 mm recommended). Toilet paper dispenser installed above side grab bar (400mm to 850 mm recommended).	B27								
							Subtotal	\$2,500	\$-	\$40,000
							riority Totals	\$11,800 \$183,800	\$111,500	\$60,500

4.3 Section C: Building Systems, Controls and Communications

C 1.0	OVERVIEW
C1.1	This section covers systems and controls found throughout the building.

		-1						Budg	get Allowance	: (\$)
Ref#	Accessibility Issue	Photo Ref	Recommendation(s)	Location(s)	Cost/unit	# units	Additional Comment	P1 Short Term	P2 Medium Term	P3 Long Term
C 2.0	EXTERIOR LIGHTING									
General										
C2.1	Lighting levels were not checked (audit completed during daylight hours).									
C2.1	Exterior lighting is installed on the exterior face of the building and in the parking lot. Glazed entranceway is further highlighted with interior lighting.									
	1	I	1				Subtotal	\$ -	\$ -	\$ -

		Photo				Additional	Budg	et Allowance	(\$)	
Ref#	Accessibility Issue	Ref	Recommendation(s)	Location(s)	Cost/unit	# units	Comment	P1 Short Term	P2 Medium Term	P3 Long Term
C 3.0	INTERIOR LIGHTING									
General	Lighting levels were not measure	ed.								
C3.1	Lighting in lobby is provided by overhead lighting controlled by staff. Natural light available during daylight hours.									
C3.2	Lighting in public washrooms and change rooms are controlled by motion sensors (automatic lighting controls are recommended for accessibility).									
C3.3	Lighting in the PSAV meeting room is user controlled (this allows the space to be used for different activities such as presentations), illuminated push button type (rocker type recommended) with switches set at 1 200 mm from floor level (maximum 1 000 mm recommended).	C1	Replace light switches.	PSAV meeting room				\$ 2,000		
		•	•	•	•	•	Subtotal	\$ 2,000	\$ -	\$ -

								Budget Allowance (\$)			
Ref#	Accessibility Issue	Photo Ref	Recommendation(s)	Location(s)	Cost/unit	# units	Additional Comment	P1 Short Term	P2 Medium Term	P3 Long Term	
C 4.0	INTERIOR SIGNAGE A	ND WAYFIND	G								
General	Wayfinding to most interior apparent.	or facilities from	the lobby is generally str	aightforward but	it is not evide	ent where a	ll entrances are,	and the elevato	r location is n	ot	

C4.1	Room/recreation facility identification indicators and signs are inconsistent. There are signs indicating the two ice rinks/arenas on either side of the band above the reception counter on the main level, however it is not obvious which doors these signs are related to. There are also individual signs above the entrance doors to each arena on the main floor, but because of the location of the Shorty Brown arena the sign is not visible from the entrance or the reception counter. The gymnastics club and gym have canopies over the entrance doors with room names on them, plus an additional sign above the door to the gymnastics club. Sometimes difficult to distinguish between a public space and a maintenance room. There are no signs identifying the entrances to the arena viewing areas or the concession on the second level.	B3, B4, B11, C2, C3	An accessible building orientation/directional map should be provided in the lobby near the entrance. Room identification signs should be added and wall mounted at a maximum height of 1 200 mm on the opening side of the doors to all major public use spaces. Alternatives may need to be considered where wall space does not allow. Signs will need to be designed to include accessible features and symbols.	Lobby	\$25,000	Various		\$ 25,000			
------	---	---------------------------	--	-------	----------	---------	--	-----------	--	--	--

C4.2	From inside the various facilities (arenas, gyms) there are standard exit signs (not current with green pictographs) however it is not obvious whether the door leads to the outdoors or back into the lobby.	C4, C5	Replace exit signs with contemporary pictograph signs. See also comments under C5.3 below).	Throughout	\$10,000	Multiple		\$10,000		
C4.3	Washrooms are identified including wheelchair access symbol mounted at top left or right of entrance (approximately 1.6 m height). Male washroom sign is obscured by vending machines. No tactile element to signs.	B20, B21	See C4.1 above							
C4.4	No sign indicating the location of the elevator which is not visible from the main entrance.	B14	See C4.1 above							
C4.5	Some room/facility schedules, are mounted low on the wall (1 000 mm from floor level recommended), while other recreation facility information, rules of conduct etc. are not clearly legible - multiple paper signs posted (visual clutter).	C2, B14, B19	See also B 3.6.							
<u></u>		•		•		•	Subtotal	\$ 35,000	\$ -	\$ -

								Budg	et Allowance	(\$)
Ref#	Accessibility Issue	Photo Ref	Recommendation(s)	Location(s)	Cost/unit	# units	Additional Comment	P1 Short Term	P2 Medium Term	P3 Long Term
C 5.0	EMERGENCY SYSTEMS AN	D LIFE S	AFETY PROVISIONS							
General										
C5.1	Fire Alarm pull stations are installed at 1 200 mm from floor level (1 200 mm is maximum recommended height).									
C5.2	Fire alarms have integrated strobe lights.									
C5.3	Evacuation procedures showing building layout and routes are posted throughout the building. Framed plans with text are mounted at 1 700 mm from the floor (maximum 1 000 mm recommended). Floor plans and font sizes are too small to be legible to most users. Evacuation routes are not identified on the plans. Locations are not referenced on plans posted in different areas.	C7, C8	See also comments under C4.1 above. A building orientation/directional map should be provided in the lobby that clearly identifies evacuation routes throughout the building. New evacuation plans and procedures should be produced and posted at accessible heights throughout the complex.	Throughout	\$1,000	8	budget allowance for design, production and posting of evacuation signs only included here (see C4.1 above for orientation plan)	\$8,000		

C5.4	Fire extinguishers cabinets are all installed at 370 mm from floor (latches and extinguishers are located within acceptable height range) and most are in recessed cabinets.	C9, C910, C11								
C5.5.	Automated External Defibrillator (AED) cabinet in main lobby is marked "trained staff only" and set at 1 600 mm from floor (maximum 1 200 mm to opening latch recommended). At the time of the audit display panels were obscuring this cabinet. On upper level AED cabinet is set at 1 530 mm above floor, and directly above fire extinguisher cabinet (without any notice of use being restricted to trained personnel).	B20, C11	Relocate/re-install AED cabinets to accessible height. Determine whether limiting access to trained staff is acceptable.	Upper and lower lobbies	\$1,000	2		\$2,000		
C5.6	Emergency exits are available throughout the complex, and are marked with illuminated red lettered sign faces.		Consider replacing red exit sign faces with new green pictograph type.							
							Subtotal	\$ 10,000	\$ -	\$ -

		DI :						Budg	et Allowance	(\$)
Ref#	Accessibility Issue	Photo Ref	Recommendation(s)	Location(s)	Cost/unit	# units	Additional Comment	P1 Short Term	P2 Medium Term	P3 Long Term
C 6.0	PUBLIC AMENITIES (TELEP	HONES,	DRINKING FOUNTAINS	ETC.)						
C6.1	Public pay phones set at two different heights (one accessible) are available in the lobby.	C12								
C6.2	Bottle fill stations (not water fountains) are provided at an accessible height, however a wooden step has been placed beneath one in the lobby (presumably to help children to access) which could be in the way for users of wheeled mobility aids.	C13	Move the wooden step out of the way - it can be put into place when children need to use it.	Lobby			Maintenance			
C6.3	An ATM machine is located in the lobby adjacent to the public telephones.	C12								
C6.4	Vending machines in lobby are accessible with coin slot at 1 200 mm from floor level and clear maneuvering space in front.	C14								
							Subtotal	\$ -	\$ -	\$ -

 Priority Totals
 \$ 47,000
 \$ - \$

 SECTION C TOTAL
 \$ 47,000

4.4 Section D: Special Facilities, Spaces and Environments

D 1.0	OVERVIEW
D1.1	This section covers the major recreation areas found in the Multiplex including two ice rinks, a gymnasium, a fitness room, a meeting room, a canteen/cafeteria, and
	a gymnastics room (operated by the Yellowknife Gymnastics Club). Accessibility issues vary in the different facilities.

							Bud	get Allowance	e (\$)	
Ref#	Accessibility Issue	Photo	Recommendation(s)	Location(s)	Cost/unit	# units	Additional Comment	P1	P2	Р3
RCI π	Accessionity issue	111000	Recommendation(3)	Location(3)	costy unit	# utilits	Comment	Short Term	Medium Term	Long Term
D 2.0	ASSEMBLY AREAS, ACTIVIT	TY ROOM	MS, AND MEETING AREA	AS						
General										
D2.1	PSAV meeting room is located on second level. Both can be reached by stairs or elevator. The PSAV room is clearly visible from lower level of lobby and opens onto an assembly area that also provides access to ice rink viewing areas and concession.	B3, C3	See comments under C4.1							
D2.2	Furnishings in PSAV meeting room rooms are moveable.	D1								
D2.4	Whiteboards in the PSAV meeting room are mounted vertically with lower edge set at 900 mm from floor.	D1								
D2.5	There are no assistive listening devices installed in the meeting room.		Provide a portable assistive listening device, or a hearing loop system that can be made available on request.	Throughout	\$2,500	1			\$2,500	
	•			1	1	ı	Subtotal	\$ -	\$ 2,500	\$ -

Dof #	Accessibility Issue Ph	Photo Recommendation(s)	Location(s)	Cost/unit	#aita	Additional	Bud P1	get Allowand P2	e (\$) P3	
Ref#	Accessibility issue	PHOLO	Recommendation(s)	LOCATION(S)	Cost/unit	# units	Comment	Short Term	Medium Term	Long Term
D 3.0	KITCHENS, CAFETERIAS AN	ND DININ	G AREAS							
General	A public concession is located or	n the seco	nd level with an eating are	a overlooking the	ice rinks.					
D3.1	The area was locked at the time of the audit, but clearly visible through the glazed folding partition. Public counters all appeared to be higher than 1 m from floor level (865 mm maximum recommended). No countertops or serving devices would be accessible to users in a seated position.	D2, D3, D4	In the long term replace countertops. In the short term there is a lowered section of counter that acts as a gate to kitchen area that can be used.							\$30,000
D3.2	Tables with attached seats are provided, and it appears that the ends of some of the tables might allow for a wheelchair user.	D3	See comments under B3.7.							
D3.3	Typically access into this area is through a set of double doors that is not equipped with power assisted opening device.	D2	See comments under B5.1. All of the individual public facilities in the multiplex should be treated as entrances and equipped with power assisted door openers.	Concession	\$7,500	1			\$7,500	

D3.4	The working kitchen area does not appear to have any provisions for staff with any type of disability.						
	,			Subtotal	\$ -	\$7,500	\$ 30,000

									get Allowanc	
Ref#	Accessibility Issue	Photo	Recommendation(s)	Location(s)	Cost/unit	# units	Additional Comment	P1	P2	Р3
	,		. ,					Short	Medium	Long
D 4.0	OFFICE ENVIRONMENTS							Term	Term	Term
General	There is one main office with	multiple wo	rkstations.							
D4.1	Main office is set up with moveable standard office furnishings.	D5	Furnishings could be revised to improve accessibility. A City policy should be developed to address how future upgrades and staff furniture procurement can take accessibility into consideration.							
							Subtotal	\$ -	\$ -	\$ -

								Budget Allowance (\$)			
Ref#	Accessibility Issue	Photo	Recommendation(s)	Location(s)	Cost/unit	# units	Additional Comment	P1	P2	Р3	
								Short Term	Medium Term	Long Term	
D 5.0	SPORT / RECREATION ARE	AS									
General											
D5.1	Arena viewing areas available on main and second floor levels to two ice rinks (Shorty Brown Rink and Ed Jeske rink). Bleacher seating on main level can be reached by stairs with contrasting treads and handrails. On the second level viewing windows with the sill at 1 090 mm from (maximum 760 mm recommended) floor level provide views into both rinks. There is provision for two to three wheelchairs in the spectator seating/bleacher area. Additional access to bleacher seating is via doors/vestibules with no provision for disabilities.	D6, D7, D7a, D8, D9, D10	Replace viewing windows to provide accessible viewing from upper lobby areas.	Upper level arenas and concession area	\$5,000	3			\$15,000		
D5.2	Doors to ice rink viewing areas and athlete areas have lever handles only, with no power assist openers.	D10	See comments under B5.1.								

D5.3	Corridor running around the perimeter of the ice surface provides access to ice surface, changing rooms and player boxes. Portion of corridor providing access to ice surface and changing rooms is 1 770 mm wide (1 200 mm recommended), with occasional cabinets protruding 300 mm (maximum 100 mm recommended).	D11						
D5.5	Level threshold provides access to ice surface at perimeter gates.	D12						
D5.6	Access to boxes for players, timekeepers, referees or other support members along perimeter corridor is limited to 600 mm width (minimum 1 200 recommended), and gate opening is only 520 mm (910 mm minimum recommended).	D13, D14	Major renovations would be required to provide accessible access from the perimeter corridor. Alternate access points for ice surface users should be identified and modifications to boxes made.	Arenas (2)	\$4,000	4		\$16,000
D5.7	Fixed benches are installed in the boxes (removable benches recommended to provide room to manoeuver sledges). A small sill creates a small obstacle for accessing the ice surface from the players box.	D15	Replace some fixed benches in boxes with a moveable type to allow for sledges.	Arenas (2)	\$1,500	4	\$6,000	

D5.8	Gym allows for a wide range of activities, but any fixed sports equipment such as basketball hoops should be adjustable to lower heights.	D21	In future replace existing equipment, but in the meantime have alternative portable equipment available.					
D5.9	Fitness centre equipment is tightly fit into the available space.	D21	Rearrange equipment to provide maneuvering space, and consider equipment selections that would be suited to persons with disabilities in future.					
		•			Subtotal	\$6,000	\$15,000	\$16,000

								Budget Allowance (\$)			
Ref#	Accessibility Issue	Photo	Recommendation(s)	Location(s)	Cost/unit	# units	Additional Comment	P1	P2	Р3	
								Short Term	Medium Term	Long Term	
D 6.0	DRESSING AND CHANGE R	OOMS									
General											
D6.1	Doors to change rooms in the ice rink/arenas are not identified as barrier free. Doors to change rooms in gym are identified as barrier free.	D16	When modifications are completed to make change rooms more accessible, change the signs. See also comments under C4.1.	Change rooms	\$500	6			\$3,000		
D6.2	Benches and clothes hooks in arena change rooms are located in large open areas. Clothes hooks are mounted 1 600 mm from floor level (maximum 1 200 mm recommended).	D17	Add lower height clothing hooks along at least one wall.	Change rooms	\$500	6		\$3,000			
D6.3	Washrooms and showers are adjacent to change area through wide, doorless opening.	D18									

In arena changing rooms group shower stalls have sills that must be stepped over to enter, and no private shower area where assistance could be provided by someone of another gender. In gym changing rooms showers do not have sills, and one provides a self-contained change/shower area, although the clothes hooks are set too high at about 1 500 mm from floor level.	D19, D20	When building undergoes major renovations, redesign at least one arena change room to provide selfcontained change/shower area. Add a lower clothes hook in self contained stalls.	Change rooms	\$25,000	1	Cultural	÷ 2 000	6.2.000	\$25,000
						Subtotal	\$ 3,000	\$ 3,000	\$ 25,000

 Priority Totals
 \$ 9,000
 \$ 28,000
 \$ 71,000

 SECTION D TOTAL
 \$108,000

Appendix A

Photographs: Exterior Environment



A1 Freestanding Building Identification Sign



A2 Gymnastics Club sign in window



A3 Main entrance drive-through



A4 Barrier free parking stalls



A5 Pedestrian crossing route



A6 Main entrance doors



A7 Curb ramp (typical)



A8 concrete islands in parking lot



A9 barricades and planter on paved courtyard in front of Multiplex

2

Appendix B

Photographs: Interior Environment



B1 Main entrance doors




B2 Vestibule – double sliding doors



B3 Main/lower level lobby



B1a power door control



B2a Vestibule door and door mat



B4 Main lobby showing door to Gymnastic Club and perimeter furniture

May 2018



B5 Reception counter




B5b Reception counter notice (typical)



B6 Bulletin board in lobby (typical)



B5a Reception –information and payment window



B5c Reception counter notice (typical)



B7 Bulletin board in lobby (typical) and fire alarm at top right.



B8 Furnishings in lobby (typical)



B9 NOT USED



B10 Furnishings and vending machines in lobby



B11 Entrance to gym from lobby, and stairs to upper level.



B12 entrance to main washroom from lobby (typical). Note also fire extinguisher




B13 Entrance to Gymnastics Club from lobby.



B14 Lobby next to reception – elevator to left, entrance to Shorty Brown Arena to right.




B15 Door hardware and vision panels



B16 main stairway from lower to upper lobby area



B17 Main stairway from top



B18 Main stairway from top



B18 Main stairway handrails and contrasting strips on treads



B19 Elevator



B19b Elevator controls



B21 Doorless entry to male washroom with signage at upper right behind vending machines.



B19a Elevator car interior



B20 AED Cabinet to left of washroom entry.



B22 public washroom counters, mirrors, and accessories.



B23 public washroom counter, mirrors and accessories



B24 wall mounted dispensers and garbage



B25 wall mounted hand dryer



B26 female washroom stalls



B27 female washroom accessible stall




B28 door to accessible toilet stall

Appendix C

Photographs: Building Systems, Controls and Communications

Section C: Building Systems, Controls and Communications Barrier Removal Action Plan Photos



C1 PSAV meeting room light switch to left of doors



C2 Elevator to left and doors to upper arena viewing area and concession.



C3 Entrance to PSAV meeting room on second floor.



C4 Exit doors leading into upper lobby from arena viewing area.

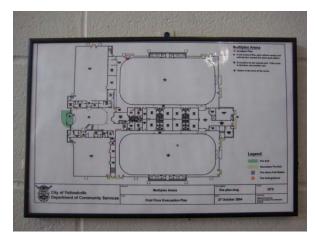


C5 Exit doors leading to exterior from arena.



C6 decals on main entrance door

Section C: Building Systems, Controls and Communications Barrier Removal Action Plan Photos



C7 Building orientation and evacuation plan



C8 Building orientation and evacuation plan mounted in lobby (typical)



C9 Fire extinguisher cabinet (typical)



C10 ID Fire extinguisher cabinet (typical)



C11 AED cabinet in upper lobby.



C12 public telephones, ATM, and bulletin boards main lobby

May 2018

Section C: Building Systems, Controls and Communications Barrier Removal Action Plan Photos



C13 water fill station lobby main floor



C14 vending machines lobby main floor

Appendix D

Photographs: Special Facilities, Spaces and Environments




D1 PSAV meeting room interior.



D2 Concession on upper level.



D3 Concession eating area with views into arena



D4 Concession serving counter



D5 Office, main floor



D6 Spectator viewing area, main floor arena




D7 Spectator viewing area second level.



D7a Spectator viewing area second level.



D8 Access to bleachers from upper level arena lobby/gathering area



D9 Bleachers in upper level arena viewing area




D10 upper level lobby/gather area with views into arena below



D11 ice access door and one side of perimeter corridor (typical)



D12 access to ice surface



D14 player box in arena (typical)



D16 Change room door (typical)



D13 perimeter corridor with access to player boxes



D15 ID access gate from players box to ice surface (typical)



D17 Change room benches and clothes hooks (typical)



D18 washroom connected to change room (typical)



D19 group shower stall (arena)



D21 Gym and fitness room above



D20 self-contained shower stall (gym)



Barrier Removal Action Plan Yellowknife Fieldhouse

Final Report June 6, 2018

Prepared for: City of Yellowknife Prepared by: Ann Peters Planning and Dillon Consulting Limited



Table of Contents

1	Intr	oduction	3
	1.1	Audit Process	
	1.2	Establishing Priorities	
2	Bud	get Summary	
3		ility Information	
_	3.1	Site Plan	
	3.3	Floor Plans	
4	Barı	rier Removal Actions	8
	4.1	Section A: Exterior Environments	
	4.2	Section B: Interior Environments	
	4.3	Section C: Building Systems, Controls and Communications	
	4.4	Section D: Special Facilities, Spaces and Environments	
		Section 5. Special radinates, Spaces and Environments infinition	

APPENDICES

- A. Photographs Exterior Environment
- B. Photographs Interior Environment
- C. Photographs Building Systems, Controls and Communications
- D. Photographs Special Facilities, Spaces and Environments

1 Introduction

The overall goal of this accessibility audit is to assist the City of Yellowknife with identifying actions that will improve the level of accessibility for users with a broad range of abilities. This barrier removal action plan identifies work and upgrades required to make the **Yellowknife Fieldhouse** accessible, meeting the needs of all building users from a 'cross-disability' perspective.

1.1 Audit Process

This accessibility audit examined building conditions on May 18, 2018. Accessibility was evaluated using criteria from several sources including: the Ontario Building Code (OBC 2012 Section 3.8 including amendments for 2015); the Canadian Standards Association "Accessible Design for the Built Environment" (B561-12 revised 2015); the AODA's Integrated Accessibility Standards Regulations (IASR) "Design of Public Space Standards" (Part IV.1 Accessibility Standards for the Built Environment), and recognized best practices including the City of Calgary's Access Design Standards 2016.

1.2 Establishing Priorities

Priorities for barrier removal are identified (based on the consultant's professional opinion and experience, as well as principles adopted by other Canadian cities including Calgary Alberta and Hamilton Ontario) using the following rating scale:

Priority 1 Short Term

Items giving immediate concern for safety, or a significant barrier that requires prompt attention (generally relates to a building code issue) OR actions that have minor cost implications (e.g. temporary obstructions or maintenance issues). Recommended time period for implementation 0 to 2 years.

Priority 2 Medium Term

Essential items required to provide an acceptable level of access. Generally relates to actions that need to be implemented as soon as practical, but recognizing some advance planning will be required. Recommended time period for implementation 3 to 6 years.

Priority 3 Long Term

Items of best practice (e.g. Guidelines and CSA) and/or to be implemented when relevant area/element of the building is renovated or upgraded. Generally refers to actions that require significant alterations or construction costs that need to be planned well in advance. It should be noted that accessibility standards are evolving, and future requirements may differ from current best practice. Recommended time period for implementation 7 to 10 years.

The priority rating scale used is designed to be used as a framework only, to assist with decision making. It should not be used as a rigid tool, recognizing that priorities can be very subjective in nature. In addition, removing one type of barrier may be a high priority for one type of disability, may not be as high a priority for another type.

Accessibility design guidelines developed by other Canadian Cities have adopted guiding principles to help determine priorities. The City of Yellowknife should consider developing a guiding policy or guidelines considering the recommendations for removing barriers included in

this audit of an existing building. Such guidelines should be followed when planning and designing new facilities to avoid the need for costly renovations in future.

2 Budget Summary

Budget allowances for recommended actions consider capital costs (for betterments). Where actions can be accomplished through maintenance costs may not be identified.


Section	Priority 1 Short- Term	Priority 2 Medium- term	Priority 3 Long-term	Total
A. Exterior Environments	\$4,200	\$15,000	\$25,000	\$44,200
B. Interior Environments	\$22,000	\$-	\$20,000	\$42,000
C. Building Systems, Controls				
& Communications	\$33,000	\$-	\$-	\$33,000
D. Special Facilities, Spaces &				
Environments	\$6,100	\$-	\$16,000	\$22,100
Total Cost All Sections	\$65,300	\$15,000	\$61,000	\$141,300

Budgets identified for Priority 3 actions represent allowances for additional design and construction betterments only, as it is intended that improvements be incorporated into other planned construction projects.

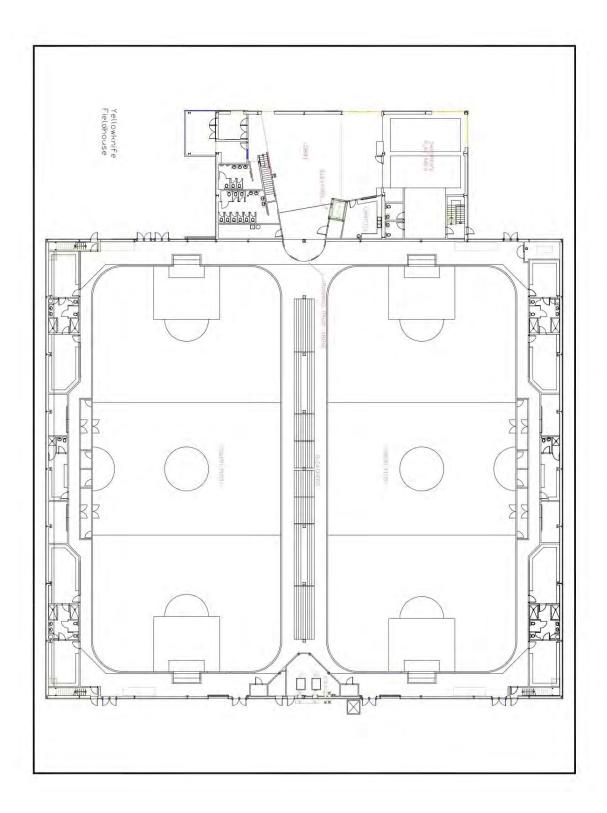
3 Facility Information

The fieldhouse was constructed in 2009/2010 and is located at 45 Kam Lake Road. The facility houses two soccer pitches, a walking track, an indoor children's play area, a climbing wall, and space used by the Royal Canadian Air Cadet Squadron.

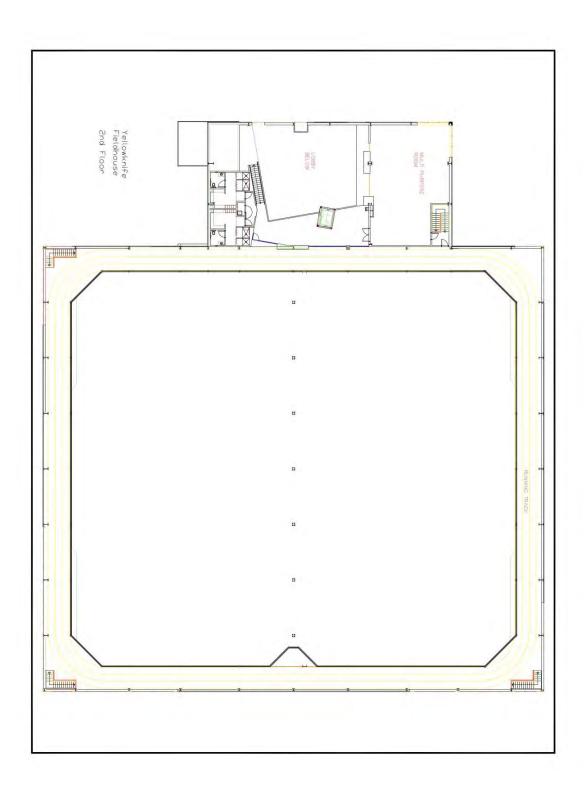
3.1 Site Plan



3.3 Floor Plans



6



4 Barrier Removal Actions

Recommendations for actions the City can take to improve accessibility in this facility are organized into four sections:

Section A: Exterior Environments Section B: Interior Environments

Section C: Building Systems, Controls and Communications Section D: Special Facilities, Spaces and Environments

In each section a description of issues observed during the audit is provided, along with recommended actions for removing barriers and addressing any accessibility issues identified. Unit costs for removing barriers are provided for specific building elements, and these were used to establish a budget for each section and the building as a whole. Priorities are also provided for each recommended action. Note that action priorities are indicated by shading in the following tables, as not all actions have an associated capital cost.

4.1 Section A: Exterior Environments

1	A 1.0	OVERVIEW
/	41.1	Key elements reviewed in this section include parking, pedestrian circulation routes, site furnishings, building identification and directional signs. The facility was
		audited in summer daylight conditions. Major barriers are a lack of accessible seating or rest areas along pedestrian circulation routes

							Additional	Budget Allowance (\$)			
Ref#	Accessibility Issue	Photo	Recommendation(s)	Location(s)	Cost/unit	# units	Comment	P1 Short Term	P2 Medium Term	P3 Long Term	
A 2.0	SITE AND BUILDING SIGNAGE							161111	761111	101111	
General comments	In part because this is a small co	mmunity,	and the fact that this is a la	rge building, the	sign is not th	e primary n	neans of identifyi	ng or locating	this facility.		
A2.1	An illuminated building identification sign is located on the main face of the building. The sign includes fixed lettering with large contrasting lettering, a corporate sponsor logo, and a programmed LED sign with changing information.	A1, A2									
A2.2	Information about the fieldhouse hours is printed on the glazed entrance doors. In different illumination conditions the lack of contrast and glare make this information difficult to read (by any one).	B1	Replace the information on the doors with lettering meeting accessible design standards. Alternatively provide a new sign on the building.	Main entrance	\$ 1,200	1		\$ 1,200			
	I	ı	1		1	1	Subtotal	\$ 1,200	\$ -	\$ -	

	Accessibility Issue PUBLIC TRANSPORTATION - TRAI	Photo Recommendation(s) ANSIT STOPS & SHELTERS				A 1.100	Budget Allowance (\$)			
Ref #				Location(s)	Cost/unit	# units	Additional Comment	P1 Short Term	P2 Medium Term	P3 Long Term
General comments	There is a public transit route ald	ong Kam L	ake Road, Yellowknife Acc	essible Transit (Y	ATS) buses car	n pull up to	the main entrance	2.		
A3.1	The closest bus stop is approximately 300 m from the main entrance. Vehicle access to main entry allows for YATS buses to lower ramp to pavement.	A6	When revising bus routes in future consider locating a transit stop close to the main entrance.				Cost not directly related to this facility.			
	,		1		1		Subtotal	\$ -	\$ -	\$ -

								Bud	get Allowanc	ce (\$)	
Ref#	Accessibility Issue	Photo	Recommendation(s)	Location(s)	Cost/unit	# units	Additional Comment	P1 Short Term	P2 Medium Term	P3 Long Term	
A 4.0	PARKING & PASSENGER LOADING										
General comments	Accessible parking is available ap	oproximate	ely 30m from the main entra	ance door (withi	n 50 m recon	nmended).					
A4.1	Three accessible parking stalls are identified with markings on pavement, and signs. Parking stalls are 2.6 to 2.7 m wide (minimum 2.4m recommended) and 6.0 m in length.	A3									
A4.2	There is a curb cut adjacent to the accessible parking area leading to a paved path of travel to the main building entrance, however the location of the curb cut is not immediately apparent (marked with two "no parking" signs). No accessible aisle is incorporated into the accessible parking area, and the path of travel requires people to pass behind other vehicles.	A3, A4	Reconfigure the accessible parking area to provide accessible aisles that allow users to pass in front of parking spaces, and not behind them.	Parking area	\$25,000	1				\$ 25,000	
	1	1	1		<u> </u>		Subtotal	\$ -	\$ -	\$ 25,000	

						A 1 150	Budget Allowance (\$)			
Ref#	Accessibility Issue	Photo	Recommendation(s)	Location(s)	Cost/unit	# units	Additional Comment	P1 Short Term	P2 Medium Term	P3 Long Term
A 5.0	EXTERIOR PEDESTRIAN ROUTES									
General comments										
A5.1	Concrete public sidewalks are provided from the street into the parking area. Crossover routes are not marked (where pedestrians need to cross vehicle travel routes in the parking area).	A6	Add pavement markings and raised or textured pavement to provide safe pedestrian crossover routes.	Parking lot	\$15,000	1			\$ 15,000	
A5.2	Curb ramps are provided where sidewalk is accessed to enter the building, or to transition to parking pavement or travel routes.	A4, A5, A6								
	1	I	1	ı	1	ı	Subtotal	\$ -	\$ 15,000	\$ -

								Budget Allowance (\$)				
Ref#	Accessibility Issue	Photo	Recommendation(s)	Location(s)	Cost/unit	# units	Additional Comment	P1 Short Term	P2 Medium Term	P3 Long Term		
A 6.0	EXTERIOR RAMPS											
A6.1	Building is set at grade - no e	exterior ramp	is required to main entrar	ice.								

								Buc	Budget Allowance (\$)			
Ref#	Accessibility Issue	Photo	Recommendation(s)	Location(s)	Cost/unit	# units	Additional Comment	P1	P2	Р3		
								Short Term	Medium Term	Long Term		
A 7.0	EXTERIOR STAIRS & S	STEPS										
A7.1	Building is set at grade - n	o exterior stairs	required to reach main en	trance.								

						Additional	Bud	get Allowanc	e (\$)	
Ref#	Accessibility Issue	Photo	Recommendation(s)	Location(s)	Cost/unit	# units	Additional Comment	P1 Short Term	P2 Medium Term	P3 Long Term
A 8.0	EXTERIOR AMENITIES & ST	REET FL	JRNITURE							
General comments	There are no exterior amenities	such as se	ating or landscaped ameni	ty areas.						
A8.1	There are no benches where a person who tires easily could stop if arriving from the far end of the parking lot, or the street. There are a number of concrete 'barricades' placed on islands in the parking area, and something that may be a planter box.	A3, A6	Provide suitable benches along pedestrian access sidewalk, and outside the building.	Along sidewalk from Kam Lake Road, and in front of building.	\$ 1,500	2		\$ 3,000		
	1	1		1			Subtotal	\$ 3,000	\$ -	\$ -

Priority Totals

SECTION A TOTAL

\$ 4,200

\$ 44,200

\$ 15,000

\$ 25,000

Yellowknife Fieldhouse BRAP 14 June 6, 2018

4.2 Section B: Interior Environments

В 1.	0	OVERVIEW
В 1.	1	This section covers public interior areas including layouts, circulation, doors and finishes (for special sports and meeting areas see Section D).

							A alalisia a a l	Bud	get Allowance	e (\$)
Ref#	Accessibility Issue	Photo	Recommendation(s)	Location(s)	Cost/unit	# units	Additional Comment	P1 Short Term	P2 Medium Term	P3 Long Term
B 2.0	BUILDING ENTRANCES									
General comments										
B2.1	One entrance door is identified and fitted with an automatic opening device which was functional at the time of the audit (from both the inside and outside).	B1								
B2.2	Large vestibule has a set of double doors and a single door with and automatic opening device. The door has a clear opening of 1 680 mm, 2 m in height.	B2, B2a								
L	1		1	•	1		Subtotal	\$ -	\$ -	\$ -

							Additional	Bud	get Allowance	e (\$)
Ref#	Accessibility Issue	Photo	Recommendation(s)	Location(s)	Cost/unit	# units	Comment	P1 Short Term	P2 Medium Term	P3 Long Term
B 3.0	MAIN RECEPTION AREAS A	ND LOBE	BIES							
General comments	Area is generally open with furni	shings and	l equipment around perime	ter.						
B3.1	The flooring in the lobby area is non slip, low glare type.	B3, B3a, B3b								
B3.2	The entire reception counter surface is at 1 080 mm from floor level (maximum 865 recommended) with no knee space available (minimum 630 recommended).	B4, B4a	The reception station is freestanding and should be modified or replaced to provide an accessible public counter.	Lobby	\$7,000	1		\$ 7,000		
В3.3	Large flexi-pass sign board is mounted on the front of the reception counter (between floor level and counter at 1 080 mm). Schedule boards for each different recreation facility in the fieldhouse (soccer field, walking track, play room, climbing club) are located adjacent to entrances. Climbing club sign is mounted at 1 430 mm from floor level (1 100 mm maximum recommended).	B4, B6	Re-locate all information signs to accessible heights.	Lobby		Multiple		\$ 1,500		
	<u>l</u>	<u> </u>	<u>I</u>	I	ı	I	Subtotal	\$ 8,500	\$ -	\$ -

							Additional	Budget Allowance (\$)			
Ref#	Accessibility Issue	Photo	Recommendation(s)	Location(s)	Cost/unit	# units	Comment	P1 Short Term	P2 Medium Term	P3 Long Term	
B 4.0	INTERIOR CIRCULATION RO	DUTES A	ND CORRIDORS								
General comments	All recreation areas are accessed	from ope	n lobby areas on the main lo	evel and second	level, with no	o corridors.					
B4.1	Areas are generally open, however with the addition of the climbing wall the travel route to the play area has narrowed. Strollers were parked along the perimeter the day of the audit.	B3, B3a, B3b	Relocate the strollers to reduce congestion along the route to the playground, and around the concession table area.	Lobby			Maintenance				
	'	1	,		•	•	Subtotal	\$ -	\$ -	\$ -	

							Additional	Bud	get Allowance	e (\$)
Ref#	Accessibility Issue	Photo	Recommendation(s)	Location(s)	Cost/unit	# units	Comment	P1 Short Term	P2 Medium Term	P3 Long Term
B 5.0	INTERIOR DOORS AND DOO	DRWAYS								
B5.1	The public entrance to field area is doorless (as recommended), providing easy access to the view area.	B3a, D7								
B5.2	The door to the climbing club has an upper glazed panel that not allow viewing from a seated position.	В6	Consider replacing door to provide upper and lower viewing panels.	Lobby						
B5.3	Doorless access to washrooms from lobby is provided with a short corridor are 1 200 mm wide (minimum 1 100 mm recommended).	B14								
B5.4	Doors to field change rooms and play room washrooms are solid.	B9, B9a, b, B20								
B5.5	Door to walking track on second level operates with a card swipe device. Instructions for use are posted, but it is difficult to see the device because it is surrounded by notices. The device is set at 1 200mm above floor level (maximum 1 000 mm recommended). The door is not equipped with a power assisted opener.	B8	Remove notices and posters from around the door swipe so that it is clearly visible. Have device lowered to a more accessible height. A power assist opener should be provided.	Upper lobby			Maintenance only required for poster removal.	\$ 10,000		
		I	I	1	I		Subtotal	\$ 10,000	\$ -	\$ -

								Buc	lget Allowance	: (\$)
Ref#	Accessibility Issue	Photo	Recommendation(s)	Location(s)	Cost/unit	# units	Additional Comment	P1 Short Term	P2 Medium Term	P3 Long Term
B 6.0	INTERIOR RAMPS									
General	There are no interior ramps									

							ا م ما ما نامانه ۸	Bud	get Allowance	e (\$)
Ref#	Accessibility Issue	Photo	Recommendation(s)	Location(s)	Cost/unit	# units	Additional Comment	P1 Short Term	P2 Medium Term	P3 Long Term
B 7.0	INTERIOR STAIRS & STEPS									
General	Stairs to second level are located	d near ent	rance doors.							
B7.1	Contrasting strips are installed on stair treads.	B10								
B7.2	No tactile transition strip provided at top of stairs.	B11	Install a tactile transition strip at top of stairs.	Upper lobby	\$ 1,500	1		\$ 1,500		
B7.3	Handrails provided on both sides with extensions at top and bottom. Grasping dimension is approximately 40 mm (30 mm to 43 mm recommended), and railing is set at 920 mm (920 recommended height).	B10		Lobby						
		•	•				Subtotal	\$ 1,500	\$ -	\$ -

							Additional	Bud	lget Allowance	e (\$)
Ref#	Accessibility Issue	Photo	Recommendation(s)	Location(s)	Cost/unit	# units	Comment	P1 Short Term	P2 Medium Term	P3 Long Term
B 8.0	ELEVATORS, LIFTS, ESCAL	ATORS								
General comments										
B8.1	The call button is located on the wall to the right of the elevator and the bottom of the panel is at 1 000 mm from floor level. (recommended height of the button is 1 000 mm +/- 50 mm). No elevator signs including tactile indicators are mounted at accessible height.	B12	Signs with large letters and numbers and tactile elements should be added on both sides of the elevator door opening.	Lobby	\$ 400	2		\$ 800		
B8.2	The interior of the car is fitted with grab bars. At the time of the audit padded wall protectors were in place that covered the grab bars. Controls are set at acceptable height, and have tactile indicators.	B13, B13a	Wall protectors should be removed whenever they are not actively in use.				Maintenance			
	,	1	•	•			Subtotal	\$ 800	\$ -	\$ -

							Additional	Bud	lget Allowanc	e (\$)
Ref#	Accessibility Issue	Photo	Recommendation(s)	Location(s)	Cost/unit	# units	Comment	P1 Short Term	P2 Medium Term	P3 Long Term
B 9.0	WASHROOM FACILITIES				<u> </u>					
General	Public washrooms are located or	n main lev	el. Separate washrooms are	e available in the	e children's pl	ay area, and	d in conjunction	with change ro	ooms.	
B9.1	Countertops are at 806 mm above floor level (865 mm max. recommended) with knee space of 730 mm under (685 to 734 mm recommended).	B15, B21								
B9.2	Paper towel dispensers mounted at 1 360 mm from floor level (1 000 mm maximum recommended).	B15	Relocate paper towel dispensers.	throughout	\$ 200	6		\$ 1,200		
B9.3	One of nine stalls in main female washroom is accessible, and one of three stalls in the male washroom. Barrier free stall 1 500 x 1 600 mm (minimum required by code at the time of design, but 1 700 to 1 800 mm preferred). Door opening 860 mm exceeds recommended 800 mm.	B16, B17	When washroom renovations are done in future; investigate potential to install a larger accessible stall, or a stall incorporating a handwashing station.	Main floor washrooms						
B9.4	Washrooms in children's play area are not accessible, but there is adequate space to provide accessible features		Add grab bars, lower wall mounted accessories, provide tilted mirrors.	Play area	\$10,000	2				\$20,000
							Subtotal	\$ 1,200	\$ -	\$ 20,000

 Priority Totals
 \$ 22,000
 \$ \$ 20,000

 SECTION B TOTAL
 \$ 42,000

4.3 Section C: Building Systems, Controls and Communications

C 1.0	OVERVIEW
C1.1	This section covers systems and controls found throughout the building.

	<u> </u>				# units	s Additional	Budget Allowance (\$)			
Ref#		Photo	Recommendation(s)	Location(s)	Cost/unit	# units	Comment	P1 Short Term	P2 Medium Term	P3 Long Term
C 2.0	EXTERIOR LIGHTING									
General										
C2.1	Lighting levels were not checked (audit completed during daylight hours).									
C2.1	The exterior parking lot is illuminated, and there are exterior lights mounted on the building perimeter, and in the canopy over the main entrance.	A1								
	1	1	•	•	1		Subtotal	\$ -	\$ -	\$ -

						# units	s Additional	Budget Allowance (\$)			
Ref#	Accessibility Issue	Photo	Recommendation(s)	Location(s)	Cost/unit	# units	Comment	P1 Short Term	P2 Medium Term	P3 Long Term	
C 3.0	INTERIOR LIGHTING										
General	Lighting levels were not measure	ed.									
C3.1	Lighting in lobby is provided by overhead lighting controlled by staff. Natural light available during daylight hours.										
C3.2	Lighting in public washrooms and change rooms are controlled by motion sensors (automatic lighting controls are recommended for accessibility).										
<u> </u>	1	1	1	_1			Subtotal	\$ -	\$ -	\$ -	

								Bud	get Allowance	e (\$)
Ref#	Accessibility Issue	Photo	Recommendation(s)	Location(s)	Cost/unit	# units	Additional Comment	P1 Short Term	P2 Medium Term	P3 Long Term
C 4.0	INTERIOR SIGNAGE AND W	AYFINDI	NG							
General	Orientation from the main lobby	is achieve	ed through visual clues more	than signs.						
C4.1	Room identification and directional signs are inconsistent and have limited accessible features.	B3	An accessible building orientation/directional map should be provided in the lobby near the entrance. Room identification signs should be added and wall mounted at a maximum height of 1 200 mm on the opening side of the doors to all major public use spaces. Alternatives may need to be considered where wall space does not allow - or at the doorless entry to the soccer pitches. Signs will need to be designed to include accessible features and symbols.	Lobby and throughout	\$ 25,000			\$ 25,000		
C4.3	Soccer field schedule mounted low on the wall with lower edge at 300mm and top of board at 1 700 mm (lower edge maximum 1 000 mm from floor level recommended).	C6								

C4.4	Walking track use information is provided with white lettering on glass partition adjacent to the door which is difficult to read in different lighting conditions. A separate printed page provides the schedule with lettering on a complex coloured background.	C5	Provide a new sign with accessible features that can be posted on the window or adjacent wall. Remove existing signs.	Upper lobby area adjacent to walking track.	\$ 2,000	1		\$ 2,000		
C4.5	Climbing wall information is not clearly legible and is mounted above 1 000 mm from floor level.		Relocate climbing club schedule information.				Maintenance			
L		ı	-	1		1	Subtotal	\$ 27,000	\$ -	\$.

						# units	Additional	Bud	get Allowance	e (\$)
Ref#	Accessibility Issue	Photo	Recommendation(s)	Location(s)	Cost/unit	# units	Comment	P1 Short Term	P2 Medium Term	P3 Long Term
C 5.0	EMERGENCY SYSTEMS AN	ID LIFE S	AFETY PROVISIONS							
General										
C5.1	Fire Alarm pull stations typically set at 1 350 mm from floor level (recommended maximum 1 200 mm from floor level).		Consider lowering pull stations as part of future major renovations.							
C5.2	Fire alarms have integrated strobe lights.									
C5.3	Evacuation procedures and plans are posted, but not easily understood or legible, particularly from a seated position. The evacuation plan in the lobby is set with the lower level of the frame at 1 570 mm from floor level, and an ATM machine is placed in front of it.	C1, B12	See also comments under C4.1 above. A building orientation/directional map should be provided in the lobby that clearly identifies evacuation routes throughout the building. New evacuation plans and procedures should be produced and posted at accessible heights throughout the complex.	Various	\$ 1,000	4	Budget allowance for design, production and posting of evacuation signs only included here (see C4.1 above for orientation plan).	\$ 4,000		
C5.4	Fire Extinguishers	C1								

C5.5.	Automated External Defibrillator (AED) is mounted at 1 350 mm from floor level (maximum 1 200 mm to opening latch recommended) and it is blocked/obstructed by moveable lost and found containers.	C1	Lower AED cabinet, and relocate lost and found containers to an area where they will not obstruct traffic or access to other devices.	\$ 1,000	2	Relocation of lost and found by maintenance.	\$ 2,000		
C5.6	Emergency exits are located throughout the complex, and are marked with illuminated red lettered sign faces.	C4	Consider replacing red exit sign faces with new green pictograph type.						
	,				1	Subtotal	\$ 6,000	\$ -	\$ _

						# units	Additional	Budget Allowance (\$)			
Ref#	Accessibility Issue	Photo	Recommendation(s)	Location(s)	Cost/unit	# units	Comment	P1 Short Term	P2 Medium Term	P3 Long Term	
C 6.0	PUBLIC AMENITIES (TELEP	HONES,	DRINKING FOUNTAINS	S ETC.)							
General											
C6.1	There are no public telephones in this building.										
C6.2	Water bottle fill station is located in lobby and mounted at an accessible height with no obstructions.	C3									
C6.3	Vending machines are accessible.	C2									
							Subtotal	\$ -	\$ -	\$ -	
							Priority Totals	\$ 33,000	\$ -	\$ -	
						S	ECTION C TOTAL	\$ 33,000			

4.4 Section D: Special Facilities, Spaces and Environments

D 1.0	OVERVIEW
D1.1	This section covers the major recreation areas found in the Fieldhouse including two soccer fields, a walking track, a climbing wall, and an indoor play area.
	Accessibility issues vary in the different facilities.

							Additional	Bud	get Allowance	e (\$)
Ref#	Accessibility Issue	Photo	Recommendation(s)	Location(s)	Cost/unit	# units	Comment	P1 Short Term	P2 Medium Term	P3 Long Term
D 2.0	ASSEMBLY AREAS, ACTIVIT	TY ROOM	IS, AND MEETING AREA	\S						
General comments	A children's play room.is located	on the ma	ain level and accessed from	the main lobby.	Cadets use a	large multi	purpose space o	n the second	floor.	
D2.1	Area is spacious and rubber flooring with ramped transition is installed around play equipment.	D1, B7	Discuss flooring with disabled users to confirm whether flooring impedes access by wheelchair users.							
D2.2	Playground equipment includes some ground level components. Equipment is in new condition.	D1, D2, D3	When replacing or upgrading play equipment in future consider including more accessible components and selecting components of suitable colours and contrast.				No budget allowance as equipment can be replaced as part of routine renewal.			
D2.3	Three tables in play room and have fixed seating, with no provision for wheelchairs. No seating available with backrests or arm rests.	D4	As furniture is upgraded over time, provide accessible seating and table options. In the short term provide one new table that provides a range of seating options.	play room	\$ 1,500	3		\$ 1,500		\$ 3,000

D2.4	Clothes cubbies and hooks are accessible.	D5						
D2.5	Large glazed window and glazed door between lobby and play room have sill at 690 mm from floor level (maximum 760 mm recommended), but they are blocked by moveable items.	В7	Maintain areas in front of viewing windows clear of obstructions.		Maintenance			
D2.6	The Cadet space was not visited as part of the audit, other than a look through the viewing panel in the door.							
					Subtotal	\$ 1,500	\$ -	\$ 3,000

	Accessibility Issue	Photo Recommendation(s) Lo				Additional	Budget Allowance (\$)			
Ref#			Recommendation(s)	Location(s)	Cost/unit	# units	Comment	P1 Short Term	P2 Medium Term	P3 Long Term
D 3.0	KITCHENS, CAFETERIAS AN	ND DININ	G AREAS							
General comments	Small concession area is located	in main lo	bby (see comments under E	33).						
D3.1	2 tables have fixed seating, with no provision for wheelchairs. No seating available with backrests or arm rests. Furnishings are in new condition.	B5, D6	As furniture is upgraded over time, provide accessible seating and table options. In the short term provide one new table that provides a range of seating options.	Concession area	\$ 1,500	2		\$ 1,500		\$ 1,500
D3.2	Kitchen was not accessed during audit.									
							Subtotal	\$ 1,500	\$ -	\$ 1,500

Ref#	Accessibility Issue	ssibility Issue Photo	Photo Recommendation(s)				Additional	Budget Allowance (\$)			
				Location(s)	Cost/unit	# units	Comment	P1 Short Term	P2 Medium Term	P3 Long Term	
D 4.0	OFFICE ENVIRONMENTS										
General comments	There is one enclosed office at male washroom.	the Fieldho	use for the facility operation	ns manager, loc	ated directly f	rom the lob	by next to the en	trance door,	and on the ro	ute to the	
D4.1	Main office is set up with moveable standard office furnishings.	D7	Furnishings could be revised to improve accessibility. A City policy should be developed to address how future upgrades and staff furniture procurement can take accessibility into consideration.								
							Subtotal	\$ -	\$ -	\$ -	

							Additional	Budget Allowance (\$)			
Ref#	Accessibility Issue	Photo	Recommendation(s)	Location(s)	Cost/unit	# units	Comment	P1 Short Term	P2 Medium Term	P3 Long Term	
D 5.0	SPORT / RECREATION ARE	AS									
General comments	Sports area in the fieldhouse conviewing areas are located in the		o soccer pitches/multiuse f	ields and a clim	bing gym on t	he main lev	el, and a walking	track on the	second level.	Spectator	
D5.1	Fieldhouse spectator viewing area has low level bleacher seating with no areas designated for wheelchair use. There are floor areas that could be suitable that are currently occupied by moveable items (garbage and recycling, play structure). Tables with fixed seating are also located in viewing areas.	D8, D9, D10	Revise locations of moveable items to provide at least two designated wheelchair locations. As furniture is upgraded over time, provide accessible seating and table options. In the short term provide one new table that provides a range of seating options.		\$ 1,500	2	Some relocation of existing items can be done by maintenance.	\$ 1,500		\$ 1,500	
D5.2	Corridors around perimeter of fields are generally unobstructed with clear width greater than recommended minimum 1 200 mm.	D11, D12									
D5.3	Access and transitions, gates to the sports fields provide adequate clearances, with minor transition obstructions. Player boxes have solid gates with fixed bench seating.	D13, D14, D15	Consider replacing some bench seating with moveable type to allow adjustments. Clear gates could also be considered to improve viewing from a seated position.				Redesign for improved accessibility when the building undergoes major mid-life renovations.				

D5.4	Climbing club area does not include any accessible features.	D11, B6	Discuss accessibility with Climbing Club to identify potential accommodations for different disabilities that can be coordinated with other safety requirements.					
D5.5	Walking track is accessible and useable by people with mobility aids.	D10						
					Subtotal	\$ 1.500	\$ -	\$ 1.500

Ref#	Accessibility Issue	Photo Recommend			Cost/unit	# units	Additional Comment	Budget Allowance (\$)		
			Recommendation(s)	Location(s)				P1 Short Term	P2 Medium Term	P3 Long Term
D 6.0	DRESSING AND CHANGE R	OOMS								
General comments	Change rooms are available from	the spor	ts field area and the upper l	evel running tra	ck.					
D6.1	Sports field change rooms are accessed through doors with no automatic opening provisions.	B9								
D6.2	Sports field change rooms are open with perimeter benches and clothes hooks at 1 300 mm from floor level (maximum 1 200 mm recommended).	D17	Add lower height clothing hooks along at least one wall.							
D6.3	Sports field change rooms have associated washroom and showers through a door with a push plate. The shower has a stall that would obstruct use by a person in a wheelchair.	B9c, B9d, D18	When building undergoes major renovations, redesign at least one change room to provide selfcontained change/shower area.							
D6.4	Walking/running track change rooms are accessed through doors with no automatic opening provisions.	B9b	see B5.6							
D6.5	Walking/running track change rooms include a locker and bench area, showers, and an enclosed toilet and sink room. Lockers are installed at two heights, and clothing hooks above the benches are set at 1 500 mm to 1 600 mm above floor level. The shower stall	D20, D21, D22, D23, D24	Add lower height clothing hooks or replace existing.	M and F upper change rooms	800	2		\$ 1,600		

	provides level transition, with transfer area complete with bench and privacy curtains. Shower head is adjustable.										
						Subtotal	\$ 1,600	\$ -	Ś	_	

Priority Totals \$ 6,100 \$ - \$ 6,000

SECTION D TOTAL \$ 22,100

Appendix A

Photographs: Exterior Environment



A1 Main façade and entrance canopy



A2 building identification sign on main façade.



A3 accessible parking stalls near main entrance



A4 access route to main entrance from accessible parking stalls



A5 curb ramp and signs marking access route



A6 parking lot and view of Kam Lake Road – note sidewalk and bus

Appendix B

Photographs: Interior Environment



B1 Main entrance doors, canopy with lighting, and sign to right of door



B2 Vestibule doors – note power operator for single door to right



B2a main entrance vestibule with view to outdoors



B3 lobby and reception desk with pass purchase information



B3a lobby looking into soccer pitch area



B3b overview of lobby with climbing club behind reception, and play room at back



B4 reception desk/counter from entrance



B5 seating and tables in main lobby next to concession



B7 entrance to indoor play area and viewing window to right of door



jB4a reception desk/counter



B6 Climbing Club entrance with schedule posted to right of door



B8 entrance to upper level walking track with card swipe device to right of door



B9 corridor around perimeter of soccer fields – walking track above



B9a Change room main level (typical)



B9b change room door upper level




B9c Door to adjoining washroom from main level change room.



B9d change room door upper level




B10 stairs from main lobby to upper lobby area



B12 Elevator main level lobby



B13a elevator controls



B11 stairs from upper lobby to main lobby



B13 elevator car interior




B14 doorless access to washroom main level to right of stairs (typical)



B15 washroom counters, sinks, mirrors and wall mounted accessories



B16 toilet stalls female washroom main level



B17 accessible toilet stall door main level female washroom



B18 accessible toilet stall main level female washroom showing grab bars



B19 toilet paper dispenser and refuse bin mounted in accessible toilet stall



B20 washroom in play area



B21 play are washroom with counter, sink, mirror, and wall mounted accessories

Appendix C

Photographs: Building Systems, Controls and Communications

Section C: Building Systems, Controls & Communications Barrier Removal Action Plan Photos



C1 AED cabinet in main lobby to the left of elevator.



C2 vending machines main level lobby



C3 water fill in main lobby area



C4 exit doors leading to exterior from soccer fields on main level



C5 information applied to glazed partition on upper level looking into walking track




C6 schedule board mounted at entrance to main level soccer fields

Appendix D

Photographs: Special Facilities, Spaces and Environments

Section D: Special Facilities, Spaces & Environments Barrier Removal Action Plan Photos



D1 play room on main level – note flooring and transition



D2 play equipment components



D3 play equipment components



D4 tables and seating in play room area with washroom to right



D5 ID and text



D6

Section D: Special Facilities, Spaces & Environments Barrier Removal Action Plan Photos



D7 office on main level adjacent to main entrance



D8 soccer field viewing area and perimeter glazing



D9 corridor at perimeter of soccer fields



D10 soccer field central spectator viewing area with bleachers



D11 corridor at perimeter of soccer fields



D12 corridor at perimeter of soccer fields

Section D: Special Facilities, Spaces & Environments Barrier Removal Action Plan Photos



D13 access gate/door to soccer fields



D14 detail access gate/door to soccer fields



D15 gate from players box to soccer field (typical)



D16 climbing wall visible from main lobby



D17 soccer field change room (typical)



D18 shower stall in washrooms connected to soccer field change rooms (typical

Section D: Special Facilities, Spaces & Environments Barrier Removal Action Plan Photos



D19 door and glazed partition to walking track in upper level lobby area.



D21 toilet room inside change rooms upper level



D23 mirror, shelf and change table in upper level change room



D20 shower stall in upper level change room (typical)



D22 benches and clothes hooks upper level change rooms



D24 lockers in upper level change rooms




City of Yellowknife Accessibility Audit

Outdoor Recreation Facilities

Playgrounds, Sports Courts, Sports Fields, Trails







Dillon Project 17 5934

Final Report
December 2017

Prepared by:





Table of Contents

1	INTR	INTRODUCTION1			
	1.1 1.2 1.3	RECREATION INFRASTRUCTURE LOCATIONS AUDIT METHODOLOGY REPORT ORGANIZATION	2		
2	PLA	/GROUNDS	4		
	2.12.22.3	KEY FEATURES OBSERVATIONS AND BARRIER IDENTIFICATION BARRIER REMOVAL ACTIONS	7		
3	SPOI	RTS COURTS	10		
	3.1 3.2 3.3	KEY FEATURES OBSERVATIONS AND BARRIER IDENTIFICATION BARRIER REMOVAL ACTIONS	12		
4	SPOI	RTS FIELDS.	15		
	4.1 4.2 4.3	KEY FEATURES OBSERVATIONS AND BARRIER IDENTIFICATION BARRIER REMOVAL ACTIONS	17		
5	TRAI	LS	20		
	5.15.25.3	KEY FEATURES OBSERVATIONS AND BARRIER IDENTIFICATION BARRIER REMOVAL ACTIONS	23		
6	IMPI	EMENTATION PLAN	26		
	6.1 6.2 6.3	DESIGN STANDARDS AND GUIDELINES BUDGET ASSUMPTIONS PRELIMINARY BUDGET FORECAST	27		
	6.4	PRIORITY CONSIDERATIONS.			

Appendix A: Detailed Site Audits Appendix B: Budget Estimates


1 Introduction

SPH Planning and Consulting Limited (SPH) and Dillon Consulting Limited (Dillon) were retained by the City of Yellowknife in June 2017 to conduct municipal facility accessibility audits. The goal of the project is to comprehensively identify existing barriers faced by persons with disabilities, based on accessibility best practices, to help the City effectively plan for their removal and prevention. The ultimate goal of the City is to provide more inclusive buildings, and outdoor recreation infrastructure.

This Final Report summarizes our findings for the outdoor recreation facilities including playgrounds, sports courts, sports fields, and trails selected by the City for the audit.

1.1 Outdoor Recreation Facility Locations

Outdoor recreation facility accessibility audits were conducted at 17 playgrounds, 9 sports courts, 6 sports fields, and 4 trails located as shown in the legend below, and on the map on the following page.





1.2 Audit Methodology

Following best practices for each of the four different types of outdoor recreation facilities, key features for accessibility were identified to guide site audits. Auditors evaluated features based on visual observations. Site visits were conducted in July 2017, with observation notes and photographs collected for each site. The results were then compiled and organized to identify trends and barriers. Budget estimates were then developed for each site, and for common barrier removal actions. Summer conditions were the prime focus of this audit. Although trails may be used in other seasons, the other types of outdoor recreation facilities audited are not typically intended for winter or night time use.

1.3 Report Organization

An overview and general comments about each type of facility follow including: descriptions of key features (desirable conditions); observations and descriptions of common barriers encountered; and a summary of recommendations for barrier removal actions.

Section 2: Playgrounds Section 3: Sports Courts Section 4: Sports Fields

Section 5: Trails

Section 6 of the report discusses budgeting and priority considerations.

Audit findings for each individual site are provided in Appendix A.

A summary of budget estimates to complete all of the recommended barrier removal actions is presented in Appendix B.

2 Playgrounds

Playgrounds are installed and maintained by the City in locations throughout the city. These facilities are generally intended to provide children of ages 2 to 12 with opportunities for physical activity, and socialization. Playgrounds also provide important opportunities for parents and caregivers to meet and socialize. This audit included a review of seventeen (17) playgrounds (see map in 1.1). While residents may use any of the playgrounds, they are typically associated either with a centrally located general access public park or recreation facility, or a specific neighbourhood. Playgrounds located at schools were not included in this audit. Detailed audit findings for each playground can be found in Appendix A.

ID	Name	Classification	Neighbourhood/Location
1	Somba K'e	Central	Downtown/ Somba K'e Plaza
2	Josephine Walcer	Neighbourhood	Old Town
3	Otto Drive	Neighbourhood	Old Town
4	School Draw	Neighbourhood	School Draw
5	Doornbos	Neighbourhood	Downtown
6	Moyle Drive	Neighbourhood	Niven Lake
7	Stirling Tot Lot	Neighbourhood	Niven Lake
8	Borealis Co-op	Neighbourhood	Frame Lake South
9	Parker Field	Neighbourhood	Range Lake
10	Magrum Cresent	Neighbourhood	Range Lake North
11	Demelt Crescent	Neighbourhood	Frame Lake South
12	Forrest Drive	Neighbourhood	Forrest Drive
13	Lamoureux	Neighbourhood	Frame Lake South
14	McNiven	Central	McNiven Beach
15	Olexin	Neighbourhood	Range Lake
16	Con Mine	Neighbourhood	Con Road
17	Grace Lake North	Neighbourhood	Grace Lake

Glossary

Playspace or Play Area – These are defined areas within a park where play equipment typically comprised of ground-level and/or elevated play components are located.

Play Component – The Canadian Standards Association's "Children's Playspaces and Equipment CSA Z614-07, Annex H" defines a play component as "an element intended to generate specific opportunities for play, socialization, or learning. Play components may be manufactured or natural and may be stand- alone or part of a composite play structure." Play components come in various sizes and shapes, and range from slides and see-saws, to tic-tac-toe boards and play houses.

Play Structure – ground-level and elevated play components can be combined together into a play structure. Play structures typically consist of steps, platforms, slides, climbing bars and other components.

2.1 Key Features

A number of common elements make up a playground. Key features that will help to make elements more inclusive are summarized below:

Playground					
Elements	Key features				
Parking	Accessible parking stalls and passenger loading zones with access aisles as required should be available as close as possible to play spaces. Each stall should be identified with a sign and pavement markings, and a curb cut and ramp provided if required for any elevation change.				
Routes	A continuous accessible path should lead from public sidewalks and accessible parking stalls to entry/exit points to the play space. All routes should have a stable, firm surface to facilitate use of mobility devices, with slopes and cross slopes minimized.				
Entry/ Exit Points	Entries into playground areas and to play spaces need to be considered. Clearance of 850mm (minimum) and 1m (preferred) should be provided at any openings (gates or bollards) to allow the passage of mobility aids including wheelchairs. Where there is a change in level at the threshold of the play space, ramps should be in place. Entrance and exit points should be clearly visible from the route to the playground, and from within the playground area.				
Ground Surface (Playspace)	Playspace surfaces need to be both soft and flexible for safety, and yet smooth and durable enough to allow the use of mobility aids. Different surfaces that can be used in playground areas have advantages and disadvantages, and combinations of surfaces may need to be considered in different areas of the playground. Sand is not a suitable surface.				

Playground		
Elements	Key features	
Play Structures	Play structures can include both elevated and ground-level components: • elevated play components can be reached from above or below grade • ground-level play components are approached and exited at ground level At least 50% of elevated play components at a playground site should be located on an accessible route and connected by a ramp or transfer system with adequate space for approach and turning. Where an elevated play component is not accessible, accessible ground-level components should be available to provide a similar experience. Other characteristics of accessible play structures include: colour contrast between different components and sensory components (sound, textures).	
	All components should meet Canadian Standards Association (CSA) standards: "Children's Playspaces and Equipment Standard (CAN / CSA-Z614), 2007", "Annex H: Children's playspaces and equipment that are accessible to persons with disabilities."	
Signs	There should be a sign identifying the playground by name, and information about accessible elements provided. All signs should be designed with accessibility features including suitable placement, font size, colour contrast and use of pictographs.	
Lighting	Playgrounds are typically intended for use during daylight hours only. Exterior lighting is generally not required for accessibility, but could be considered as part of a recreation facility maintenance plan.	

Playground Elements	Key features	
Benches	Benches provide a resting place for those who may have limited mobility (e.g., standing and walking) for extended periods, which can include parents or caregivers accompanying children to playgrounds. Benches should be placed close to the play spaces, adjacent to an accessible route and on a firm and level area with space for transfer for users of mobility aids. Bench back support and arm rests should be provided to facilitate sitting and rising for individuals with limited mobility or stamina.	

2.2 Observations and Barrier Identification

A number of common observations were made and barriers identified at all of the playgrounds audited. Detailed findings for individual sites are included in Appendix A, and common findings summarized below:

Playground Elements	Observations and Barriers	
Parking	While parking lots or on-street parking can often be found close to playgrounds, there are generally no designated accessible parking stalls with pavement markings or signs. Photo: On street parking on Con Road near playground.	
Routes	Routes leading from public roadways or sidewalks to playgrounds are often roughly graded natural surfaces. In most cases routes were found to lead to the general playground area, but connections to play spaces or benches were lacking. Photo: route to Demelt Crescent playground	
Entry/ Exit Points	Where fencing surrounds playground areas, clearances at gates and openings were often inadequate. Photo: Magrum Crescent Playground	

Playground		
Elements	Observations and Barriers	A STATE OF THE STA
	Ramps are not provided at the threshold of most play spaces. Photo: McNiven Beach Playground	
Ground Surface	Sand is used for ground cover at all of the playgrounds audited. In some locations local vegetation is moving into sand areas. Photo: Olexin Playground	
Play Structures	Elevated play structure components are installed at most playgrounds with no ramps or transfer devices. Few play structures incorporate ground level components, colour contrasted components or sensory components. Photo: Parker Field Playground	
Signs	Signs at most playground are limited to equipment manufacturer signs, and regulatory signs. No information about the level of accessibility is provided. Photo: Josephine Walcer Playground	This Mayground is for children OGES 5-to 12 years brook injury you should don't sporte and principote in your did to set the application, sport with your child is insuring your will like your child is insuring your will 1-600-225-821
Lighting	No barriers identified	
Benches	Benches at most playgrounds do not have arm rests, and many do not have back rests. They are also commonly installed on concrete pads that are not connected to accessible routes. Photo: Josephine Walcer Playground	

2.3 Barrier Removal Actions

Removing the identified barriers at each location will involve modifying some existing conditions, and replacing other elements. Similar barrier removal actions were identified for most of the playgrounds audited.

Playground		
Elements	Barrier removal actions	
Parking	Designate one or more barrier free parking stalls adjacent to playgrounds	
	(either on-street or parking lots).	
Routes	Provide durable surfaces (paving or compacted fine granular) on all routes	
	leading to playgrounds including connections to play spaces and benches.	
Entry/ Exit Points	Modify gates and fence openings to provide minimum clearances. Install ramps	
	at thresholds of play spaces wherever there is a level change between the	
	route and play space surface.	
Ground Surface	Replace sand in play spaces with an acceptable surface material (see Key	
(Play Space)	Feature recommendations).	
Play Structures	Accessible ground level and above ground components, ramps and transfer	
	systems need to be added at most playground sites. In some cases existing play	
	structures should be replaced, while at other sites it may be possible to add	
	components to existing play structures. The addition of more sensory	
	components (sound, textures) should also be considered.	
Signs	Playground identification signs should be added where none exist. Information	
	about accessible features should be provided either on a separate sign, or	
	incorporated with park identification signs.	
Lighting	No recommended actions.	
Benches	Replace existing or install at least one new bench with back support and arm	
	rests at all playgrounds. Provide space for transfer and turning, and for users of mobility aids.	

3 Sports Courts

Tennis, basketball and volleyball courts are installed and maintained by the City in several locations in the city. These courts allow for organized and informal or casual play, and also provide opportunities for spectators. This audit included a review of nine (9) sports courts (see map in 1.1). All courts are intended for general public use. Sports courts located at schools were not included in this audit.

ID	Name	Sport	Neighbourhood/Location
1	McNiven	Tennis	McNiven
2	Somba K'e	Tennis	Matonabee
3	Reservoir	Tennis	Frame Lake South
4	School Draw	Basketball	School Draw
5	Forrest Drive	Basketball	Forrest Drive
6	Latham Island	Basketball	Old Town
7	Fritz Theil	Volleyball	Old Town
8	Somba K'e	Volleyball	Downtown
9	Jeske Crescent	Volleyball	Range Lake

3.1 Key Features

A number of common elements make up a sports court. Key features that will help to make elements more inclusive are summarized below:

Sports Court Elements	Key features	
Parking	Accessible parking stalls and passenger loading zones with access aisles as required should be available as close as possible to sports courts.	
	Each stall should be identified with a sign and pavement markings, and a curb cut and ramp provided if required for any elevation change.	
Routes	A continuous accessible path should lead from public sidewalks and accessible parking stalls to entry/exit points to the sports court and spectator areas. All routes should have a stable, firm surface to facilitate use of mobility devices, with slopes and cross slopes minimized.	
Entry/ Exit Points	Entrance and exit points should be clearly visible from parking and spectator areas. Where there is a change in level ramps, curb ramps and level thresholds should be in place. Clearance of 850mm (minimum) and 1m (preferred) should be provided at any openings (gates or bollards) to allow the passage of mobility aids including wheelchairs.	
Ground Surface	Sport court surfaces need to be suited to the specific sport, while allowing for the use of mobility aids. Different surfaces that can be used in sport courts have advantages and disadvantages, and combinations of surfaces may need to be considered.	
Sports Equipment	Nets and hoops should be adjustable to allow for setting at different heights.	

Sports Court Elements	Key features
Signs	At least one sign identifying the court by name should be provided, along with an indication of accessible elements provided.
	All signs should be designed with accessibility features including suitable placement, font size, colour contrast and use of pictographs.
Lighting	Sports courts are typically intended for use during daylight hours which can extend into the evening in Yellowknife summers. Exterior lighting could be considered where activities will regularly take place after dusk.
Benches and Spectator Seating	Benches provide a resting place for those who may have limited mobility (e.g., standing and walking) for extended periods, and who wish to observe activities. Benches should be placed along routes and in spectator areas (behind protective fencing). Benches should be on a firm and level area with space for transfer and turning, and a space provided for users of mobility aids. Bench back support and arm rests should be provided to facilitate sitting and rising for individuals with limited mobility or stamina. Raised spectator seating can improve viewing of tennis, basketball and volleyball. Options should be available for suitable accessible seating and viewing positions. Where raised seating is provided, a ramp should be included to allow access by those using mobility devices, and so that accessible seating can be integrated.

3.2 Observations and Barrier Identification

Observations of general findings and common barriers found at the sports courts audited follow. Detailed findings for individual sites are included in Appendix A.

Sport Court Elements	Observations and barriers identified	
Parking	While parking lots or on-street parking can often be found close to sports courts, there are generally no designated barrier-free parking stalls identified.	
Routes	Routes between parking areas or public sidewalks typically do not provide a firm level travel surface to the sports court or benches. Photo: link from Matonabee laneway to Somba K'e tennis court	
Entry/ Exit Points	Where fencing surrounds sports courts, gates were found that did not provide adequate clearances, or thresholds were not level or continuous. Photo: curbs surrounding Jeske Crescent basketball court	
Ground Surface	Most sports courts reviewed were adequately surfaced, although some cracking or settling was observed. Photo: Sombe K'e Tennis Courts	
Sports Equipment	Nets or other fixed equipment at most sports courts cannot be adjusted to allow for different heights or configurations to allow for more inclusive sports activities. Photo: Basketball net at Forrest Drive court	

Sport Court Elements	Observations and barriers identified	
Signs	Signs at sports courts typically include identification and regulatory signs (i.e. no dogs). No information about the level of accessibility is provided. Photo: signs at entrance to Forrest Drive court	Final Control of the
Lighting	Lighting is sometimes provided at sports courts. This audit considered summer activities that take place in summer months during daylight hours. Lighting may be useful where courts are converted to skating rinks for winter use. Photo: Streetlights at Forrest Drive Basketball court	
Benches and Spectator Seating	Benches are provided at some of the sports courts however they are typically located off of durable routes, making them less accessible. Benches sometimes have backrests, or armrests, but most do not have both. Photo: Spectator bench at Sombe K'e Volleyball court	

3.3 Barrier Removal Actions

Removing the identified barriers at each location will involve modifying some existing conditions, and replacing other elements.

Sport Court Elements	Recommended actions
Parking	Designate one or more barrier free parking stalls adjacent to all sports courts (on-street or parking lots).
Routes	Provide durable surfaces (paving or compacted fine granular) on all routes leading to sports courts, and in particular providing connections to benches or other spectator facilities.
Entry/ Exit Points	Where sports courts are located within a larger fenced playground area, gates or fence openings that do not provide adequate clearances need to be modified. Where there is a level change between the route and the ground surface of the sports court, ramps should be added at the threshold.
Ground Surface	Generally paved sports court surfaces observed provided smooth level surfaces, but some maintenance is required. The ground surface at the two sand volleyball courts should be replaced.
Sports Equipment	Install adjustable height nets.
Signs	Site identification signs with information about accessible features are needed at most sport court sites.
Lighting	No recommended actions.
Benches and Spectator Seating	Replace existing or install at least one new bench with back support and arm rests at all sports courts. Provide space for transfer and turning, and for users of mobility aids.

4 Sports Fields

Baseball and soccer fields are installed and maintained by the City in several locations in the city. These fields allow for organized team sports and informal play, and also provide opportunities for spectators. This audit included a review of six (6) sports fields (see map in 1.1). All fields are available for general public use, although some are small and local. Sports fields located at two schools were included in this audit.

ID	Name	Sport	Neighbourhood/Location
1	Ecole St. Joseph Soccer/general sports		Range Lake
2	2 Sir John Franklin Soccer/general sports		Downtown
3	Parker	Baseball	Range Lake
4	Fritz Theil	Baseball	Old Town
5	Tommy Forrest	Baseball	Forrest Drive
6	Latham Island	Soccer/general sports	Old Town

4.1 Key Features

A number of common elements make up a sports field facility. Key features that will help to make elements more inclusive are summarized below:

Sports Field Elements	Key features	
Parking	Accessible parking stalls and passenger loading zones with access aisles as required should be available as close as possible to sports fields.	
	Each stall should be identified with a sign and pavement markings, and a curb cut and ramp provided if required for any elevation change.	
Routes	A continuous accessible path should lead from public sidewalks and accessible parking stalls to entry/exit points to the sports field and spectator areas. All routes should have a stable, firm surface with a minimum width of 1.5 m to facilitate use of mobility devices, with slopes and cross slopes minimized.	
Entry/ Exit Points	Entrance and exit points should be clearly visible from the parking and spectator areas. Where there is a change in level ramps, curb ramps and level thresholds should be in place. Clearance of 850mm (minimum) and 1m (preferred) should be provided at any openings (gates or bollards) to allow the passage of mobility aids including wheelchairs.	
Ground Surface	Sport field surfaces need to be suited to the specific sport, while allowing for the use of mobility aids. Different surfaces that can be used for sports fields have advantages and disadvantages, and combinations of surfaces may need to be considered.	
Sports Equipment	Nets and hoops should be adjustable to allow for setting at different heights.	

Sports Field Elements	Key features	
Signs	At least one sign identifying the field by name should be provided, along with an indication of accessible elements provided. All signs should be designed with accessibility features including suitable placement, font size, colour contrast and use of pictographs.	
Lighting	Sports fields are typically intended for use during daylight hours which can extend into the evening in Yellowknife summers.	
Benches and Spectator Seating	Benches provide a resting place for those who may have limited mobility (e.g., standing and walking) for extended periods, and who wish to observe activities. Benches should be located in spectator areas (behind protective fencing) and placed on a firm and level area with space for transfer and turning. Bench back support and arm rests should be provided to facilitate sitting and rising for individuals with limited mobility or stamina. Raised spectator seating can improve viewing of tennis, basketball and volleyball. Options should be available for suitable accessible seating and viewing positions. Where raised seating is provided, a ramp should be	
	included to allow access by those using mobility devices, and so that accessible seating can be integrated.	
Washrooms	Accessible washrooms should be available within a reasonable distance of sports fields.	

4.2 Observations and Barrier Identification

Observations of general findings and common barriers found at the sports fields audited follow. Detailed findings for individual sites are included in Appendix A.

Sports Field Elements	Observations and barriers identified	
Parking	While parking lots and on-street parking can be found close to all sports fields, there are generally no designated barrier-free parking stalls identified. Photo: Parker Park parking lot	
Routes	Routes to and around sports fields and spectator benches are typically not provided with smooth durable surfaces which limits accessibility. Photo: Tommy Forest Baseball Diamonds	
Entry/ Exit Points	Entry points to sports fields including spectator areas generally do not provide a level transition from parking areas to sports or spectator areas. Photo: entrance to Sir John Franklin field from parking area	
Ground Surface	Grass at seasonal sports fields is not consistently maintained Photo: Field at Sir John Franklin School	

Sports Field Elements	Observations and barriers identified	
Amenities and Equipment	Public washroom facilities, concessions or picnic areas are available at most sports fields, but have not been designed for accessibility. Barriers include steps, minimal maneuvering spaces, and door and gate hardware that are not accessible. Photo: Fritz Theil Park washrooms	
Signs	Where there are signs at sports fields they are limited to identification or regulatory signs. No information about the level of accessibility is provided. Photo: Information sign at Fritz Theil Park	
Lighting	Overhead lighting is available at some sports fields, but is generally not required during summer season. Photo: John Franklin field	
Benches and Spectator Seating	Spectator seating at all sports fields does not include provisions for people using mobility devices. Photo: bleachers at Tommy Forrest Baseball Diamond	

4.3 Barrier Removal Actions

Removing the identified barriers at each location will involve modifying some existing conditions, and replacing other elements.

Sports Field Elements	Recommended actions	
Parking	Designate one or more barrier free parking stalls adjacent to all sport fields (on-street or parking lots).	
Routes	Provide durable surfaces (paving or compacted fine granular) on all routes leading to sports fields, and in particular providing connections to benches or other spectator facilities.	
Entry/ Exit Points	Where there are fences in place, gates typically need modifications to provide adequate clearances, and to cover chain link openings at the base of gates (that wheelchair users can get their foot stuck in).	
Ground Surface	Most of the barriers identified related to ground surfaces could be improved with maintenance.	
Equipment and Amenities	Where public washrooms are provided modifications are required to provide accessible washrooms, and work may involve providing ramps at entrance thresholds, installing wider doors with accessible hardware, replacing fixtures and accessories, and installing signs.	
Signs	Signs should be installed that provide information about any accessibility restrictions or features of the sports field	
Lighting	No recommended actions.	
Benches and Spectator Seating	Replace existing or install new benches with back support and arm rests at all sports fields. Provide space for transfer and turning, and for users of mobility aids.	

5 Trails

The City maintains different types of trails in several areas of the City. Trails allow residents to experience natural settings and use active transportation modes away from motorized vehicle traffic. Significant natural elements of the environment are important to the trail user experience. Although a common misconception, trails are not required to be completely level throughout to be considered accessible for people with limited mobility or using mobility aids.

Applying the concept of universal design to trails considers that:

- trails can be created to be enjoyed by a broad spectrum of people
- all users have different abilities which are accommodated to the greatest extent possible for different types of trails
- each trail user will have different abilities and that some people (such as those who are unable to go outside) may not have access to the trail experience
- Universal design does not mean making every trail available for use by every possible user (e.g., hiking trails can only be for hikers, not cyclists)
- Universal design strives to minimize, to the greatest extent possible, the proportion of potential users who cannot access the trail

[Source: Adapted from the Trails For All Ontarians Collaborative, 2006. Ontario's Best Trails: Guidelines and Best Practices for the Design, Construction and Maintenance of Sustainable Trails for All Ontarians].

This audit included a review of four (4) trails (see map in 1.1).

ID	Name	Total Trail Length (km)
1	Range Lake	2
2	Tin Can Hill	5
3	Niven Lake	3
4	Frame Lake	5

5.1 Key Features

A number of common elements make up a recreational trail system.



Key features that will help to make elements more inclusive are summarized below:

Trail Elements	Key features	
Parking	Accessible parking stalls and passenger loading zones with access aisles as required should be available as close as possible to trails. Each stall should be identified with a sign and pavement markings, and a curb cut and ramp provided if required for any elevation change.	
Routes	 There should be clearly marked pathways to trailheads from public sidewalks and parking spaces. Segments of trails can have different characteristics, and not all will be accessible to the same degree: Trail conditions should be explained at all trailheads (see signs below) Trail segments graded and surfaced to facilitate use of mobility devices should be a minimum of 1.5 m wide Provide minimum clear headroom above the trail of 2.1 m Clearance of 850mm (minimum) and 1m (preferred) should be provided at any openings (gates or bollards) to allow the passage of mobility aids including wheelchairs 	
Trailheads	Trails with multiple trailheads can enhance accessibility.	
Trails Surface	Different trail surfaces have advantages and disadvantages for different trail users. Firm stable surfaces with minimal glare generally improve accessibility. Trail surfaces should be designed with positive drainage, to avoid surface deterioration.	

Trail Elements	Key features
Signs	Signs allow all users to make an informed decision before using a trail. Signs should be placed strategically to provide objective information about the trail including: Length Typical widths Typical grades Surface types Lighting conditions Any unique or extreme conditions Features and amenities provided (such as benches) All signs should be designed with accessibility features including suitable placement, font size, colour contrast and use of pictographs.
Lighting	Trails are used year round in Yellowknife, and exterior lighting should be provided along segments used routinely for commuting.
Benches	Benches provide important resting places for those who may have limited mobility (e.g., standing and walking) for extended periods. Benches should be placed at regular intervals along trail segments, and in particular where there are significant elevation changes.
	Benches should be on a firm and level area with space for transfer and turning. Bench back support and arm rests should be provided to facilitate sitting and rising for individuals with limited mobility or stamina.
Washrooms	Accessible washrooms are desirable when they can be located within a reasonable distance of trailheads or accessible trail segments. Often trails can be linked with parks or other recreation facilities where accessible washrooms can be provided.

5.2 Observations and Barrier Identification

Observations of general findings and common barriers found on the trails audited follow. The major barrier to accessibility for trails is the lack of information about existing conditions that would allow users to make an informed decision prior to setting out on a trail. Detailed findings for individual sites are included in Appendix A.

Trail Elements	Observations and barriers identified	
Parking	Barrier free parking stalls are not typically identified near trailheads. Photo: Parking area at main entry / exit to Tin Can Trail on School Draw Drive	
Routes	Long segments of the Frame Lake and Niven Lake trails are well surfaced and drained, providing relatively accessible segments to those with limited mobility or vision. Segments of other trails have potential to provide higher level of accessibility without damaging the natural environment. Photo: segment of Tin Can Hill trail that follows old roadway	
	Many of the trail segments audited are rugged hiking trails and present challenges for those with limited mobility or vision. Photo: typical trail surface on Range Lake Trail	
Trailheads	The distance between trailheads along most of the trails audited provide users with options for completing longer or shorter segments of trails. Some trailheads are difficult to identify from parking or public sidewalks.	

Trail Elements	Observations and barriers identified	
Signs	Information about trail accessibility is not found on any of the signs located at trailheads, or at other strategic locations. Photo: Sign at one of the trailheads on Niven Lake Trail	Can list water
Lighting	Lighting is generally available along trail segments used for commuting, and the City has been systematically expanding lighting.	
Benches	Benches are often located along trails, but do not provide rest areas at frequent intervals, and are located without paved connections to the trail. Most benches do not include arm-rests or backs. Photo: Bench along Frame Lake Trail	

5.3 Barrier Removal Actions

The barrier removal action items recommended here consider that trails should continue to offer a variety of experiences to diverse users with different abilities. Trail surfacing generally defines the type of trail experience available.

Trail Element	Recommended actions
Parking	Designate accessible parking stalls at all trailheads close to public roads and sidewalks.
Routes and trail surfaces	Increase maintenance along existing durable and graded surfaces (paving or compacted fine granular) of the Frame Lake and Niven Lake trails recognizing that they provide accessible outdoor recreation and commuter routes, and that conditions such as potholes, overgrown brush, or wash-outs create barriers to accessibility. Improve trail surfaces along segments of the Frame Lake Trail in the Bristol Pit area, and segments of the Tin Can Hill trails along the former roadways to increase accessible trail options available to residents.
Trailheads	See actions related to signs below.
Signs	Add trail access information to all existing trailhead signs. Where no signs exist (Tin Can Hill and Range Lake trails), design and install new trailhead signs that incorporate trail access information.
Lighting	No recommended actions.
Benches	Add benches along all trails that are located on firm level areas, and located to provide frequent rest stops, and accessible rest areas near steep slopes. Provide space for transfer and turning, and for users of mobility aids.

6 Implementation Plan

Costs and priorities will need to be considered by the City when developing a long term plan to complete the recommended barrier removal actions. Accessibility considerations should also be integrated into asset management plans, and become a part of routine maintenance practices.

6.1 Design Standards and Guidelines

A set of typical design features of accessible outdoor recreation facilities should be assembled to specify acceptable products, dimensions, and configurations. This will facilitate the preparation of workplans or bidding documents, and avoid duplication of effort. Standard details and guidance are available from various organizations and governments in jurisdictions where accessibility legislation is in place. Some adaptations may be required to suit Yellowknife conditions.

Example: Playground Equipment Selection Guideline

Directions to be provided to play equipment supplier when selecting play equipment:

- 1. Provide age range and number of children using playspace
- 2. Describe the vision for the proposed play space. Provide a Design Program which outlines the goals and objectives
- 3. Describe the site context what is around the play area and how it will be used
- 4. Provide a budget for the equipment keeping in mind costs for landscaping and natural features
- Follow CAN / CSA Z614-14, Annex H accessibility standards and section 6.17 Inclusive Play Spaces
- 6. Emphasize equipment should fit into site plan, not vice versa

Source: adapted from "Let's Play: Creating Accessible Playspaces: A Tool Kit for School-Based Groups", Rick Hansen Foundation

6.2 Budget Assumptions

Order of magnitude unit costs for typical actions were used to develop budget forecasts by site and element. This provides the flexibility to prepare budgets whether projects are established to complete comprehensive improvements to specific sites, sequential improvements to similar elements are made, or a combination of approaches are used.

A factor of at least 20% should be added to project budgets to allow for design, coordination, and construction contingencies.

Element	Costing Assumptions
Parking	\$1,400 per stall including the cost of a sign, pavement marking, and a curb cut.
Routes	\$100 per lineal meter
Entry/ Exit Points	\$500 -\$600 to modify gates or openings in fences or to provide a ramp at the threshold to a play space
Ground/Trail	\$60/m ² assuming recommended surface to replace sand (options will need to
Surface	be considered during design)
Play Structures	\$30,000 per component – considering that one or more component may be
	required at different sites.
Signs	\$1,500.00 average allowance, considering that sign content and style will vary
	by site
Lighting	No costs were considered
Benches	\$2,200 per bench including base and level area
Other	In some cases allowances were recommended for specific improvements

6.3 Preliminary Budget Forecast

It is estimated that a total budget of approximately \$2 million in present year dollars would need to be budgeted to implement all of the recommended barrier removal actions. Actual design and construction costs will depend in part on how work is undertaken, as there are opportunities for coordination, and work could be combined with other planned asset renewal projects. The following table provides a budget summary by facility type:

Facility Type	Budget
Playgrounds	\$1,042,500
Sports Courts	\$213,000
Sports Fields	\$195,000
Trails	\$206,400
Contingency (20%)	\$331,380.0
Total	\$1,988,280

Detailed budget forecasts for each site and element are provided in Appendix B.

Budgets for each site audited are summarized in the tables below:

PLAYGROUNDS		
ID	Playground Name	Budget
1	Somba K'e	\$74,600
2	Josephine Walcer	\$52,600
3	Otto Drive	\$52,800
4	School Draw	\$49,100
5	Doornbos	\$49,100
6	Moyle Drive	\$52,600
7	Stirling Tot Lot	\$51,900
8	Borealis Co-op	\$55,800
9	Parker Field	\$98,800
10	Magrum Cresent	\$43,300
11	Demelt Crescent	\$44,900
12	Forrest Drive	\$86,500
13	Lamoureux	\$54,100
14	McNiven	\$131,500
15	Olexin	\$43,200
16	Con Mine	\$53,600
17	Grace Lake North	\$48,100
	Subtotal	\$1,042,500

SPORTS FIELDS		
ID	Sports Field Name	Budget
1	Ecole St. Joseph	\$15,900
2	Sir John Franklin	\$17,100
3	Parker	\$20,700
4	Fritz Theil	\$68,400
5	Tommy Forrest	\$33,900
6	Latham Island	\$39,000
	Subtotal	\$195,000

SPORTS COURTS		
ID	Sports Court Name	Budget
1	McNiven	\$34,300
2	Somba K'e	\$60,700
3	Reservoir	\$5,900
4	School Draw	\$17,800
5	Forrest Drive	\$20,300
6	Latham Island	\$20,300
7	Fritz Theil	\$21,200
8	Somba K'e	\$22,400
9	Jeske Crescent	\$10,100
	Subtotal	\$213,000

TRAILS		
ID	Trail Name	Budget
1	Range Lake	\$14,800
2	Tin Can Hill	\$86,200
3	Frame Lake	\$17,600
4	Niven Lake	\$87,800
	Subtotal	\$206,400

6.4 Priority Considerations

Establishing priorities for actions that will create more inclusive recreation infrastructure throughout the City could consider different approaches to setting workplans:

- Comprehensive site improvements, with priority given to the most central facilities followed by those serving local neighbourhoods (with priority given to greatest service area)
- Sequential improvements to selected elements, with priority given to making routes and entry/exit points accessible, followed by the replacement of equipment and ground surfaces, parking, signs, and benches
- Sequential improvements to sites with priority given to those facilities reaching their expected service life or where work can be combined with other planned improvements

Other factors that should also be considered when determining priorities for capital spending will include:

- The relative demand for different facility types
- The availability of outside sources of funding
- Level of service expectations
- Coordination with other improvements being planned for the site or in the general vicinity

Additional considerations relevant to park, trail and playspace environments that may also need to be integrated when establishing priorities include a review of the following issues and how they relate to the specific environment and context:

- High use and / or high demand.
- Serve the widest possible range of visitors and abilities and have some existing level of accessibility.
- Offer representative recreational experiences (e.g., from urban to natural experience).
- Considerations for representational landscapes and environments (e.g., forest, marsh, meadow and other sustainability issues, etc.).
- Terrain conditions (e.g., easy and suitable terrain has greater priority).
- Landscape impact (e.g., low impact has higher priority).
- Geographic distribution (e.g., variety of neighborhoods and communities across the City).

[Source: Adapted from Legacies Now, 2008. Accessible Parks and Trails Assessment Report]

APPENDIX A: Detailed Site Audits

1. Sombe K'e Playground 10-Jul-17 Site:

Audit Date: Beth Cowan Auditor:

Element	Accessible?	Comments	Recommendations	Scope of Work	Quantity	Units	Un	it cost	Extended Cost
Parking	no	The nearest designated accessible public parking stall is in front of City Hall which is more than 50 m away	Designate accessible parking stalls in the parking lot adjacent to the playground.	Add pavement markings, signs, and curb cut/ramp	1	each	\$	1,400	\$1,400
Routes	yes	The playground can be reached a 2.5 m wide paved path at the NE boundary. It is also possible to access the playground from the SW over uneven grass and an overgrown gravel path. A short section of the path has a slope over 10%.	Extend the paved pathway at the NE boundary to the bench, and improve the surface through the park from the SW	grading and paving (or other durable path surface)	10	lm	\$	100	\$1,000
Entry/ Exit Points		There is a level change between the grasss playground area and the sand ground cover in the play space.	Provide a level transition from the route to the play space.	install curb ramps and level thresholds at the boundary of the play space	2	LS	\$	500	\$1,000
Ground Surface (play space)	e no	Sand retained by rubber border/edging.	Replace sand with an acceptable material (see Key Feature recommendations in Summary report)	remove sand and install new ground surfacing with retainer/edging	100	m²	\$	60	\$6,000
Play Structures	s no	No ground level component included in the play structure. Al above ground components are reached by steps, ladders or other climbing challenges.	Expand existing playground area and add accessible ground level and above ground components, OR replace existing play structures. Consider addition of more sensory components (sound, textures).	New play structure components including ramps or transfer systems	2	each	\$	30,000	\$60,000
Signs	no	There are no signs identifying the playground or providing accessibility information.	Install sign to describe restrictions and features of the play area.	design and install new sign(s)	2	each	\$	1,500	\$3,000
Lighting	no	There are no lights on the playground. There is pathway lighting through Somba k'e park.	Consider playgrounds are not intended for use after dark.	No action					\$0
Benches	no	2 benches are adjacent to playground. Not easily accessible over the uneven grass and gravel surface. Benches do not have arm-rests.	There should be at least one bench in the area with a back and arm-rests. See also notes above about routes and benches.	Install a new bench, or replace one of the existing benches, on firm level ground area	1	each	\$	2,200	\$2,200









bench between trail and play space accessed over rough ground





PLAYGROUNDS DECEMBER 2017 Site: 2. Josephine Walcer Playground Audit Date: 10-Jul-17

Audit Date: 10-Jul-17
Auditor: Beth Cowan

Element	Accessible?	Comments	Recommendations	Scope of Work	Quantity	Units	Ur	nit cost	Extended Cost
Parking	no	There are no designated accessible parking stalls identified close to park entrances near playground.	Designate accessible parking spaces as close to playground as possible on Stout Road.	· · · · · · · · · · · · · · · · · · ·	1	each	\$	1,400	\$1,400
Routes	no	All pedestrian routes are along gravel paths and roads. Route from Fritz Field is 1.5 m wide gravel with wood edging that is overgrown, and uneven	Improve the path surface from Fritz Theil parking area and Stout Road parking area to the play area.	grading and paving (or other durable path surface)	100	lm	\$	100	\$10,000
Entry/ Exit Points	no	There are three entry/exit points into the fenced park area where the playspace is located. One entrance is gated with 2.5 m clearance, and the other two access points only provide 1.5 m clearance. The ground surface at the access points is uneven and overgrown.	Modify gates to provide adequate clearances and provide level transitions from the routes to the play space.	Gate and fence opening modifications, and install curb ramps and level thresholds at the boundary of the play space (at high end of slope)	2	LS	\$	750	\$1,500
Ground Surface (play space)	no	Sand surrounded by wooden retaining wall and borders.	replace at least a portion of the ground surface and retaining structure with rubber mats or other acceptable surface (see Key Feature recommendations in summary report)	remove sand and install new ground surfacing with retainer/edging	100	m^2	\$	60	\$6,000
Play Structures	no	No ground level component to the structures. All above ground components are accessed by steps, ladders or climbing challenges.	Expand existing playground area and add accessible ground level and above ground components, OR replace existing play structures. Consider addition of more sensory components (sound, textures).	New play structure components including ramps or transfer systems	1	each	\$	30,000	\$30,000
Signs	yes	Playground sign, and basic regulatory signs (i.e. dog not allowed).	Install sign to describe restrictions and features of the play area.	design and install new sign(s)	1	each	\$	1,500	\$1,500
Lighting	yes	There is one overhead light on the plaground.	Consider playgrounds are not intended for use after dark.	No action					\$0
Benches	yes	2 benches and one picnic table.	There should be at least one bench in the area with a back and arm-rests. See also notes above about routes and benches.	Install a new bench, or replace one of the existing benches, on firm level ground area	1	each	\$	2,200	\$2,200







rough trail and sand ground surface retained by timbers create barriers

Site Budget Total

\$52,600

Site: 3. Otto Drive Playground

Audit Date: 11-Jul-17 Auditor: Beth Cowan

Element	Accessible?	Comments	Recommendations	Scope of Work	Quantity	Units	Un	nit cost	Extended Cost
Parking	no	On-street parking is available. No designated accessible parking spaces.	Designate an accessible parking space	Add pavement markings, signs, and curb cuts/ramp coordinated with work at adjacent Otto Drive playground and Latham Island sports field (could be shared).	1	each	\$	1,400	\$1,400
Routes	yes	Sidewalk along Hearne Hill Road and Otto Drive lead to gated park entrances. There are no formal pathways in the park space.	Review park layout and provide formal paths from designated parking area to playspace (see also sports field, and sports court located at this park). Routes should also extend to benches and picnic tables.	grading and paving (or other durable path surface) coordinated with work at Latham Island sports court	20	lm	\$	100	\$2,000
Entry/ Exit Points	no	A fence opening provides pedestrian access with minimal (0.7 m) clearance. No level transition from route to play space.	Modify gates to provide adequate clearances and provide level transitions from the routes to the play space.	Gate and fence opening modifications and install curb ramps and level thresholds at the border of the play space	2	LS	\$	750	\$1,500
Ground Surface (play space)	no	Sand surrounded by wooden borders/edging.	Replace sand with an acceptable material (see Key Feature recommendations in Summary report)	remove sand and install new ground surfacing with retainer/edging	200	m²	\$	60	\$12,000
Play Structures	no	No ground level component to the structures. All above ground components are accessed by steps, ladders or climbing challenges.	replace some existing play structure components. Consider addition of more sensory components (sound, textures).	New ground level components including ramps or transfer systems	1	each	\$	30,000	\$30,000
Signs	yes	Park sign at the entry point, and basic regulatory signs (i.e. dog not allowed).	Install sign to describe restrictions and features of the play area.	design and install new sign(s)	1	each	\$	1,500	\$1,500
Lighting	yes	One overhead light at the entrance gate. No lights on the playground. Street lights on Hearne Hill Rd.	Consider playgrounds are not intended for use after dark.	No action	0				\$0
Benches	yes	2 benches and 2 picnic tables on the grass.	There should be at least one bench in the area with a back and arm-rests. Picnic tables should allow for wheelchair users See also notes above about routes to benches and tables.	Install a new bench, and replace an existing picnic table on firm level ground area	2	each	\$	2,200	\$4,400





Site Budget Total

\$52,800

red lines/arrows indicate main routes and access points

PLAYGROUNDS DECEMBER 2017

4. School Draw Playground 10-Jul-17 Site:

Audit Date: Beth Cowan Auditor:

Element	Accessible?	Comments	Recommendations	Scope of Work	Quantity	Units	Un	it cost	Extended Cost
Parking	no	On-street parking. No designated accessible parking spaces.	Create an on-street accessible parking space near curb ramp to the basketball court.	Add pavement markings, sign, and curb cut/ramp	1	each	\$	1,400	\$1,400
Routes	yes	Road approach only (sidewalk is on opposite side of street). No formal path between the play space and either of two entrance points (one through a basketball court). All uneven grass with sand.	A durable surface is needed to provide a path from School Draw, and the side street to the play area. The route should also provide access to the bench.	grading and paving (or other durable path surface) coordinated with School Draw sports court.	20	lm	\$	100	\$2,000
Entry/ Exit Points	no	0.9 m gated entrances from the street curb, and no level transition from the route to the play space.	Modify gates to provide adequate clearances and provide level transitions from the routes to the play space.	Gate and fence opening modifications and install curb ramp and level threshold at the boundary of the play space		LS			\$0
Ground Surface (play space)	no	Sand surrounded by wooden borders/edging.	Replace sand with an acceptable material (see Key Feature recommendations in Summary report)	remove sand and install new ground surfacing with retainer/edging	200	m ²	\$	60	\$12,000
Play Structures	no	No ground level component to the structures. All above ground components are accessed by steps, ladders or climbing challenges.	Replace existing play structures. Consider addition of more sensory components (sound, textures).	New play structure components including ramps or transfer systems	1	each	\$	30,000	\$30,000
Signs	no	Basic regulatory signs are in place (i.e.no dogs allowed). Park Sign.	Install sign to describe restrictions and features of the play area.	design and install new sign(s)	1	each	\$	1,500	\$1,500
Lighting	yes	One overhead light over the bench. One overhead street light above the entrance gate.	Consider playgrounds are not intended for use after dark.	No action					\$0
Benches	yes	One bench with a back rest but no arm rests is in the southeast corner of the playground. On a paved pad.	There should be at least one bench in the area with a back and arm-rests. See also notes above about routes and benches.	Install a new bench, or replace one of the existing benches on firm level ground area	1	each	\$	2,200	\$2,200







View to play area from SE entrance

Gate at NE entrance

Site Budget Total

\$49,100

red lines/arrows indicate main routes and access points

PLAYGROUNDS DECEMBER 2017 5. Doornbos Playground 6-Jul-17

Site: Audit Date: Beth Cowan Auditor:

Element	Accessible?	Comments	Recommendations	Scope of Work	Quantity	Units	Un	it cost	Extended Cost
Parking	no	On-street parking. No designated accessible parking space. No curb ramps from street to sidewalk other than in neighbours driveways.	Install an accessible on-street parking space at the entrance to the park. Install curb ramp and signage.	Add pavement markings, sign, and curb cut/ramp	1	each	\$	1,400	\$1,400
Routes	yes	Park can be reached by sidewalk. Secondary access route is a gravel alley to the northeast. no pathway through the playground to the play area	Pave an internal pathway from the entry to the playground connecting the benches	grading and paving (or other durable path surface)	10	lm	\$	100	\$1,000
Entry/ Exit Points	no	2 offset gated entry/exit points with 0.7 m clearance. No level transition from route to play space.	Modify gates to provide adequate clearances and provide level transitions from the routes to the play space.	Gate opening modifications and install curb ramp and level threshold at the boundary of the play space	2	LS	\$	500	\$1,000
Ground Surface (play space)	no	Sand retained by rubber border/edging.	Replace sand with an acceptable material (see Key Feature recommendations in Summary report)	remove sand and install new ground surfacing with retainer/edging	200	m ²	\$	60	\$12,000
Play Structures	no		Replace the equipment with a playground set with ground level and above ground level components accessbile.	New play structure components including ramps or transfer systems	1	each	\$	30,000	\$30,000
Signs	yes	A park identification and historic marker sign is installed. Basic signs for dog restrictions, sponsorship and maintenance.	Install sign to describe restrictions and features of the play area.	design and install new sign(s)	1	each	\$	1,500	\$1,500
Lighting	yes	One overhead light to the north of the playground. Would not provide lighting to the playground.	Consider playgrounds are not intended for use after dark.	No action					\$0
Benches	no	No benches.	There should be at least one bench in the area with a back and arm-rests. See also notes above about routes and benches.	Install a new bench, or replace one of the existing benches, on firm level ground area	1	each	\$	2,200	\$2,200



red lines/arrows indicate main routes and access points



access is difficult across rough ground



Site Budget Total

\$49,100

no play equipment is accessible

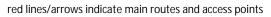
DECEMBER 2017 PLAYGROUNDS

6. Moyle Drive Playground 11-Jul-17 Site:

Audit Date: Auditor: Beth Cowan

Element	Accessible?	Comments	Recommendations	Scope of Work	Quantity	Units	Un	it cost	Extended Cost
Parking	no	On-street parking to the west and south. No designated accessible parking spaces.	Create and designate accessible parking spaces next to the community garden and at the west park entrance.	Add pavement markings, sign, and curb cut/ramp	1	each	\$	1,400	\$1,400
Routes	yes	The park can be reached by sidewalk from the lower road and there is a route equipped with bollard lighting that leads to the play space. Reaching the park from the upper street sidewalk requires going down a steep gravel embankment with a 30% slope. Routes do not include bench areas.	Extend the existing pathway to the upper sidewalk, and to the bench areas.	grading and paving (or other durable path surface)	80	lm	\$	100	\$8,000
Entry/ Exit Points	no	No level transition from route to play space.	Provide level transitions from the routes to the play space.	Install curb ramps and level thresholds at the boundary of the play space	1	LS	\$	500	\$500
Ground Surface (play space)	no	Sand retained by concrete curbs	Replace sand with an acceptable material (see Key Feature recommendations in Summary report)	remove sand and install new ground surfacing	150	m^2	\$	60	\$9,000
Play Structures	no	No ground level component to the structures. All above ground components are accessed by steps, ladders or climbing challenges.	Replace the equipment with a playground set with ground level and above ground level components accessbile.	New play structure components including ramps or transfer systems	1	each	\$	30,000	\$30,000
Signs	yes	Basic regulatory signs are in place (i.e.no dogs allowed).	Install sign to identify the playground, and to describe restrictions and features of the play area.	design and install new sign(s)	1	each	\$	1,500	\$1,500
Lighting	yes	3 overhead lights for the playground. Pathway lighting along the gravel path from the community garden.	Consider playgrounds are not intended for use after dark.	no action					\$0
Benches	yes	Three benches on uneven grass and gravel. Not accessible.	There should be at least one bench in the area with a back and arm-rests. See also notes above about routes and benches.	Install a new bench, or replace one of the existing benches, on firm level ground area	1	each	\$	2,200	\$2,200







playground equipment is not accessible



Site Budget Total

\$52,600

PLAYGROUNDS DECEMBER 2017 7. Stirling Tot Lot Playground 11-Jul-17

Site: Audit Date: Beth Cowan Auditor:

Element	Accessible?	Comments	Recommendations	Scope of Work	Quantity	Units	Unit	t cost	Extended Cost
Parking	no	There are no designated accessible parking stalls identified close to park entrances.	Designate an accessible on-street parking space as close to playground as possible.	Add pavement markings, sign, and curb cut/ramp	1	each	\$	1,400	\$1,400
Routes	yes	The park can be approached from two streets along uneven ground, and there are stairs on one route.	Extend a pathway to the play space boundary and benches with suitable surface, and replace stairs with a ramp.	grading and paving (or other durable path surface)	60	lm	\$	100	\$6,000
Entry/ Exit Points	no	no level transition from the route to the play space	provide level transitions from the routes to the play space.	Install curb ramp and threshold at the boundary of the play space	2	LS	\$	500	\$1,000
Ground Surface (play space)	no	Sand retained by concrete curb	Replace sand with an acceptable material (see Key Feature recommendations in Summary report)	remove sand and install new ground surfacing	200	m ²	\$	60	\$12,000
Play Structures	no	No ground level components. All above ground components are accessed by steps, ladders or climbing challenges.	add ground level play structure components. Consider addition of more sensory components (sound, textures).	New ground level components including ramps or transfer systems	1	each	\$	30,000	\$30,000
Signs	no	No signs.	Install sign to identify the playground, and to describe restrictions and features of the play area.	design and install new sign(s)	1	each	\$	1,500	\$1,500
Lighting	yes	4 overhead lights near the entrance and two playground structures.	Consider playgrounds are not intended for use after dark.	No action					\$0
Benches	yes	4 benches on conrete pads around the playground structure all with backs and armrests	none	no work required	0	each	\$	2,200	\$0



red lines/arrows indicate main routes and access points



play area border creates access challenge



Site Budget Total

\$51,900

route to play area is not accessible

DECEMBER 2017 PLAYGROUNDS

Site: 8. Borealis Co-operative Playground 11-Jul-17

Audit Date: Beth Cowan Auditor:

Element	Accessible?	Comments	Recommendations	Scope of Work	Quantity	Units	Ur	nit cost	Extended Cost
Parking	no	On-street parking. No designated accessible parking.	Designate an accessible on-street parking space as close to playground as possible.	Add pavement markings, signs, and curb cut/ramp	1	each	\$	1,400	\$1,400
Routes	yes	Street access and pedestrian path along the street are accessible. the park is made up of sand and bedrock.	provide an accessible internal pathway through the park.	grading and paving (or other durable path surface)	50	lm	\$	100	\$5,000
Entry/ Exit Points	no	4 gated entry/exit points. Main entrance is 2.5 m with a curb. Two entances are offset gates that restrict the entrance to 520 mm clearance, one offset gate has a clearance of 1.82 m	Install curb ramp at street, modify gates to provide adequate clearances, and provide level transitions from the routes to the play space.	Gate opening modifications and install curb ramps and thresholds at the boundaries of the play spaces	3	LS	\$	500	\$1,500
Ground Surface (play space)	no	Sand retained by rubber border/edging.	Replace sand with an acceptable material (see Key Feature recommendations in Summary report)	remove sand and install new ground surfacing with retainer/edging	200	m ²	\$	60	\$12,000
Play Structures	no	No ground level component to the structures. All above ground components are accessed by steps, ladders or climbing challenges.	Replace the equipment with a playground set with ground level and above ground level components accessbile.	New play structure components including ramps or transfer systems	1	each	\$	30,000	\$30,000
Signs	no	No signs.	Install sign to identify the playground, and to describe restrictions and features of the play area.	design and install new sign(s)	1	each	\$	1,500	\$1,500
Lighting	no	No overhead lights in the playground.	Consider playgrounds are not intended for use after dark.	No action					\$0
Benches	no	No benches.	There should be at least one bench in the area with a back and arm-rests. See also notes above about routes and benches.	Install new benches on firm level ground areas	2	each	\$	2,200	\$4,400



red lines/arrows indicate main routes and access points



play structures are not accessible retained sand limits accessibility



Site Budget Total

\$55,800

entrance gate impedes access

PLAYGROUNDS DECEMBER 2017

9. Parker Playground 12-Jul-17 Site:

Audit Date: Auditor: Aidan Kennedy

Element	Accessible?	Comments	Recommendations	Scope of Work	Quantity	Units	Hr	nit cost	Extended Cost
Parking	no	There is public parking in the flat graded lot, but it is 50-60m away from the site. There is no accessible designated parking.	Designate an accessible parking stall near at least one	Add pavement markings, signs, and curb cut/ramp (see also parking identified for sports fields at Parker Park).	1	each	\$	1,400	\$1,400
Routes	no	A 2.5 m wide gravel pathway with wood retainers leads to the play area boundary. Pathway is narrowed to 1.3m with a slope <10%.	Improve surface of internal routes/paths through the park	grading and paving (or other durable path surface)	100	lm	\$	100	\$10,000
Entry/ Exit Points	no	The rubber and wood playground surrounds make entry to the playspace difficult. Once the pathway meets the play areas from both the parking lot access route and street access route, it is blocked by rubber surrounds and wood edging.	provide level transitions from the routes to the play space.	install curb ramps and thresholds at the boundaries of the play spaces	4	LS	\$	500	\$2,000
Ground Surface (play space)	no	Sand retained by rubber and wood border/edging.	Replace sand in one of the two play areas with an acceptable material (see Key Feature recommendations in Summary report)	remove sand and install new ground surfacing with retainer/edging	300	m ²	\$	60	\$18,000
Play Structures	no	There are two distinct areas of play structures, and several groups of play structures. No ground level component to the structures. All above ground components are accessed by steps, ladders or climbing challenges.	Expand playground area and add accessible ground level and above ground components, or replace existing play structures Consider addition of more sensory components (sound, textures).		2	each	\$	30,000	\$60,000
Signs	no	Basic regulatory signs are in place (i.e.no dogs allowed).	Install signs to identify the playground, and to describe restrictions and features of the play area.	design and install new sign(s)	2	each	\$	1,500	\$3,000
Lighting	no	No lighting.	Consider playgrounds are not intended for use after dark.	no action					\$0
Benches	yes	Three benches surrounding the playground area. Benches sit on uneven surfaces. There are two benches on the pathway from the parking area to the playground that are more accessible. However, poor view of the playground is offered.	There should be at least one bench in the area with a back and arm-rests. See also notes above about routes and benches.	Install a new bench, and replace one of the existing benches, on firm level ground areas	2	each	\$	2,200	\$4,400











variety of play structures no accessible elements



access routes create barriers

Site Budget Total \$98,800 Site: 10. Magrum Crescent Playground

Audit Date: 11-Jul-17
Auditor: Aidan Kennedy

Element	Accessible?	Comments	Recommendations	Scope of Work	Quantity	Units	U	nit cost	Extended Cost
Parking	no	There is on street parking less than 2m from the site. There are no designated accessible parking stalls.	Designate an accessible parking stall near at least one entry/exit point. Connect the access aisle to an accessible route.	Add pavement markings, signs, and curb cut/ramp	1	each	\$	1,400	\$1,400
Routes	yes	Less than 10% grade. Path is retained by wood edging that is 9cm in height in some areas.	Improve internal route surfacing	grading and paving (or other durable path surface)	10	lm	\$	100	\$1,000
Entry/ Exit Points	no	The main gated entry to the playground area is very narrow (only 650 mm clearance). A second fence opening the rear of the site unkept. No level transition to playspace from surrounding ground or routes.	Modify gates to provide adequate clearances and provide level transitions from the routes to the play space.	Gate opening modifications and install curb ramps and thresholds at the boundary of the play space	2	LS	\$	600	\$1,200
Ground Surface (play space)	no	Sand surrounded by wood borders/edging.	Replace sand under play structures with an acceptable material (see Key Feature recommendations in Summary report)	remove sand and install new ground surfacing with retainer/edging	100	m^2	\$	60	\$6,000
Play Structures	no	No ground level component to the structures. All above ground components are accessed by steps, ladders or climbing challenges.	Replace the equipment with a playground set with ground level and above ground level components accessbile.	New play structure components including ramps or transfer systems	1	each	\$	30,000	\$30,000
Signs	no	Basic regulatory signs are in place (i.e.no dogs allowed).	Install sign to identify the playground, and to describe restrictions and features of the play area.	design and install new sign(s)	1	each	\$	1,500	\$1,500
Lighting	no	There is one street light fixture across the street from the main entry to the park.	Consider playgrounds are not intended for use after dark.	no action					\$0
Benches	yes	There are two benches without back or arm rests. There is one picnic table.	There should be at least one bench in the area with a back and arm-rests. See also notes above about routes and benches.	Install a new bench, or replace one of the existing benches, on firm level ground area	1	each	\$	2,200	\$2,200



red lines/arrows indicate main routes and access points



gate opening is less than recommended width and path is overgrown

Site Budget Total \$43,300

PLAYGROUNDS DECEMBER 207

11. Demelt Playground 11-Jul-17 Site:

Audit Date: Auditor: Aidan Kennedy

Element	Accessible?	Comments	Recommendations	Scope of Work	Quantity	Units	Unit	t cost	Extended Cost
Parking	no	There is on-street parking less than 30m from the playground, but no designated accessible parking stall.	Designate accessible parking spaces as close to playground as possible, or consider providing a paved accessible stall at the south entrance on Demelt.	Add pavement markings, signs, and curb cut/ramp	1	each	\$	1,400	\$1,400
Routes	yes	Two separate routes lead to the playground from Demelt Crescent, and a third from the adjacent cul de sac. All routes are 1.8m wide with slopes less than 10% grade and compacted gravel surfaces.	Provide a paved route along one of the access routes from Demelt (south route recommended), and maintain grounds to reduce foliage that can block the routes.	grading and paving (or other durable path surface)	85	lm	\$	100	\$8,500
Entry/ Exit Points	yes	A power pole is installed in the centre of the path at one of the entrances to the route to the playground. Wood borders/edging create a barrier. Recreational vehicles were observed parked in the lot (south access point on Demelt)providing access to the park. No level transition from routes to play space provided.	Enforce no parking at entrance to routes to playground. Provide level transitions from the routes to the play space.	Install curb ramp and theshold at the boundary of the play space	1	LS	\$	500	\$500
Ground Surface (play space)	no	Sand surrounded by wood borders/edging.	Replace sand under play structures with an acceptable material (see Key Feature recommendations in Summary report)	remove sand and install new ground surfacing with retainer/edging	50	m ²	\$	60	\$3,000
Play Structure	es no	No ground level component to the structures. All above ground components are accessed by steps, ladders or climbing challenges.	Replace the equipment with a playground set with ground level and above ground level components accessbile.	New play structure components including ramps or transfer systems	1	each	\$	30,000	\$30,000
Signs	no	No signage.	Install sign to identify the playground, and to describe restrictions and features of the play area.	design and install new sign(s)	1	each	\$	1,500	\$1,500
Lighting	yes	2 street lights. One on each of the two smaller entry pathways.	Consider playgrounds are not intended for use after dark.	No action					\$0
Benches	yes	There are two benches but they do not have arm rests	There should be at least one bench in the area with a back and arm-rests. See also notes above about routes and benches.	Install a new bench, or replace one of the existing benches, on firm level ground area		each	\$	2,200	\$0



red lines/arrows indicate main routes and access points







above: path to play space is blocked by electrical pole

left: play structyures are not accessible

Site Budget Total

\$44,900

PLAYGROUNDS DECEMBER 2017 Site: 12. Forrest Drive Playground

Audit Date: 7-Jul-17
Auditor: Aidan Kennedy

Element	A :!-!- 2	0	December delibera	Corres of World	0	Halla	11		Futural of Ocat
Element	Accessible?	Comments	Recommendations	Scope of Work	Quantity	Units	Unit	COST	Extended Cost
Parking	no	On street parking is located less than 5m to the playground	Designate an accessible stall on the interior of the circular	Add pavement markings, signs, and curb cut/ramp	1	each	\$	1,400	\$1,400
		area but no designated accessible stall.	drive to allow for easier loading and unloading.					,	, ,
Routes	yes	Routes leading from the entries to the play space boundary	Improve route surfacing from entry to playground to	grading and paving (or other durable path surface)					
		are roughly 1.5m wide. Surfacing is sand or grass and gravel	boundaries of play spaces	coordinated with work at Forrest Drive sport court.	60	lm	\$	100	\$6,000
		mix. Slope is less than 10%.							
Entry/ Exit	no	There are multiple entrances to the playground area (a	Modify gates to provide adequate clearances, grade and	Gate opening modifications surface and grading coordinated					
Points		basketball court is also located at this site). One entrance to	consider paving entries.	with work at Forrest Drive sports court					
		the playground area is aligned with a sidewalk crossing. Gate			2	LS	¢	600	\$1,200
		openings have inadequate clearance (post installed to block			Z	LS	Ф	600	\$1,200
		vehicles). Ground is very uneven near some of the entry /							
		exit points.							
Ground Surface	ce no	Mixture of packed sand, gravel and grass. Often very uneven.	Replace sand with an acceptable material (see Key Feature	install new ground surfacing and retaining borders					
(play space)			recommendations in Summary report)		200	2	Φ.	60	¢12.000
					200	m ²	D	60	\$12,000
Play Structure	es no	No ground level component to the structures. All above	Replace one existing play structure. Consider addition of	New play structure components including ramps or transfer					
		ground components are accessed by steps, ladders or	more sensory components (sound, textures).	systems	2	each	¢	30,000	\$60,000
		climbing challenges.			2	Cacii	φ	30,000	\$00,000
Signs	no	Basic regulatory signs are in place (i.e.no dogs allowed).	Install sign to identify the playground, and to describe	design and install new sign(s) coordinated wit Forrest Drive	1	each	¢	1,500	\$1,500
			restrictions and features of the play area.	sports court.	1	eacii	Φ	1,300	\$1,500
Lighting	yes	2 street light fixture on the interior of the park. 1 is near the	Consider playgrounds are not intended for use after dark.	No action					
		basketball court, and the other near the uneven greespace on							\$0
		the far side of the site.							
Benches	yes	5 benches and 1 picnic table. Benches located on concrete	There should be at least two benches in the area with a back	Install new benches, or replace two existing benches, on firm					
		pads and two are near accessible routes	and arm-rests. See also notes above about routes and	level ground area	2	each	\$	2,200	\$4,400
			benches.						



red lines/arrows indicate main routes and access points



sand is not a recommended ground surface for accessibility



Site Budget Total

\$86,500

sandy routes create barriers to accessibility

PLAYGROUNDS

Site: 13. Lamoureux Playground

Audit Date: 11-Jul-17
Auditor: Aidan Kennedy

Element	Accessible?	Comments	Recommendations	Scope of Work	Quantity	Units	Ur	nit cost	Extended Cost
Parking	no	There is on street parking located less than 30m from the playground site on Lamoureux Drive, but no designated accessible parking stalls.	Designate an accessible parking space as close to playground as possible.	Add pavement markings, signs, and curb cut/ramp	1	each	\$	1,400	\$1,400
Routes	no	The pathway leading from the street to the playground boundary is 1.2m wide with a slope less than 10 %. The surface is gravel and grass, and vegetation from neighbouring houses is encroaching on the path in some places. There was a temporary pipe with gravel cover creating an obstacle at the time of audit.		grading and paving (or other durable path surface)	60	lm	\$	100	\$6,000
Entry/ Exit Points	no	There is no curb cut at the street entry to the route to the playground, and no level transition from the route to the play space.	Provide curb cut at street, and level transition from the route to the play space.	Add curb cut at street, and install curb ramp and theshold at the boundary of the play space	2	LS	\$	500	\$1,000
Ground Surface (play space)	no	Sand surrounded by rubber borders/edging.	Replace sand with an acceptable material (see Key Feature recommendations in Summary report)	remove sand and install new ground surfacing with retainer/edging	200	m²	\$	60	\$12,000
Play Structures	no	No ground level component to the structures. All above ground components are accessed by steps, ladders or climbing challenges.	Replace the equipment with a playground set with ground level and above ground level components accessbile.	New play structure components including ramps or transfer systems	1	each	\$	30,000	\$30,000
Signs	no	Basic regulatory signs are in place (i.e.no dogs allowed).	Install sign to identify the playground, and to describe restrictions and features of the play area.	design and install new sign(s)	1	each	\$	1,500	\$1,500
Lighting	no	None	Consider playgrounds are not intended for use after dark.	No action					\$0
Benches	yes	1 bench and 1 picnic table	There should be at least one bench in the area with a back and arm-rests. See also notes above about routes and benches.	Install a new bench, or replace one of the existing benches, on firm level ground area	1	each	\$	2,200	\$2,200



red lines/arrows indicate main routes and access points



play equipment is not accessible



Site Budget Total

\$54,100

temporary barrier created across access route due to construction

PLAYGROUNDS DECEMBER 2017

Site: 14. McNiven Playground

Audit Date: 7-Jul-17 Auditor: Aidan Kennedy

Element	Accessible?	Comments	Recommendations	Scope of Work	Quantity	Units	Unit co	st Extended Cost
Parking	no	There is a parking lot located less than 30m from the playground area at the Yellowknife Arena/Ruth Inch Pool site, but there are no designated accessible parking stall close to the playground.	Provide accessible parking spots with proper signage and marking as close to the playground area as possible. This would also provide accessible parking for the Tennis courts.	Add pavement markings, signs, and curb cut/ramp	1	each	\$ 1	400 \$1,400
Routes	no	The playground area and play spaces can be reached from the Frame Lake Trail. Informal routes across sandy slopes lead to playspaces.	Install a formal path to connect the Frame Lake trail and the parking area at the Yellowknife Arena/Ruth Inch Pool site with the play spaces.	grading and paving (or other durable path surface)	150	lm	\$	100 \$15,000
Entry/ Exit Points	no	There are no level transitions from routes to play space ground surfaces.	provide level transitions from the routes to the play space.	install curb ramps and thesholds at the boundaries of the play spaces	2	LS	\$	600 \$1,200
Ground Surface (play space)	no	Soft sand with rubber retainer/edging around the more modern play areas, and wood curbs at older play area.	Replace sand with an acceptable material at each of the two play areas (see Key Feature recommendations in Summary report)	install new ground surfacing over natural sand base with retainer/edging	300	m ²	\$	60 \$18,000
Play Structures	no	No ground level component are included in the play structures. All above ground components are accessed by steps, ladders or climbing challenges.	Replace existing play structures with accessible ground level and above ground components. Consider addition of more sensory components (sound, textures).	New play structure components including ramps or transfer systems	3	each	\$ 30	.000 \$90,000
Signs	no	Basic regulatory signs are in place (i.e.no dogs allowed).	Install sign to identify the playground, and to describe restrictions and features of the play area.	design and install new sign(s)	1	each	\$ 1	500 \$1,500
Lighting	no	Closest ligthing is 1 street light on the Frame Lake Trail.	Consider playgrounds are not intended for use after dark.	No action				\$0
Benches	no	There is 1 bench near the modern playground area.	Benches in the area should have backs and arm-rests. See also notes above about routes and benches.	Install new benches on firm level ground area	2	each	\$ 2	200 \$4,400



red lines/arrows indicate main routes and access points



no level threshold over plastic sand retaining border



older play equipment and sand ground surface create barriers to accessibility

Site Budget Total \$131,500

PLAYGROUNDS DECEMBER 2017

Site: 15. Olexin Playground

Audit Date: 7-Jul-17
Auditor: Aidan Kennedy

Element	Accessible?	Comments	Recommendations	Scope of Work	Quantity	Units	Ur	nit cost	Extended Cost
Parking	yes	There is on street parking located less than 10m from the playground site. There are four designated accesssible parking spaces.	none	none		each	\$	1,400	\$0
Routes	no	The route to the play space from the public roadway includes a small bridge with steps going over a wate retention ditch. An alternate route goes through an outdoor exercise equipment area where the ground surface is shredded rubber	play space from the sidewalk.	grading and paving (or other durable path surface) and replace bridge structure	30	lm	\$	100	\$3,000
Entry/ Exit Points	no	There is a curb ramp in the sidewalk close to one of the entry points to the play ground. There is no fencing around the playground but there is a fence around the adjacent playing field with an opening that can be used to access the play spaces. No level transition from route to play space.	Provide level transitions from the routes to the play space.	add curb ramp and threshold at boundary of place spac	1	LS	\$	500	\$500
Ground Surface (play space)	no	Sand. Uneven in some places.	Replace sand with an acceptable material (see Key Feature recommendations in Summary report)	remove sand and install new ground surfacing with retainer/edging	100	m ²	\$	60	\$6,000
Play Structures	no	No ground level component to the structures. All above ground components are accessed by steps, ladders or climbing challenges. Exercise equipment does not appear to be accesible either.	Replace the equipment with a playground set with ground level and above ground level components accessbile.	New play structure components including ramps or transfer systems	1	each	\$	30,000	\$30,000
Signs	no	No signage	Install sign to identify the playground, and to describe restrictions and features of the play area.	design and install new sign(s)	1	each	\$	1,500	\$1,500
Lighting	no	All lighting is street lighting.	Consider playgrounds are not intended for use after dark.	No action					\$0
Benches	no	There is a picnic table situated at a distance from the play structures, but no bench immediately adjacent.	There should be at least one bench in the area with a back and arm-rests. See also notes above about routes and benches.	Install a new bench on a firm level ground area	1	each	\$	2,200	\$2,200



red lines/arrows indicate main routes and access points



all above ground play equipment is not accessible



barriers along route to playground include a small bridge and sandy surface

\$43,200

Site: 16. Con Mine Playground

Audit Date: 11-Jul-17 Auditor: Aidan Kennedy

Element	Accessible?	Comments	Recommendations	Scope of Work	Quantity	Units	U	nit cost	Extended Cost
Parking	no	There is on street parking located less than 5m away from the playground, but no designated accessible parking stall.		Add pavement markings, signs, and curb cut/ramp	1	each	\$	1,400	\$1,400
Routes	no	Two routes to the playground are provided from residential streets (no sidewalks). Ground surface is rough, with weeds growing up through gravel.	Improve route surfacing from entry to playground to boundaries of play spaces	grading and paving (or other durable path surface)	80	lm	\$	100	\$8,000
Entry/ Exit Points	no	Playground is fenced and has very narrow entry points through fence openings - clearance of 900 mm but requires a tight turn. The dirt surface is uneven. No level transition from routes to play space.	, , ,	Gate opening modifications and install curb ramps and thesholds at the boundary of the play space		LS	\$	600	\$0
Ground Surface (play space)	e no	Sand surrounded by rubber borders/edging.	Replace sand with an acceptable material (see Key Feature recommendations in Summary report)	remove sand and install new ground surfacing with retainer/edging	175	m ²	\$	60	\$10,500
Play Structures	no	No ground level component to the structures. All above ground components are accessed by steps, ladders or climbing challenges.	Replace the equipment with a playground set with ground level and above ground level components accessbile.	New play structure components including ramps or transfer systems	1	each	\$	30,000	\$30,000
Signs	no	No signs	Install sign to identify the playground, and to describe restrictions and features of the play area.	design and install new sign(s)	1	each	\$	1,500	\$1,500
Lighting	no	None .	Consider playgrounds are not intended for use after dark.	No action					\$0
Benches	no	There are no benches.	There should be at least one bench in the area with a back and arm-rests. See also notes above about routes and benches.	Install a new bench on firm level ground area	1	each	\$	2,200	\$2,200





all above ground play equipment is not accessible



\$53,600

gate opening requires a tight turn, and path is overgrown

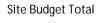
red lines/arrows indicate main routes and access points

PLAYGROUNDS DECEMBER 2017

17. Grace Lake North Playground 11-Jul-17 Site:

Audit Date: Auditor: Aidan Kennedy

Element	Accessible?	Comments	Recommendations	Scope of Work	Quantity	Units	Uni	it cost	Extended Cost
Parking	no	On street parking located less than 2m away from the playground, but no designated accessible parking stall.	Provide at least two accessible parking spaces as close to the park as possible.	Add pavement markings, signs, and curb cut/ramp	1	each	\$	1,400	\$1,400
Routes	no	Relatively wide (greater than 1.5 m) level gravel surface across playground (slope less tha 10%) connects play area with roadway. Wood curb/retainer separates route from adjacent playground area.	Grade routes or provide level transitions to adjacent playground area.	grading and possibly some resurfacing	20	lm	\$	100	\$2,000
Entry/ Exit Points	no		Provide curb cut at street, and level transition from the route to the play space.	Install curb ramp and threshold at the boundary of the play space	1	LS	\$	500	\$500
Ground Surface (play space)	no	Sand surrounded by rubber and wood borders/edging.	Replace sand with an acceptable material (see Key Feature recommendations in Summary report)	remove sand and install new ground surfacing with retainer/edging	175	m ²	\$	60	\$10,500
Play Structures	no	No ground level component to the structures. All above ground components are accessed by steps, ladders or climbing challenges.	Replace the equipment with a playground set with ground level and above ground level components accessbile.	New play structure components including ramps or transfer systems	1	each	\$	30,000	\$30,000
Signs	no	No signs.	Install sign to identify the playground, and to describe restrictions and features of the play area.	design and install new sign(s)	1	each	\$	1,500	\$1,500
Lighting	no	None.	Consider playgrounds are not intended for use after dark.	No action					\$0
Benches	no	Picnic table.	There should be at least one bench in the area with a back and arm-rests. See also notes above about routes and benches.	Install a new bench on firm level ground area	1	each	\$	2,200	\$2,200













red lines/arrows indicate main routes and access points

play structures are not accessible

level change with no ramp threshold over rubber retaining edges

PLAYGROUNDS DECEMBER 2017 Site: 1. McNiven Tennis Courts

Audit Date: 7-Jul-17 Auditor: Aidan Kennedy

Elements	Accessible?	Comments	Recommendations	Scope of Work	Quantity	Units	Uni	t cost	Extended Cost
Parking	no	Adjacent parking lot (at Yellowknife Community Arena/Ruth Inch Pool site) is less than 30m away from the facility. There are no designated accessible parking stalls.	Designate an accessible parking stall near one entry/exit point Connect the access aisle to an accessible route.	. Add pavement markings, signs, and curb cut/ramp (see also parking identified for McNiven playground).	1	each	\$	1,400	\$1,400
Routes	no	There are three routes leading to the tennis court entrances. Stairs lead to a clubhouse and outdoor seating area. One route is a direct connection to the tennis courts from the parking lot. The second route is a soft sand pathway, with a marked level change wher it meets the parking area. The third route connects the courts to the sidewalk along 50th Ave via a narrow path (less than 1.5 m wide) that is partially paved, with steep transition from sidewalk to path.	recommended.	grading and surfacing coordinated with work to improve routes to McNiven playground, and replace existing stairs with a ramp	70	lm	\$	100	\$7,000
Entry / Exit Points	no	There are two entry and exit points. One is kept locked, and the one closest to the club house was open at the time of the audit.				LS			\$0
Design /Ground Surface	yes	Tennis court surface was flat, in good condition without any cracks or damage to the surface.	none	none		m ²	\$	60	\$0
Amenities / Equipment	no	There is a small clubhouse with an outdoor seating area, that can only be reached by stairs. The tennis nets are not easily adjustable.	Provide adjustable nets to allow for more inclusive sport activities at this central location. See above (routes) for recommendations related to clubhouse access.	replace nets	2	each	\$	10,000	\$20,000
Signs	no	No signs identifying the court or accessible features provided.	Install sign to identify the court, and to describe accessible features and any restrictions.	design and install new sign(s)	1	each	\$	1,500	\$1,500
Lighting		Street lights on Franklin Ave, but do not face the Tennis court area.	Consider that tennis is typically played when natural light is adequate in summer months. Consider adding lighting if it could extend the seasonal hours of use.	none	0	each			\$0
Benches	no	There are 6 benches inside the tennis courts.	Provide benches with backs and arm-rests inside the tennis court to provide rest areas at each side of the courts.	remove existing and install new benches	2	each	\$	2,200	\$4,400







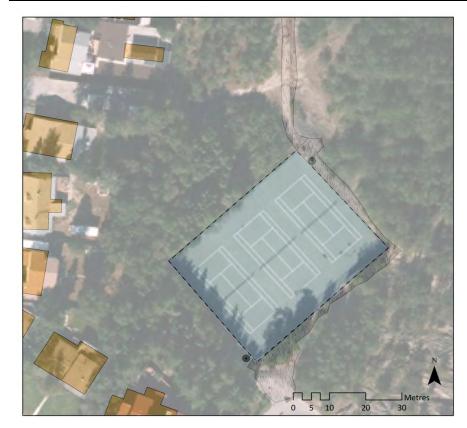
route to clubhouse and adjacent playground clubhouse is accessible only by stairs

Site Budget Total \$34,300

Site: 2. Sombe K'e Tennis Courts

Audit Date: 10-Jul-17 Auditor: Beth Cowan

Element	Accessible?	Comments	Recommendations	Scope of Work	Quantity	Units	U	nit cost	Extended Cost
Parking	no	On-street parking. No designated accessible parking stalls.	Designate an accessible parking stall off the Matonabee Street laneway. Connect the access aisle to an accessible route.	t Add pavement markings, signs, and curb cut/ramp	1	each	\$	1,400	\$1,400
Routes	no	The tennis courts can be reached from the paved section of the Frame Lake Trail, and from the laneway behind Matonabee Street. The routes are narrow (1.5 m or less) and uneven with a steep slope/drop from the lane.	upgrade routes to provide acceptable slopes and widths	clearing, grading, surfacing	60	lm	\$	150	\$9,000
Entry / Exit Points	no	The 2 gated entrances have clearances of 1.13 m and 753 mmm, and the transition from the route to the court is not level or continuous.	Install wider access gates, and provide level continous surface at transition.	Modify entrance/exit gates.	2	LS	\$	5,000	\$10,000
Ground Surface	yes	Court surfaces are in reasonably good condition. Some cracks and broken surfaces.	Court maintenance	maintenance	0	m ²	\$	60	\$0
Amenities / Equipment	no	Nets are provided. Heights not adjustable.	Consider providing adjustable height nets if this would allow for more inclusive sport.	new tennis net stands	1	each	\$	30,000	\$30,000
Signs	no	No signs identifying the court or acccesible features provided.	Install sign to identify the court, and to describe accessible features and any restrictions.	design and install new sign(s)	1	each	\$	1,500	\$1,500
Lighting		No lighting is provided	Consider that tennis is typically played when natural light is adequate in summer months. Consider adding lighting if it could extend the seasonal hours of use.	none	0				\$0
Benches	no	No benches or seating area provided.	Provide benches with backs and arm-rests inside the tennis court to provide rest areas.	install new benches	4	each	\$	2,200	\$8,800





there are no benches in the court area



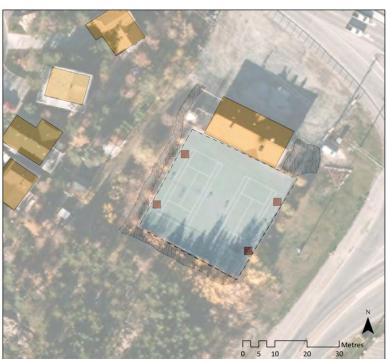
trail from laneway includes a steep drop limited room to manoeuvre at the entrance gate

\$60,700

Site: 3. Reservoir Tennis Courts

Audit Date: 12-Jul-17 Auditor: Aidan Kennedy

Element	Accessible?	Comments	Recommendations	Scope of Work	Quantity	Units	Ur	nit cost	Extended Cost
Parking	no	There are no parking spaces provided for the tennis courts. The closest available parking is more than 30m away, across Kam Lake Road at the multi-plex and fieldhouse.	It may not be possible to provide accessible parking close to this tennis court. Removing barriers at other tennis courts could better meet City accessibility goals.	none	0	each	\$	1,400	\$0
Routes	no	The only route to the courts has a grade much greater than 10%, is washed out, and the surface is rough and uneven.	It may not be possible to provide an easily accessible route to this tennis court. Removing barriers at other tennis courts could better meet City accessibility goals.	none	0	lm	\$	100	\$0
Entry / Exit Points	no	Main entry and exit point is a single gate with inadequate clearnace (1m) located at a steep drop-off. A secondary gate is not accessible and was locked at time of audit.	Increase the gate opening and route/landing area.	modify gate	1	LS			\$0
Ground Surface	no	The tennis courts are in poor shape. The concrete is cracked and uneven in multiple places.	maintenance or replacemet of the court surface is required, but recommended only if other barriers at this site are removed	none	0	m^2	\$	60	\$0
Amenities / Equipment	no	Nets are not easily adjustable.	only modify if a decision is made to remove parking and route barriers	none	0	each	\$	30,000	\$0
Signs	no	No signs are provided.	Provide a sign at the beginning of the route to the court that provides information about route and court conditions to allow users to decide whether they are capable of accessing.	design and install new sign(s)	1	each	\$	1,500	\$1,500
Lighting		No lighting is provided.	Consider that tennis is typically played when natural light is adequate in summer months.	none					\$0
Benches	no	There are 2 benches located at each courts (4 total)	replace one bench in each court with benches with backs and arm-rests to provide rest areas.	remove existing benches and install new	2	each	\$	2,200	\$4,400





tennis courts



Site Budget Total





4. School Draw Basketball Court 10-Jul-17 Site:

Audit Date: Beth Cowan Auditor:

Elements	Accessible?	Comments	Recommendations	Scope of Work	Quantity	Units	Un	it cost	Extended Cost
Parking	no	On-street parking available. No designated accessible parking stall.	Designate an accessible parking stall near one entry/exit point. Connect the access aisle to an accessible route.	Add pavement markings, signs, and curb cuts/ramp (see also parking identified for School Draw playground).	1	each	\$	1,400	\$1,400
Routes	no	Road approach only (sidewalk is on opposite side of street). No formal path between the basketball court. Short area of uneven grass with sand.	A durable surface is needed to connect the baseketball court with the entrance point	grading and paving (or other durable path surface) coordinated with route to the adjacent playground	5	lm	\$	100	\$500
Entry / Exit Points	no	Entry point has a 4 m gate entrance. The curb ramp needed repairs at the time of the audit.	The curb ramp was recently replaced/repaired.	none	0	LS	\$	500	\$0
Ground Surface	e no	Asphalt surface is slightly uneven, with minimal cracking.	Resurface as part of routine maintenance schedule.	maintenance	0	m^2	\$	60	\$0
Amenities / Equipment	no	Basetball hoops are at set height.	Provide adjustable or multiple height hoops if this would increase opportunities for inclusive sports.	replace basketball hoops	2	each	\$	5,000	\$10,000
Signs	no	No signs identifying the site or accessibility features are provided	Install sign to identify the court, and to describe accessible features and any restrictions.	design and install new sign(s) coordinated with work at adjacent playground.	1	each	\$	1,500	\$1,500
Lights			Consider that courts are used primarily when natural light is adequate in summer months.	none	0				\$0
Benches	no	There is one bench on the site facing the adjacent playground.	Provide new benches with backrests and arm rests that can be reached from an accessible route, and locate to allow views of basketball court.	_	2	each	\$	2,200	\$4,400





sidewalk curb incorporate ramp but route to paved court is rough and overgrown


\$17,800

Site Budget Total

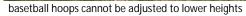
Site: 5. Forrest Drive Basketball Court

Audit Date: 7-Jul-17
Auditor: Aidan Kennedy

Elements	Accessible?	Comments	Recommendations	Scope of Work	Quantity	Units	Un	it cost	Extended Cost
Parking	no	There is on street parking located less than 5m from the basketball court, but designated accessible parking stall.	Designate an accessible parking stall near one entry/exit point. Connect the access aisle to an accessible route.	Add pavement markings, signs, and curb cut/ramp coordinated with work at adjacent playground.	1	each	\$	1,400	\$1,400
Routes	no	Routes from the public roadway to the sports court are across grass and sand surfaces.	A durable surface is needed to connect the baseketball court with the entrance point. A continuous route to benches is also needed.	grading and paving (or other durable path surface) coordinated with work at adjacent playground	20	lm	\$	100	\$2,000
Entry / Exit Points	no	There are multiple entrances to the basketball court area (a playground is also located at this site). One entrance to the area is aligned with a sidewalk crossing. Gate openings have inadequate clearance (post installed to block vehicles). Ground is very uneven near some of the entry / exit points.	Modify gates to provide adequate clearances, grade and consider paving entries.	Gate opening modifications surface grading and paving coordinated with work at adjacent playground.	2	LS	\$	500	\$1,000
Ground Surface	no	Asphalt is cracked and bubbling and there is a steep lip of asphalt around the entire court. Nets are non-adjustable.	Fill cracks and repaint court, and ensure lip around is more gradually leveled.	maintenance	0	m ²	\$	60	\$0
Amenities / Equipment	no	Basetball hoops are at set height.	Provide adjustable or multiple height hoops if this would increase opportunities for inclusive sports.	replace basketball hoops	2	each	\$	5,000	\$10,000
Signs	no	No signs identifying the site or accessibility features are provided	Install sign to identify the court, and to describe accessible features and any restrictions.	design and install new sign(s) coordinated with Forrest Drive playground.	1	each	\$	1,500	\$1,500
Lighting		There are 2 street lights. Neither are immediately beside the court.	Consider that courts are used primarily when natural light is adequate in summer months.	none	2				\$0
Benches	no	There are no benches near the basketball court.	Provide one or two new benches with backrests and arm rests and locate to allow views of basketball court.	install new benches on firm level ground surface	2	each	\$	2,200	\$4,400









\$20,300

Site Budget Total

entrance gateway with post intended to block vehicles

Site: 6. Latham Island Basketball Court

Audit Date: 11-Jul-17 Auditor: Beth Cowan

Elements	Accessible?	Comments	Recommendations	Scope of Work	Quantity	Units	Unit	t cost	Extended Cost
Parking	no	On-street parking. No designated accessible parking spaces.	Designate an accessible parking stall near one entry/exit point. Connect the access aisle to an accessible route.	Add pavement markings, signs, and curb cuts/ramp coordinated with work at adjacent Otto Drive playground and Latham Island sports field (could be shared).	1	each	\$	1,400	\$1,400
Routes	no	Sidewalks along Hearne Hill Road and Otto Drive lead to gated park entrances. There are no formal pathways in the park space.	Review park layout and provide formal paths from designated parking area to playspace (see also playground, and sports court located at this park). Routes should also extend to benches and picnic tables.	grading and paving (or other durable path surface) coordinated with work at Otto Drive playground and Latham Island sports court	20	lm	\$	100	\$2,000
Entry / Exit Points	no	Gated entrance with 4 m clearance but is locked. Narrow pedestrian gravel path around the gate with 0.720 m of clearance.	Unlock gate with one half open (2 m clearance). Pave the entrance.		2	LS	\$	500	\$1,000
Ground Surface	yes	Paved asphalt sports court surface is in good condition with wood retaining border level with surrounding ground surface at high end of the sloping site.			0	m²	\$	60	\$0
Amenities / Equipment	no	Basetball hoops are at set height.	Provide adjustable or multiple height hoops if this would increase opportunities for inclusive sports.	replace basketball hoops	2	each	\$	5,000	\$10,000
Signs	no	No signs identifying the site or accessibility features are provided	Install sign to identify the court, and to describe accessible features and any restrictions.	design and install new sign(s) coordinated with work at adjacent Otto Drive playground.	1	each	\$	1,500	\$1,500
Lighting		Street lights along Hearne Hill Rd. One overhead light at the entrance to the park. No lights on the sports court.	Consider that courts are used primarily when natural light is adequate in summer months.	none	0				\$0
Benches	yes	There are no benches located near the basketball court.	Provide benches that would allow users to watch the basketball court, and located on an accessible route.	install new benches on firm level ground surface (ccordinate with work identified for Latham Island sports field).	2	each	\$	2,200	\$4,400





view of basketball court from north entry



vehicle access gate pedestrians have worn a pathway to the left of the vehicle barrier

Site: 7. Fritz Theil Volleyball Court

Audit Date: 10-Jul-17
Auditor: Beth Cowan

Elements	Accessible?	Comments	Recommendations	Scope of Work	Quantity	Units	Un	it cost	Extended Cost
Parking	no	Gravel parking lot shared by the Raquet club and Fritz sports field. There are no designated accessible parking stalls.	Designate an accessible parking stall near the entry/exit point. Connect the access aisle to an accessible route.	Pave the area for a stall and access aisle (or provide other compact surface), add pavement markings, signs, and curb cut/ramp (see also parking identified for Fritz Theil baseball diamonds).	1	each	\$	2,500	\$2,500
Routes	no	Paths in the park area are compacted gravel with wood retaining edges. Surfaces are worn and	Resurface paths, and extend paths to the volleyball court and benches.	grading and surfacing	30	lm	\$	100	\$3,000
Entry / Exit Points	no	The volleyball court is within a fenced park area. The fence opening provides adequate clearance, but the ground is uneven and rutted.	improve ground surface at fence opening as part of route improvements	coordinate with work identified for Fritz Theil playground		LS			\$0
Ground Surface	no	Sand court.	Replace sports court surface with an		200	m ²	\$	60	\$12,000
Amenities / Equipment	yes	Volley ball nets are installed on posts that can be adjusted for height. Washroom facilities are available, but only open when baseball games are taking place (operated by the Softball Association).	· ·	(see work identified for Fritz Theil sports field)	0	Allow	\$	30,000	\$0
Signs	no	There are numberous regulatory signs (i.e. keep dogs leashed, user behaviours) on site. There are no signs with information about accessibility features or restrictions.	Install sign to identify the court, and to describe accessible features and any restrictions. Signs should also be posted with information about washroom access.	design and install new sign(s) coordinated with Fritz Theil sports fields.	1	each	\$	1,500	\$1,500
Lighting		There is no outdoor lighting in the area.	Consider that courts are used primarily when natural light is adequate in summer months.	none					\$0
Benches	yes	There are two benches on concrete pads that are not level with surrounding grass. Benches are not located along an accessible path, and do not have backs or armrests.	Provide benches with back and arm rests, that can be reach from an accessible route.	install new bench on firm level ground area	1	each	\$	2,200	\$2,200





Site Budget Total \$21,200

8. Sombe K'e Volleyball Court 10-Jul-17 Site:

Audit Date: Beth Cowan Auditor:

Elements	Accessible?	Comments	Recommendations	Scope of Work	Quantity	Units	Ur	nit cost	Extended Cost
Parking	no	The parking area closest to the volley ball is reserved for private monthly paid parking only. The nearest designated accessible parking is by City Hall.	Designate an accessible parking stall near the entry/exit point to the park area. Connect the access aisle to an accessible route.	Pave the area for a stall and access aisle (or provide other compacted surface), add pavement markings, signs, and curb cut/ramp (see also parking identified for Somba K'e playground).	1	each	\$	2,500	\$2,500
Routes	yes	Frame Lake Trail is paved and 2 m wide. Good condition.	Extend paved path towards Sombe K'e playground to provide a second entry point. Widen path to provide access to the benches on the court.		20	lm	\$	100	\$2,000
Entry / Exit Points	yes	Good condition paved path next to courts.	N/A			LS			\$0
Ground Surfac	e no	Sand court.			200	m²	\$	60	\$12,000
Amenities / Equipment	no	Volley ball nets are installed on posts that can be adjusted for height.	none	none	0	allow	\$	5,000	\$0
Signs	no	There are no signs	Install sign to identify the court, and to describe accessible features and any restrictions.	design and install new sign(s)	1	each	\$	1,500	\$1,500
Lighting		No lights. Overhead lights on Frame Lake Trail.	Consider that courts are used primarily when natural light is adequate in summer months.	none	0				\$0
Benches	no	There are two benches overlooking the volleyball area, mounted on concrete pads that are not level with surroundin grass. Benches are not located along an accessible path, and do not have backs or armrests.	Provide benches with back and arm rests, that can be reach g from an accessible route.	replace existing benches on firm level ground areas	2	each	\$	2,200	\$4,400







Site Budget Total

\$22,400

no nearby benches with armrests and backrests access route does not connect to bench base

9. Jeske Crescent Basketball Court 11-Jul-17 Site:

Audit Date: Aidan Kennedy Auditor:

Element	Accessible?	Comments	Recommendations	Scope of Work	Quantity	Units	Ur	nit cost	Extended Cost
Parking	no	There is on street parking less than 5m from the courts, but no designated parking stalls.	Designate an accessible parking stall adjacent to court. Connect the access aisle to an accessible route.	Add pavement markings, signs, and curb cut/ramp	1	each	\$	1,400	\$1,400
Routes	no	There is no durable surface route between the roadway and the court surface.	Add a short section of pavement to connect the roadway to the court surface.	grading and paving	10	lm	\$	100	\$1,000
Entry / Exit Points	no	There is no fencing around the site. There are no curb ramps.	Provide curb cut and ramp at permiter of play area.	add curb cut/ramp	1	LS	\$	500	\$500
Ground Surface	e no	This basketball court is only a half court with one net. Net is non-adjustable. Surface is in poor condition with cracks and bubbling.	Fill cracks and repaint surface.	maintenance	0	m²	\$	60	\$0
Amenities / Equipment	no	There is one basketball hoop at a set height.	Provide adjustable or multiple height hoop if this would increase opportunities for more inclusive use.	replace basketball hoop	1	each	\$	5,000	\$5,000
Signs	no	<u> </u>	Install sign to identify the court, and to describe accessible features and any restrictions.	design and install new sign(s)	0	each	\$	1,500	\$0
Lighting		There is existing street lighting around the roundabout, but nothing directly on the court.	Consider that courts are used primarily when natural light is adequate in summer months.	none					\$0
Benches	no	There are no benches.	Provide a bench with back and arm rests that can be reached from an accessible route.	install new bench on firm level ground area	1	each	\$	2,200	\$2,200







sports court 'island' is surrounded by raised curbs

\$10,100

Site: 1. Ecole St. Joseph Soccer Field

Audit Date: 10-Jul-17 Auditor: Aidan Kennedy

Element	Accessible?	Comments	Recommendations	Scope of Work	Quantity	Units	Unit	cost	Extended Cost
Parking	no	There is on street parking within 20m from two entry points to the soccer field but no designated accesible parking.	Designate an accessible on-street parking stall near at least one entry/exit point (or in the school parking lot if the City has a shared use agreement with the School). Connect the access aisle to an accessible route.	Add pavement markings, signs, and curb cut/ramp.	1	each	\$	1,400	\$1,400
Routes	yes	The route from public sidewalks or on-street parking to the soccer field is over an uneven gravel/grass pathway. The width of the path is acceptable (1.5 to 2 m wide) and the ground is level.	Re-surface the pathway	paving (or other durable path surface)	30	lm	\$	100	\$3,000
Entry / Exit Points	yes	Openings in fencing around sports fields are 1.1m or 0.9 m wide. Most of the gates were found locked at the time of the audit	Install wider access gates to provide minimum clearance, and provide level continous surface at transition.	Modify entrance/exit gates.	2	LS	\$	600	\$1,200
Field Surfaces	yes	Grass field surface is in good condition with a fairly even surface.	none	none	0	m ²	\$	60	\$0
Amenities / Equipment	no	Soccer equipment is moveable and adjustable.	none	none	0	Allow			\$0
Signs		There is a park name sign, and regulatory signs (i.e. restricting dogs) but no other identification or information signs.	Install sign that describes restrictions and features of the sport field.	design and install new sign(s)	1	each	\$	1,500	\$1,500
Lighting	no	There are 4 street lights but they all face the road.	Consider that courts are used primarily when natural light is adequate in summer months.	none	0				\$0
Benches	yes	There is only one bench in the area, without backrest or armrests.	Provide benches with back and arm rests that can be reached from an accessible route, for spectators and as rest areas.	install new benches on firm level ground area	4	each	\$	2,200	\$8,800





SE Entrance to sports field

Site Budget Total \$15,900

SPORTS FIELDS DECEMBER 2017

Site: 2. Sir John Franklin

Audit Date: 10-Jul-17
Auditor: Beth Cowan

Element	Accessible?	Comments	Recommendations	Scope of Work	Quantity	Units	Uni	t cost	Extended Cost
Parking	no	A school staff and student parking lot is located next to the field, and on street parking is available on 52nd Ave and 49th St. No accessible parking spaces.	Designate an accessible parking stall near at least one entry/exit point. Connect the access aisle to an accessible route.	Add pavement markings, signs, and curb cut/ramp.	1	each	\$	1,400	\$1,400
Routes	yes	The field can be accessed from the street and sidewalks along 52nd Avenue or 49th St., or from the paved school parking loom There is also a rough gravel route around the perimeter of the field.	t. perimeter route to provide access to benches, and/or serve as	paving (or other durable path surface) to provide access to benches (or consider increasing to 300 m to allow for perimeter route)	30	lm	\$	100	\$3,000
Entry / Exit Points	no	There are 4 offset gate entrances where initial clearance of 1.2 m is adequate, but then narrows to 900 mm and requires	Gates need to be modified to provide minimum clearances and to remove tight turns	Modify gates	4	LS	\$	600	\$2,400
Field Surfaces	no	Grass surface.	none	maintenance	0	m ²	\$	60	\$0
Amenities / Equipment	no	No permanently installed equipment on site.	none	none	0	Allow	\$	5,000	\$0
Signs		No signs identifying the site or accessibility features are provided	Install sign to identify the field and to describe accessible features and any restrictions.	design and install new sign(s)	1	each	\$	1,500	\$1,500
Lighting	yes	Two overhead lights on the field. Street lights within the parking and on 49th St.	Consider that fields are used primarily when natural light is adequate in summer months.	none	0				\$0
Benches	no	No benches.	Provide benches with back and arm rests that can be reached from an accessible route, for spectators and as rest areas.	install new benches on firm level ground surface	4	each	\$	2,200	\$8,800





Entrance from 52nd Avenue

Site Budget Total \$17,100

SPORTS FIELDS DECEMBER 2017

Site: 3. Parker Baseball Diamonds

Audit Date: 12-Jul-17 Auditor: Aidan Kennedy

Element	Accessible?	Comments	Recommendations	Scope of Work	Quantity	Units	Uni	it cost	Extended Cost
Parking	no	diamonds, but no designated accessible parking.	Designate an accessible parking stall near at least one entry/exit point. Connect the access aisle to an accessible route.	Add durable surface in parking area, pavement markings, signs, and curb cut/ramp (see also parking identified for playground at Parker Park).	1	each	\$	1,400	\$1,400
Routes	yes	A route from the parking lot runs between the two baseball diamonds. The route is approximately 5 m wide with a slope less than 10%, but the surface is uneven, sandy or muddy in places.	Improve the surface of the existing access route from the parking lot to the baseball diamonds.	paving (or other durable surface) coordinated with work identified for Parker Park playground.	90	lm	\$	100	\$9,000
Entry / Exit Points	yes	Pedestrians can reach spectator area from parking lots. There are multiple entry and exit points into to the baseball diamonds: larger service gates with 4m clearances, and pedestrian gates with 1 m clerances.	None	none	0	LS	\$	600	\$0
Field Surface	yes	The baseball diamond surfaces are in very good condition.	none	maintenance		m ²	\$	60	\$0
Amenities / Equipment	no	There is a portable washroom unit on site, but it is not accessible. Door width is 0.60m.	Provide an accesible portable unit.	assume this can be provided by rental	0	Allow	\$	30,000	\$0
Signs			Install sign that describes restrictions and features of the sport field.	design and install new sign(s) coordinated with work identified for Parker Park playground.	1	each	\$	1,500	\$1,500
Lighting	no	None.	Consider that fields are used primarily when natural light is adequate in summer months.	none					\$0
Benches / Spectator seating	yes	There are 5 sets of spectator stands located around the site. The height of the lowest bench seat is 50 cm, with a depth of 30 cm.	Provide benches with back and arm rests that can be reached from an accessible route, adjacent to existing spectator seating	install new benches on firm level ground surface	4	each	\$	2,200	\$8,800





View of spectator area and gate entrance to ball diamond

Site Budget Total \$20,700

SPORTS FIELDS DECEMBER 2017

Site: 4. Fritz Theil Baseball Diamonds

Audit Date: 10-Jul-17 Auditor: Beth Cowan

Element	Accessible?	Comments	Recommendations	Scope of Work	Quantity	Units	111	nit cost	Extended Cost
Parking	no	Gravel parking lot for Raquet Club and field.	Designate an accessible parking stall near at least one	Add durable surface in parking area, pavement markings, signs, and curb cut/ramp (see also parking identified for playground and sports court at Fritz Theil Park).	1	each	\$	1,400	\$1,400
Routes	no	wide central alley between the two ball diamonds also accessed from Stout Road. There is a raised wooden deck in	preparation and service, maintenance equipment traffic and	grading and paving (or other durable surface)	120	lm	\$	200	\$24,000
Entry / Exit Points	no	Stout Rd. entrance from the street to the gravel interior path has a deep ditch. All entry points are gravel. Gates onto the field are 1.15 m wide.	install a culvert to allow for a continuous path of travel at the entrance to central alley from Stout Road	culvert and surfacing	2	LS	\$	600	\$1,200
Field Surface	yes	Grass outfield and cinder infield.	none	maintenance	0	m ²	\$	60	\$0
Amenities / Equipment	yes	Washroom facilities are available, but only open when baseball games are taking place (operated by the Softball Association). Doorway width 840mm, and there is a level change at the threshold.	Replace door to washroom and provide level or ramp transition.	modifications to existing washrooms (see also work identified for Fritz Theil sports court).	1	Allow	\$	30,000	\$30,000
Signs		There is a park name sign, and regulatory signs (i.e. restricting dogs) but no other identification or information signs.	Install sign that describes restrictions and features of the sport field. Post information about washroom access.	design and install new sign(s) coordinated with work identified for Fritz Theil playground and sports court.	2	each	\$	1,500	\$3,000
Lighting	no	No lighting. Street lights along the access routes.	Consider that fields are used primarily when natural light is adequate in summer months.	none	0				\$0
Benches	yes	There are three sets of spectator stands and two sets of benches for each field. Not located on accessible route.	Provide benches with back and arm rests that can be reached from an accessible route, adjacent to existing spectator seating	install new benches on firm level ground surface	4	each	\$	2,200	\$8,800





Spectator area and entrance to ball diamond

Site Budget Total \$68,400

SPORTS FIELDS

DECEMBER 2017

Site: 5. Tommy Forrest Baseball Diamond

Audit Date: 11-Jul-17
Auditor: Aidan Kennedy

Element	Accessible?	Comments	Recommendations	Scope of Work	Quantity	Units	Unit	cost	Extended Cost
Parking	no		Designate accessible parking stalls near at least one entry/exit point close to the spectator bleachers. Connect the access aisle to an accessible route.	Add durable surface in parking area with pavement markings, signs, and curb cut/ramp.	2	each	\$	1,400	\$2,800
Routes	yes			grading and paving (or other durable surface), and relocate bleachers	120	lm	\$	100	\$12,000
Entry / Exit Points	yes	There are four gated entries to spectator areas, with clearance ranging from 600 mm to 1.5 m. Entry to player areas provide minimal clearances (450 to 90mm) and present level changes.	All gates need to provide adequate clearances.	Gate and fence opening modifications	4	LS	\$	600	\$2,400
Field Surfaces	no	The field was upgraded in 2015.	none	none	0	m ²	\$	60	\$0
Amenities / Equipment	no	There are some auxillary storage buildings, and an ATM located on a slope above an uneven dirt road.	ATM should be accessible from a level ground surface	relocate ATM	1	Allow	\$	500	\$500
Signs		There is a park name sign, and regulatory signs (i.e. restricting dogs) but no other identification or information signs.	Install sign that describes restrictions and features of the sport field.	design and install new sign(s)	2	each	\$	1,500	\$3,000
Lighting	no	There are 2 street lights on the paved pathway, but none on the field.	Consider that fields are used primarily when natural light is adequate in summer months.	none	0				\$0
Benches	yes	There are spectator stands and 9 picnic tables on the site.	Provide benches with back and arm rests that can be reached from an accessible route, for spectators and near amentiy	install new benches on firm level ground surface	6	each	\$	2,200	\$13,200





Spectator area showing bleachers, ATM and uneven gravel roadway

Site Budget Total \$33,900

6. Latham Island Sports Field 11-Jul-17 Site:

Audit Date: Auditor: Beth Cowan

Element	Accessible?	Comments	Recommendations	Scope of Work	Quantity	Units	Unit co	st Extended Cost
Parking	no	On-street parking. No designated accessible parking spaces.	Designate an accessible parking stall near one entry/exit point. Connect the access aisle to an accessible route.	Add pavement markings, signs, and curb cuts/ramp coordinated with work at adjacent Otto Drive playground and Latham Island sports court (could be shared).	1	each	\$ 1	400 \$1,400
Routes	yes	park entrances. There are no formal pathways in the park space.	Review park layout and provide formal paths from designated parking area to playspace (see also playground, and sports court located at this park). Routes should also extend to benches and picnic tables.	grading and paving (or other durable path surface) coordinated with work at Otto Drive playground and Latham Island sports court	20	lm	\$	100 \$2,000
Entry / Exit Points	no	The field can be accessed from Hearne Hill Road, or Otto Drive. The fence opening off of Hearne Hill Road provides pedestrian access with minimal (700 mm) clearance. There is a 4m wide vehicle access gate on Otto Drive that is kept locked, but there is 700 mm wide path to the right of the gate that is used by pedestrians.	Fence opening and gates need to provide adequate clearances.	Gate and fence opening modifications coordinated with work identified at Otto Drive playground and Latham Island sports court.	2	LS	\$	600 \$1,200
Field Surface	yes	Surface is uneven grass.	none	none		m ²	\$	60 \$0
Amenities / Equipment	no	Two soccer nets are installed on site.	none	none		Allow	\$ 30	000 \$0
Signs		There is a park name sign, and regulatory signs (i.e. restricting dogs) but no other identification or information signs.	Install sign that describes restrictions and features of the sport field.	design and install new sign(s) coordinated with work identified for Otto Drive playground, and Latham Island sports court.	1	each	\$ 1	500 \$30,000
Lighting	no	Two street lights outside of the park. No lights on the sports field.	Consider that fields are used primarily when natural light is adequate in summer months.	none	0			\$0
Benches	no	No benches next to the sports field.	Provide benches that would allow users to watch the basketball court, and located on an accessible route.	install new benches on firm level ground surface (ccordinate with work identified for Latham Island sports court).	2	each	\$ 2	200 \$4,400





view of soccer field from playground



Entrance gate at Otto Drive

Site Budget Total \$39,000 Site: 1. Range Lake Trail

Audit Date: 13-Jul-17
Auditor: Aidan Kennedy

Trailheads/Access Points 4 (A, B, C, D on map on next page)

Total Trail Length: 2 km
Natural trail (rock, with some boardwalk 900 m

sections):

Durable surface (Gravel/Asphalt/ Pavers): 100 m

Element	Comments	Recommendations	Scope of Work	Quantity	Units	Unit cost	Extended Cost
Parking	Parking is available in Parker Park parking lot, but is not accessible. None of the spots are designated accessible. There is parking near the Shell station but none are marked accessible.	Consider this trail provides a fairly rugged trail experience and is not suited to users of mobility devices.	coordinate with work identified at Parker sports field.	0	each	\$ 1,40	0 \$0
Routes and trail surfaces	This trail follows fairly rugged natural terrain around the south shore of Range Lake.	No improvements to surface recommended (see recommendations for signs and benches below)	none	0	lm	\$ 10	0 \$0
Trailheads	There are two trailheads or locations where the trail can be accessed from a public parking area, or sidewalk. There are also two secondary trailheads. The distance between trailheads (or other access points) along the south side of the lake are less than 500m, allowing users to choose allowing users to select segments, or to choose to complete shorter segments of the trail,		none		LS	\$ 50	0 \$0
Signs	Signs include regulatory information, but no information about trail conditions or length.	Signs should provide information about trail conditions to allow users to decide whether to embark on the trail or not, or to identify sections they may want to avoid.	design and install new signs	4	each	\$ 1,50	0 \$6,000
Lighting	There is overhead street lighting at each end of the trail.	Consider this is not a commuter trail.	none	0			\$0
Benches	There are no benches along the trail.	Benches should be available where changes in elevation are encountered to provide rest areas. Benches should be mounted on level bases contiguous with trail surface.	Install new benches on firm level ground area	4	each	\$ 2,20	0 \$8,800

Site Budget Total

\$14,800

See map and photos on next page



Range Lake Trail and trailhead locations



Trailhead Access Point A



Trailhead Acces Point D

TRAILS DECEMBER 2017

Site: 2. Tin Can Hill Trail

Audit Date: 13-Jul-17
Auditor: Aidan Kennedy

Trailheads/Access points 5 (A, B, C, D, E on map on next page)

Total Trail Length: 5 km
Natural trail (rock, with some boardwalk 4.2 km

sections):

Durable surface (Gravel/Asphalt/ Pavers): 800 m

Element	Comments	Recommendations	Scope of Work	Quantity	Units	Unit cost	Extended Cost
Parking	A paved parking area is available at the base of the road leading to the water treatment plant and trails (this road is gated and not intended for routine public travel).	Provide a designated accessible parking stall in the parking area.	Add pavement markings, signs, and curb cuts/ramp.	1	each	\$ 1,40	\$1,400
Routes and trail surfaces	large portion of the trail follows a former roadway; other trail segments follow a more challenging rugged hiking experience	1 '	grading and surfacing	700	lm	\$ 10	\$70,000
Trailheads	There is one main locations where the trail can be accessed from a public street and parking area, or sidewalk. Two trailheads are located off of a roadway that is designated for 'authorized vehicles only' that is gated (although the gate is often left open).	no recommended changes (refer to recommendations for signs below)	none	0	LS	\$ 50	00 \$0
Signs	Signs include regulatory information, but no information about trail conditions or length.	Signs should be provided at all trailheads with information about trail conditions to allow users to decide whether to embark on the trail or not, or to identify sections they may want to avoid.	design and install new signs	4	each	\$ 1,50	\$6,000
Lighting	There is no lighting along the trail	Consider this is not a commuter trail.	none	0			\$0
Benches		Benches with backs and arm rests should be available every 200 m along trail segments with most accessible surfaces, and on segments with natural trail surfaces where changes in elevation are encountered to provide rest areas. Benches should be mounted on level bases contiguous with trail surface. Benches should be mounted on level bases contiguous with trail surface.	Install new benches on firm level ground area	4	each	\$ 2,20	\$8,800

Site Budget Total \$86,200

See map and photos on next page



Tin Can Hill Trail and trailhead locations



Gravel roadway (between Access Points A and B)



Typical natural trail surface

TRAILS DECEMBER 2017

Site: 3. Niven Lake Trail

Audit Date: 11-Jul-17
Auditor: Beth Cowan

Trailheads/Access points 6 (A, B, C, D, E, F on map on next page)

Total Trail Length: 2 km
Natural trail (rock, with some boardwalk 400 m

sections):

Durable surface (Gravel/Asphalt/

Pavers):

1.5 km

Element	Comments	Recommendations	Scope of Work	Quantity	Units	Unit cost	Extended Cost
Parking	On street parking is available, but there is no designated accessible parking space.	Designate an accessible parking stall close to the trailhead on Niven Drive, and deWeerdt Drive	Add pavement markings, signs, and curb cuts/ramp.	2	each	\$ 1,400	\$2,800
Routes and trail surfaces	The trail provides two general types of trail experience: a large portion of the trail along the south shore of Niven Lake is a multipurpose trail suited to recreational users or urban commuters with durable compact granular surface with one short sections with steep slopes; another significant trail segment around the west and north shore of Niven Lake provides a more challenging rugged hiking experience and surfaces are natural terrain rock, with occaisional boardwalks, and native soil sections that can have exposed roots or mud.	No improvements recommended.	none	0	lm	\$ 100	\$0
Trailheads	There are four trailheads or locations where the trail can be accessed from a public street, parking area, or sidewalk. The distance between trailheads (or other access points) is approximately 500m or less, allowing users to choose allowing users to select segments, or to choose to complete shorter segments of the trail,	no recommended changes (refer to recommendations for signs below)	none		LS	\$ 500	\$0
Signs	Signs along the trail include regulatory information, but no information about trail conditions or length.	Signs should be provided at all trailheads with information about trail conditions to allow users to decide whether to embark on the trail or not or to identify sections they may want to avoid.	design and install new signs	4	each	\$ 1,500	\$6,000
Lighting	Overhead lighting is available along trail segments typically used as commuter routes, but no lighting is installed along natural trail segments.	no modifications recommended	none	0			\$0
Benches	Benches are installed at five look out locations along the trail. Some benches have backs, but none have arm rests. Some benches are located on level ground areas contigous with trail surface, others not.	Benches with backs and arm rests should be available a minimum of every 200m along the south shore trails to allow for rest stops. Benches should also be provided at commencement of paved trail segments with slopes >5%. Benches should be mounted on level bases contiguous with trail surface.	Install new benches on firm level ground areas	4	each	\$ 2,200	\$8,800

Site Budget Total \$17,600


See map and photos on next page

TRAILS DECEMBER 2017





Signs at trail access point



Typical trail compact gravel surface

Niven Lake Trail and trailhead locations

Site: 4. Frame Lake Trail

Audit Date: 12-Jul-17 Auditor: Beth Cowan

Trailheads/access points
Total Trail Length: 14 (A to L on map on next page)

Natural trail (rock, with some boardwalk 3.2 km

sections): 1.8 km

Durable surface (gravel/Asphalt/ Pavers):

Note: this does not include Bristol monument area trails

Element	Comments	Recommendations	Scope of Work	Quantity	Units	Unit cost	Extended Cost
Parking	Designated accessible parking is available at trailheads close to City Hall and the Legislative Assembly Building. On street parking is available at two other trailheads, and there is a gravel parking lot at the trailhead on Old Airport Road.		Add pavement markings, signs, and curb cuts/ramp.	1	each	\$ 1,400	\$1,400
Routes and trail surfaces	The trail provides two general types of trail experience: a large portion of the trail along the south shore of Frame Lake is a multi-purpose trail suited to recreational users or urban commuters with durable paved or other type of compact surface with occaisional boardwalk sections and short sections with steep slopes; another significant trail segment around the west and north shore of Frame Lake provides a more challenging rugged hiking experience and surfaces are natural terrain rock, with occaisional boardwalks, stairs and native soil sections that can have exposed roots or mud.	the Bristol monument area) to extend the length of trails available to those	Most barriers along the south shore of the lake noted during audit can be managed through routine maintenance. Grading and surfacing	500	lm	\$ 100	\$50,000
Trailheads	There are 14 trailheads or locations where the trail can be accessed from a public street, parking area, or sidewalk. The distance between trailheads (or other access points) along the south side of the lake is approximately 500 m or less, allowing users to choose allowing users to select segments, or to choose to complete shorter segments of the trail, Some links to the trail (from parking lots or streets) are steep and do not have durable surfacing.		install ramp, and coordinate with work identified at McNiven playground and sports court.	1	LS	\$ 2,500	\$2,500
Signs	Trailhead signs are available along the trail that display the route and provide some safety information, and indicate landmark locations.	Signs at all trailheads should include information about trail conditions to allow users to decide whether to embark on the trail or not, or to identify sections they may want to avoid.	modifications to newly installed signs, or new sign panels with improved information	5	each	\$ 1,500	\$7,500
Lighting	Overhead lighting is provided along the paved sections of trail. No lighting is provided on the natural trail segments.	no modifications recommended	none				\$0
Benches	Benches without backs or arm-rests are provided along all segments of the the trail, however most are not mounted on level surfaces, connected to trail surfaces.	Benches with backs and arm rests should be available a minimum of every 200m along the south shore paved trails to allow for rest stops. Benches should also be provided at commencement of paved trail segments with slopes >5%. Benches should be mounted on level bases contiguous with trail surface.	Install new benches on firm level ground area	12	each	\$ 2,200	\$26,400


Site Budget Total \$87,800

See map and photos on next page



Frame Lake Trail and trailhead locations







Asphalt paving around City Hall







Typical natural rock and boardwalk

APPENDIX B: Budget Estimates

PLAYGROUND BUDGET ESTIMATES

					Ground					
				,	Surface					
Site #	Site Name	Parking	Routes	Points	(play space)	Play Structures	Signs	Lighting	Benches	Totals
1	Sombe K'e	\$1,400	\$1,000	\$1,000	\$6,000	\$60,000	\$3,000	\$0	\$2,200	\$74,600
2	Josephine Walcer	\$1,400	\$10,000	\$1,500	\$6,000	\$30,000	\$1,500	\$0	\$2,200	\$52,600
3	Otto	\$1,400	\$2,000	\$1,500	\$12,000	\$30,000	\$1,500	\$0	\$4,400	\$52,800
4	School Draw	\$1,400	\$2,000	\$0	\$12,000	\$30,000	\$1,500	\$0	\$2,200	\$49,100
5	Doornbos	\$1,400	\$1,000	\$1,000	\$12,000	\$30,000	\$1,500	\$0	\$2,200	\$49,100
6	Moyle	\$1,400	\$8,000	\$500	\$9,000	\$30,000	\$1,500	\$0	\$2,200	\$52,600
7	Stirling	\$1,400	\$6,000	\$1,000	\$12,000	\$30,000	\$1,500	\$0	\$0	\$51,900
8	Borealis	\$1,400	\$5,000	\$1,500	\$12,000	\$30,000	\$1,500	\$0	\$4,400	\$55,800
9	Parker	\$1,400	\$10,000	\$2,000	\$18,000	\$60,000	\$3,000	\$0	\$4,400	\$98,800
10	Magrum	\$1,400	\$1,000	\$1,200	\$6,000	\$30,000	\$1,500	\$0	\$2,200	\$43,300
11	Demelt	\$1,400	\$8,500	\$500	\$3,000	\$30,000	\$1,500	\$0	\$0	\$44,900
12	Forrest Drive	\$1,400	\$6,000	\$1,200	\$12,000	\$60,000	\$1,500	\$0	\$4,400	\$86,500
13	Lamoureux	\$1,400	\$6,000	\$1,000	\$12,000	\$30,000	\$1,500	\$0	\$2,200	\$54,100
14	McNiven	\$1,400	\$15,000	\$1,200	\$18,000	\$90,000	\$1,500	\$0	\$4,400	\$131,500
15	Olexin	\$0	\$3,000	\$500	\$6,000	\$30,000	\$1,500	\$0	\$2,200	\$43,200
16	Con Mine	\$1,400	\$8,000	\$0	\$10,500	\$30,000	\$1,500	\$0	\$2,200	\$53,600
17	Grace Lake North	\$1,400	\$2,000	\$500	\$10,500	\$30,000	\$1,500	\$0	\$2,200	\$48,100
	Subtotals	\$22,400	\$94,500	\$16,100	\$177,000	\$660,000	\$28,500	\$0	\$44,000	\$1,042,500

BUDGET ESTIMATES DECEMBER 2017

SPORTS COURT BUDGET ESTIMATES

				Entry/ Exit	Ground					
Site#	Site Name	Parking		•		Equipment	Signs	Lighting	Benches	Totals
1	McNiven Tennis	\$1,400	\$7,000	\$0	\$0	\$20,000	\$1,500	\$0	\$4,400	\$34,300
2	Somba K'e Tennis	\$1,400	\$9,000	\$10,000	\$0	\$30,000	\$1,500	\$0	\$8,800	\$60,700
3	Reservoir Tennis	\$0	\$0	\$0	\$0	\$0	\$1,500	\$0	\$4,400	\$5,900
4	School Draw Basketball	\$1,400	\$500	\$0	\$0	\$10,000	\$1,500	\$0	\$4,400	\$17,800
5	Forrest Drive Basketball	\$1,400	\$2,000	\$1,000	\$0	\$10,000	\$1,500	\$0	\$4,400	\$20,300
6	Latham Island Sports	\$1,400	\$2,000	\$1,000	\$0	\$10,000	\$1,500	\$0	\$4,400	\$20,300
7	Fritz Theil Volleyball	\$2,500	\$3,000	\$0	\$12,000	\$0	\$1,500	\$0	\$2,200	\$21,200
8	Somba K'e Voleyball	\$2,500	\$2,000	\$0	\$12,000	\$0	\$1,500	\$0	\$4,400	\$22,400
9	Jeske Crescent Basketball	\$1,400	\$1,000	\$500	\$0	\$5,000	\$0	\$0	\$2,200	\$10,100
	Subtotals	\$13,400	\$26,500	\$12,500	\$24,000	\$85,000	\$12,000	\$0	\$39,600	\$213,000

BUDGET ESTIMATES DECEMBER 2017

SPORTS FIELDS BUDGET ESTIMATES

Cit - #	Cita Nama	Darking		Entry/Exit		Amenities /	Ciano	I imbatinan	Danahas	Tatala
Site #	Site Name	Parking	Routes	Points	Field Surface	Equipment	Signs	Lighting	Benches	Totals
1	Ecole St. Joseph	\$1,400	\$3,000	\$1,200	\$0	\$0	\$1,500	\$0	\$8,800	\$15,900
2	Sir John Franklin	\$1,400	\$3,000	\$2,400	\$0	\$0	\$1,500	\$0	\$8,800	\$17,100
1 3	Parker Baseball Diamonds	\$1,400	\$9,000	\$0	\$0	\$0	\$1,500	\$0	\$8,800	\$20,700
4	Fritz Theil Park	\$1,400	\$24,000	\$1,200	\$0	\$30,000	\$3,000	\$0	\$8,800	\$68,400
5	Tommy Forrest Baseball Diamond	\$2,800	\$12,000	\$2,400	\$0	\$500	\$3,000	\$0	\$13,200	\$33,900
6	Latham Island Sports Field	\$1,400	\$2,000	\$1,200	\$0	\$0	\$30,000	\$0	\$4,400	\$39,000
·	Subtotals	\$9,800	\$53,000	\$8,400	\$0	\$30,500	\$40,500	\$0	\$52,800	\$195,000

TRAIL BUDGET ESTIMATES

Site#	Site Name		Routes and trail surfaces	Trailheads		Signs	Lighting	Benches	Totals
1	Range Lake	\$0	\$0	\$0		\$6,000	\$0	\$8,800	\$14,800
2	Tin Can Hill	\$1,400	\$70,000	\$0		\$6,000	\$0	\$8,800	\$86,200
3	Niven Lake	\$2,800	\$0	\$0		\$6,000	\$0	\$8,800	\$17,600
4	Frame Lake	\$1,400	\$50,000	\$2,500		\$7,500	\$0	\$26,400	\$87,800
	Subtotals	\$5,600	\$120,000	\$2,500		\$25,500	\$0	\$52,800	\$206,400

BUDGET ESTIMATES DECEMBER 2017